# VERANDAH EAST Community Development District

# August 10, 2022 BOARD OF SUPERVISORS PUBLIC HEARINGS AND REGULAR MEETING AGENDA

# Verandah East Community Development District OFFICE OF THE DISTRICT MANAGER 2300 Glades Road, Suite 410W•Boca Raton, Florida 33431 Phone: (561) 571-0010•Fax: (561) 571-0013•Toll-free: (877) 276-0889

August 3, 2022

Board of Supervisors Verandah East Community Development District ATTENDEES:

Please identify yourself each time you speak to facilitate accurate transcription of meeting minutes.

Dear Board Members:

The Board of Supervisors of the Verandah East Community Development District will hold Multiple Public Hearings and a Regular Meeting on August 10, 2022 at 1:00 p.m., at 11390 Palm Beach Blvd., First Floor, Fort Myers, Florida 33905. The agenda is as follows:

- 1. Call to Order/Roll Call
- 2. Public Comments (3 minutes per person)
- 3. Presentation of Audited Financial Report for the Fiscal Year Ended September 30, 2021, Prepared by Grau & Associates
- 4. Consideration of Resolution 2022-06, Hereby Accepting the Audited Financial Report for the Fiscal Year Ended September 30, 2021
- 5. Public Hearing on Adoption of Fiscal Year 2022/2023 Budget
  - A. Proof/Affidavit of Publication
  - B. Consideration of Resolution 2022-07, Relating to the Annual Appropriations and Adopting the Budgets for the Fiscal Year Beginning October 1, 2022, and Ending September 30, 2023; Authorizing Budget Amendments; and Providing an Effective Date
- 6. Public Hearing to Hear Comments and Objections on the Imposition of Maintenance and Operation Assessments to Fund the Budget for Fiscal Year 2022/2023, Pursuant to Florida Law
  - A. Proof/Affidavit of Publication
  - B. Mailed Notice(s) to Property Owners
  - C. Consideration of Resolution 2022-08, Making a Determination of Benefit and Imposing Special Assessments for Fiscal Year 2022/2023; Providing for the Collection and Enforcement of Special Assessments, Including but Not Limited to Penalties and Interest Thereon; Certifying an Assessment Roll; Providing for

Board of Supervisors Verandah East Community Development District August 10, 2022, Public Hearings and Regular Meeting Agenda Page 2

Amendments to the Assessment Roll; Providing a Severability Clause; and Providing an Effective Date

- 7. Consideration of Award of Contract Lake and Wetland
- 8. Consideration of SOLitude Lake Management Services Contract for Vegetation Trim Back from Fence/Wall Areas Adjacent to Conservations
- 9. Discussion/Consideration: CDD Fixed Structure Report
- 10. Consideration of Quit Claim Bill of Sale (Perimeter Wall and Landscaping)
- 11. Acceptance of Unaudited Financial Statements as of June 30, 2022
- 12. Approval of Minutes
  - A. May 11, 2022 Regular Meeting
  - B. June 1, 2022 Special Meeting
  - C. July 14, 2022 Workshop

# 13. Staff Reports

- A. District Counsel: Kutak Rock LLP
- B. District Engineer: Johnson Engineering, Inc.
- C. District Manager: Wrathell, Hunt and Associates, LLC
  - NEXT MEETING DATE: October 12, 2022 at 1:00 P.M.
    - QUORUM CHECK

Richard Denis Shields, Jr.	IN PERSON	No
Michael Lapinski	IN PERSON	No
Jacqueline Voiles	IN PERSON	No
Christine Jaross	IN PERSON	No
David Moore	IN PERSON	No

- 14. Supervisors' Requests
- 15. Adjournment

Board of Supervisors Verandah East Community Development District August 10, 2022, Public Hearings and Regular Meeting Agenda Page 3

Should you have any questions, please do not hesitate to contact me directly at (239) 989-2939.

Sincerely,

les Adams

Cleo Adams District Manager

FOR BOARD MEMBERS AND STAFF TO ATTEND BY TELEPHONE: CALL-IN NUMBER: 1-888-354-0094 PARTICIPANT CODF: 709 724 7992 **PARTICIPANT CODE: 709 724 7992** :.....

# VERANDAH EAST COMMUNITY DEVELOPMENT DISTRICT



VERANDAH EAST COMMUNITY DEVELOPMENT DISTRICT LEE COUNTY, FLORIDA FINANCIAL REPORT FOR THE FISCAL YEAR ENDED SEPTEMBER 30, 2021

# VERANDAH EAST COMMUNITY DEVELOPMENT DISTRICT LEE COUNTY, FLORIDA

# TABLE OF CONTENTS

	Page
INDEPENDENT AUDITOR'S REPORT	1-2
MANAGEMENT'S DISCUSSION AND ANALYSIS	3-6
BASIC FINANCIAL STATEMENTS	
Government-Wide Financial Statements:	
Statement of Net Position	7
Statement of Activities	8
Fund Financial Statements:	
Balance Sheet – Governmental Funds	9
Reconciliation of the Balance Sheet – Governmental Funds	
to the Statement of Net Position	10
Statement of Revenues, Expenditures and Changes in Fund Balances –	
Governmental Funds	11
Reconciliation of the Statement of Revenues, Expenditures and Changes in	
Fund Balances of Governmental Funds to the Statement of Activities	12
Notes to the Financial Statements	13-20
REQUIRED SUPPLEMENTARY INFORMATION	
Schedule of Revenues, Expenditures and Changes in Fund Balances	
Budget and Actual – General Fund	21
Notes to Required Supplementary Information	22
OTHER INFORMATION	
Data Elements required by FL Statute 218.39 (3) (c)	23
INDEPENDENT AUDITOR'S REPORT ON INTERNAL CONTROL OVER FINANCIAL	
REPORTING AND COMPLIANCE AND OTHER MATTERS BASED ON AN AUDIT	
OF FINANCIAL STATEMENTS PERFORMED IN ACCORDANCE WITH	
GOVERNMENT AUDITING STANDARDS	24-25
INDEPENDENT AUDITOR'S REPORT ON COMPLIANCE WITH THE REQUIREMENTS	
OF SECTION 218.415, FLORIDA STATUTES, REQUIRED BY RULE 10.556(10)	
OF THE AUDITOR GENERAL OF THE STATE OF FLORIDA	26
MANAGEMENT LETTER REQUIRED BY CHAPTER 10.550 OF THE RULES	
OF THE AUDITOR GENERAL OF THE STATE OF FLORIDA	27-28



951 Yamato Road • Suite 280 Boca Raton, Florida 33431 (561) 994-9299 • (800) 299-4728 Fax (561) 994-5823 www.graucpa.com

# INDEPENDENT AUDITOR'S REPORT

To the Board of Supervisors Verandah East Community Development District Lee County, Florida

# **Report on the Financial Statements**

We have audited the accompanying financial statements of the governmental activities and each major fund of Verandah East Community Development District, Lee County, Florida (the "District") as of and for the fiscal year ended September 30, 2021, and the related notes to the financial statements, which collectively comprise the District's basic financial statements as listed in the table of contents.

# Management's Responsibility for the Financial Statements

Management is responsible for the preparation and fair presentation of these financial statements in accordance with accounting principles generally accepted in the United States of America; this includes the design, implementation, and maintenance of internal control relevant to the preparation and fair presentation of financial statements that are free from material misstatement, whether due to fraud or error.

# Auditor's Responsibility

Our responsibility is to express opinions on these financial statements based on our audit. We conducted our audit in accordance with auditing standards generally accepted in the United States of America and the standards applicable to financial audits contained in *Government Auditing Standards*, issued by the Comptroller General of the United States. Those standards require that we plan and perform the audit to obtain reasonable assurance about whether the financial statements are free from material misstatement.

An audit involves performing procedures to obtain audit evidence about the amounts and disclosures in the financial statements. The procedures selected depend on the auditor's judgment, including the assessment of the risks of material misstatement of the financial statements, whether due to fraud or error. In making those risk assessments, the auditor considers internal control relevant to the entity's preparation and fair presentation of the financial statements in order to design audit procedures that are appropriate in the circumstances, but not for the purpose of expressing an opinion on the effectiveness of the entity's internal control. Accordingly, we express no such opinion. An audit also includes evaluating the appropriateness of accounting policies used and the reasonableness of significant accounting estimates made by management, as well as evaluating the overall presentation of the financial statements.

We believe that the audit evidence we have obtained is sufficient and appropriate to provide a basis for our audit opinions.

# Opinions

In our opinion, the financial statements referred to above present fairly, in all material respects, the respective financial position of the governmental activities and each major fund of the District as of September 30, 2021, and the respective changes in financial position, for the fiscal year then ended in conformity with accounting principles generally accepted in the United States of America.

#### **Other Matters**

#### Required Supplementary Information

Accounting principles generally accepted in the United States of America require that the management's discussion and analysis and budgetary comparison information be presented to supplement the basic financial statements. Such information, although not a part of the basic financial statements, is required by the Governmental Accounting Standards Board, who considers it to be an essential part of financial reporting for placing the basic financial statements in an appropriate operational, economic, or historical context. We have applied certain limited procedures to the required supplementary information in accordance with auditing standards generally accepted in the United States of America, which consisted of inquiries of management about the methods of preparing the information and comparing the information for consistency with management's responses to our inquiries, the basic financial statements, and other knowledge we obtained during our audit of the basic financial statements. We do not express an opinion or provide any assurance on the information because the limited procedures do not provide us with sufficient evidence to express an opinion or provide any assurance.

#### Other Information

Our audit was conducted for the purpose of forming opinions on the financial statements that collectively comprise the District's basic financial statements. The information for compliance with FL Statute 218.39 (3) (c) is not a required part of the basic financial statements. The information for compliance with FL Statute 218.39 (3) (c) has not been subjected to the auditing procedures applied in the audit of the basic financial statements, and accordingly, we do not express an opinion or provide any assurance on it.

# Other Reporting Required by Government Auditing Standards

In accordance with *Government Auditing Standards*, we have also issued our report dated June 28, 2022, on our consideration of the District's internal control over financial reporting and on our tests of its compliance with certain provisions of laws, regulations, contracts, and grant agreements and other matters. The purpose of that report is solely to describe the scope of our testing of internal control over financial reporting and compliance and the results of that testing, and not to provide an opinion on the effectiveness of the District's internal control over financial reporting or on compliance. That report is an integral part of an audit performed in accordance with *Government Auditing Standards* in considering the District's internal control over financial reporting and reporting and compliance.

B you & Associates

June 28, 2022

# MANAGEMENT'S DISCUSSION AND ANALYSIS

Our discussion and analysis of Verandah East Community Development District, Lee County, Florida ("District") provides a narrative overview of the District's financial activities for the fiscal year ended September 30, 2021. Please read it in conjunction with the District's Independent Auditor's Report, basic financial statements, accompanying notes and supplementary information to the basic financial statements.

#### FINANCIAL HIGHLIGHTS

- The assets plus deferred outflows of resources of the District exceeded its liabilities at the close of the most recent fiscal year resulting in a net position balance of \$3,988,072.
- The change in the District's total net position in comparison with the prior year was \$462,807 an increase. The key components of the District's net position and change in net position are reflected in the table in the government-wide financial analysis section.
- At September 30, 2021, the District's governmental funds reported combined ending fund balances of \$918,255, a decrease of (\$18,191) in comparison with the prior fiscal year. A portion of fund balance is non-spendable for prepaid expenses, restricted for debt service and capital projects, and the remainder is unassigned fund balance which is available for spending at the District's discretion.

# **OVERVIEW OF FINANCIAL STATEMENTS**

This discussion and analysis are intended to serve as the introduction to the District's basic financial statements. The District's basic financial statements are comprised of three components: 1) government-wide financial statements, 2) fund financial statements, and 3) notes to the financial statements. This report also contains other supplementary information in addition to the basic financial statements themselves.

#### **Government-Wide Financial Statements**

The government-wide financial statements are designed to provide readers with a broad overview of the District's finances, in a manner similar to a private-sector business.

The statement of net position presents information on all the District's assets, deferred outflows of resources, liabilities, and deferred inflows of resources with the residual amount being reported as net position. Over time, increases or decreases in net position may serve as a useful indicator of whether the financial position of the District is improving or deteriorating.

The statement of activities presents information showing how the government's net position changed during the most recent fiscal year. All changes in net position are reported as soon as the underlying event giving rise to the change occurs, regardless of the timing of related cash flows. Thus, revenues and expenses are reported in this statement for some items that will only result in cash flows in future fiscal periods.

The government-wide financial statements include all governmental activities that are principally supported by assessments. The District does not have any business-type activities. The governmental activities of the District include the general government (management) and maintenance functions.

#### Fund Financial Statements

A fund is a grouping of related accounts that is used to maintain control over resources that have been segregated for specific activities or objectives. The District, like other state and local governments, uses fund accounting to ensure and demonstrate compliance with finance-related legal requirements. The District has one fund category: governmental funds.

# OVERVIEW OF FINANCIAL STATEMENTS (Continued)

#### Governmental Funds

Governmental funds are used to account for essentially the same functions reported as governmental activities in the government-wide financial statements. However, unlike the government-wide financial statements, governmental fund financial statements focus on near-term inflows and outflows of spendable resources, as well as on balances of spendable resources available at the end of the fiscal year. Such information may be useful in evaluating a District's near-term financing requirements.

Because the focus of governmental funds is narrower than that of the government-wide financial statements, it is useful to compare the information presented for governmental funds with similar information presented for governmental activities in the government-wide financial statements. By doing so, readers may better understand the long-term impact of the District's near-term financing decisions. Both the governmental fund balance sheet and the governmental fund statement of revenues, expenditures, and changes in fund balances provide a reconciliation to facilitate this comparison between governmental funds and governmental activities.

The District maintains three individual governmental funds. Information is presented separately in the governmental fund balance sheet and the governmental fund statement of revenues, expenditures, and changes in fund balances for the general fund, debt service fund and capital projects fund, all of which are considered major funds.

The District adopts an annual appropriated budget for its general fund. A budgetary comparison schedule has been provided for the general fund to demonstrate compliance with the budget.

#### Notes to the Financial Statements

The notes provide additional information that is essential to a full understanding of the data provided in the government-wide and fund financial statements.

#### **GOVERNMENT-WIDE FINANCIAL ANALYSIS**

As noted earlier, net position may serve over time as a useful indicator of an entity's financial position. In the case of the District, assets plus deferred outflows of resources exceeded liabilities at the close of the most recent fiscal year.

Key components of the District's net position are reflected in the following table:

#### NET POSITION SEPTEMBER 30,

Current and other assets       \$ 935,441       \$ 1,064,629         Capital assets, net of depreciation       20,257,461       20,540,382         Total assets       21,192,902       21,605,011         Deferred amount on refunding       97,114       102,509         Current liabilities       302,538       424,222         Long-term liabilities       16,999,406       17,758,033         Total liabilities       17,301,944       18,182,255         Net position       \$       3,355,172       2,884,860         Restricted       593,856       603,500         Unrestricted       39,044       36,905         Total net position       \$       3,988,072       \$ 3,525,265		2021	2020
Total assets         21,192,902         21,605,011           Deferred amount on refunding         97,114         102,509           Current liabilities         302,538         424,222           Long-term liabilities         16,999,406         17,758,033           Total liabilities         17,301,944         18,182,255           Net position         3,355,172         2,884,860           Restricted         593,856         603,500           Unrestricted         39,044         36,905	Current and other assets	\$ 935,441	\$ 1,064,629
Deferred amount on refunding         97,114         102,509           Current liabilities         302,538         424,222           Long-term liabilities         16,999,406         17,758,033           Total liabilities         17,301,944         18,182,255           Net position         3,355,172         2,884,860           Restricted         593,856         603,500           Unrestricted         39,044         36,905	Capital assets, net of depreciation	20,257,461	20,540,382
Current liabilities         302,538         424,222           Long-term liabilities         16,999,406         17,758,033           Total liabilities         17,301,944         18,182,255           Net position         3,355,172         2,884,860           Restricted         593,856         603,500           Unrestricted         39,044         36,905	Total assets	21,192,902	21,605,011
Long-term liabilities         16,999,406         17,758,033           Total liabilities         17,301,944         18,182,255           Net position         3,355,172         2,884,860           Restricted         593,856         603,500           Unrestricted         39,044         36,905	Deferred amount on refunding	97,114	102,509
Total liabilities         17,301,944         18,182,255           Net position	Current liabilities	302,538	424,222
Net position         3,355,172         2,884,860           Restricted         593,856         603,500           Unrestricted         39,044         36,905	Long-term liabilities	16,999,406	17,758,033
Net investment in capital assets         3,355,172         2,884,860           Restricted         593,856         603,500           Unrestricted         39,044         36,905	Total liabilities	17,301,944	18,182,255
Restricted         593,856         603,500           Unrestricted         39,044         36,905	Net position		
Unrestricted 39,044 36,905	Net investment in capital assets	3,355,172	2,884,860
	Restricted	593,856	603,500
Total net position \$ 3,988,072 \$ 3,525,265	Unrestricted	39,044	36,905
· · · · · · · · · · · · · · · · · · ·	Total net position	\$ 3,988,072	\$ 3,525,265

# GOVERNMENT-WIDE FINANCIAL ANALYSIS (Continued)

The District's net position reflects its investment in capital assets (e.g. land, land improvements, and infrastructure); less any related debt used to acquire those assets that is still outstanding. These assets are used to provide services to residents; consequently, these assets are not available for future spending. Although the District's investment in capital assets is reported net of related debt, it should be noted that the resources needed to repay this debt must be provided from other sources, since the capital assets themselves cannot be used to liquidate these liabilities.

The restricted portion of the District's net position represents resources that are subject to external restrictions on how they may be used. The remaining balance of unrestricted net position may be used to meet the District's other obligations.

The District's net position increased during the most recent fiscal year. The majority of the increase represents the extent to which ongoing program revenues exceeded the cost of operations and depreciation expense.

Key elements of the change in net position are reflected in the following table:

TOR THE I BOAL TEAR END SEPTEMBER 30,							
		2021		2020			
Revenues:							
Program revenues							
Charges for services	\$	1,620,954	\$	1,675,730			
Operating grants and contributions		67		7,229			
Capital grants and contributions		1		7,673			
General revenues							
Unrestricted investment earnings		22		66			
Total revenues		1,621,044		1,690,698			
Expenses:							
General government		116,604		114,446			
Maintenance and operations		335,058		334,123			
Interest		706,575		731,933			
Total expenses		1,158,237		1,180,502			
Change in net position		462,807		510,196			
Net position - beginning		3,525,265		3,015,069			
Net position - ending	\$	3,988,072	\$	3,525,265			

#### CHANGES IN NET POSITION FOR THE FISCAL YEAR END SEPTEMBER 30,

As noted above and in the statement of activities, the cost of all governmental activities during the fiscal year ended September 30, 2021, was \$1,158,237. The majority of the costs of the District's activities were paid by program revenues mostly composed of assessments. In total, expenses decreased this year due to a decrease in interest expenses.

#### **GENERAL BUDGETING HIGHLIGHTS**

An operating budget was adopted and maintained by the governing board for the District pursuant to the requirements of Florida Statutes. The budget is adopted using the same basis of accounting that is used in preparation of the fund financial statements. The legal level of budgetary control, the level at which expenditures may not exceed budget, is in the aggregate. Any budget amendments that increase the aggregate budgeted appropriations must be approved by the Board of Supervisors. The general fund budget for the fiscal year ended September 30, 2021 was amended to increase revenues by \$1,261 and increase appropriations by \$7,794. Actual general fund expenditures did not exceed appropriations for the fiscal year ended September 30, 2021.

# CAPITAL ASSETS AND DEBT ADMINISTRATION

# Capital Assets

At September 30, 2021, the District had \$23,982,887 invested in capital assets for its governmental activities. In the government-wide financial statements depreciation of \$3,725,426 has been taken, which resulted in a net book value of \$20,257,461. More detailed information about the District's capital assets is presented in the notes of the financial statements.

# Capital Debt

At September 30, 2021, the District had \$17,020,000 Bonds outstanding for its governmental activities. More detailed information about the District's capital debt is presented in the notes of the financial statements.

#### ECONOMIC FACTORS AND NEXT YEAR'S BUDGETS AND OTHER EVENTS

The District does not anticipate any major projects or significant changes to its infrastructure maintenance program for the subsequent fiscal year. In addition, it is anticipated that the general operations of the District will remain fairly constant.

# CONTACTING THE DISTRICT'S FINANCIAL MANAGEMENT

This financial report is designed to provide our citizens, land owners, customers, investors and creditors with a general overview of the District's finances and to demonstrate the District's accountability for the financial resources it manages and the stewardship of the facilities it maintains. If you have questions about this report or need additional financial information, contact the Verandah East Community Development District's Finance Department at 2300 Glades Road, Suite 410W, Boca Raton, Florida, 33431.

# VERANDAH EAST COMMUNITY DEVELOPMENT DISTRICT LEE COUNTY, FLORIDA STATEMENT OF NET POSITION SEPTEMBER 30, 2021

ASSETS	Governmental Activities		
Cash	\$	37,303	
Assessments receivable	Ψ	483	
Due from other government		12,614	
Prepaids		5,941	
Restricted assets:		0,011	
Investments		879,100	
Capital assets:		,	
Nondepreciable		15,527,847	
Depreciable, net		4,729,614	
Total net position		21,192,902	
DEFERRED OUTFLOWS OF RESOURCES			
Deferred amount on refunding		97,114	
LIABILITIES			
Accounts payable		8,809	
Accrued interest payable		285,352	
Due to other government		8,377	
Non-current liabilities:			
Due within one year		785,000	
Due in more than one year		16,214,406	
Total liabilities		17,301,944	
NET POSITION			
Net investment in capital assets		3,355,172	
Restricted for debt service		593,856	
Unrestricted		39,044	
Total net position	\$	3,988,072	

#### VERANDAH EAST COMMUNITY DEVELOPMENT DISTRICT LEE COUNTY, FLORIDA STATEMENT OF ACTIVITIES FOR THE FISCAL YEAR ENDED SEPTEMBER 30, 2021

				Program	Revenu	les			Rev Ch	(Expense) venue and nanges in t Position
				Charges	Ope	erating	Ca	pital		
				for	Gra	nts and	Gran	ts and	Gov	ernmental
Functions/Programs	E	xpenses		Services	Contr	ibutions	Contri	butions	А	ctivities
Primary government:										
Governmental activities:										
General government	\$	116,604	\$	116,604	\$	-	\$	-	\$	-
Maintenance and operations		335,058		54,254		-		1		(280,803)
Interest on long-term debt		706,575		1,450,096		67		-		743,588
Total governmental activities		1,158,237		1,620,954		67		1		462,785
General revenues:										
Unrestricted investment earnings									22	
		Total gen	eral	revenues						22

Change in net position

Net position - beginning Net position - ending

See notes to the financial statements

462,807

\$ 3,988,072

#### VERANDAH EAST COMMUNITY DEVELOPMENT DISTRICT LEE COUNTY, FLORIDA BALANCE SHEET GOVERNMENTAL FUNDS SEPTEMBER 30, 2021

		Μ	ajor Funds				Total
			Debt		Capital		overnmental
	 General		Service		Projects		Funds
ASSETS							
Cash	\$ 37,303	\$	-	\$	-	\$	37,303
Investments	-		879,097		3		879,100
Assessments receivable	372		111		-		483
Due from other government	12,614		-		-		12,614
Prepaids	 5,941		-		-		5,941
Total assets	\$ 56,230	\$	879,208	\$	3	\$	935,441
LIABILITIES							
Liabilities:							
Accounts payable	\$ 8,809	\$	-	\$	-	\$	8,809
Due to other governments	 8,377		-		-		8,377
Total liabilities	 17,186		-		-		17,186
FUND BALANCES:							
Nonspendable:							
Prepaids	5,941		-		-		5,941
Restricted for:	-,						-,
Debt service	-		879,208		-		879,208
Capital projects	-		_		3		3
Unassigned	33,103		-		-		33,103
Total fund balances	39,044		879,208		3		918,255
	 ,		,				,
Total liabilities and fund balances	\$ 56,230	\$	879,208	\$	3	\$	935,441

#### VERANDAH EAST COMMUNITY DEVELOPMENT DISTRICT LEE COUNTY, FLORIDA RECONCILIATION OF THE BALANCE SHEET - GOVERNMENTAL FUNDS TO THE STATEMENT OF NET POSITION SEPTEMBER 30, 2021

Amounts reported for governmental activities in the statement of net position are different because:       Capital assets used in governmental activities are not financial resources and, therefore, are not reported as assets in the governmental funds. The statement of net position includes those capital assets, net of any accumulated depreciation, in the net position of the government as a whole.       23,982,887         Cost of capital assets       23,982,887         Accumulated depreciation       (3,725,426)       20,257,461         Deferred amounnts on refunding are not reported as assets in the governmental funds. The statement of net position includes these costs, net of amortization.       97,114         Liabilities not due and payable from current available resources are not reported as liabilities in the governmental funds. All liabilities, both current and long-term, are reported in the government-wide financial statements.       (285,352)         Monds payable       (285,352)         Bonds payable       (17,284,758)         Net position of governmental activities       \$ 3,988,072	Total fund balances - governmental funds		\$ 918,255
financial resources and, therefore, are not reported as assets in the governmental funds. The statement of net position includes those capital assets, net of any accumulated depreciation, in the net position of the government as a whole. Cost of capital assets Accumulated depreciation23,982,887 (3,725,426)Deferred amounnts on refunding are not reported as assets in the governmental funds. The statement of net position includes these costs, net of amortization.23,982,887 (3,725,426)Liabilities not due and payable from current available resources are not reported as liabilities in the governmental fund statements. All liabilities, both current and long-term, are reported in the government-wide financial statements. Accrued interest payable(285,352) (16,999,406)Bonds payable(17,284,758)			
Accumulated depreciation(3,725,426)20,257,461Deferred amounnts on refunding are not reported as assets in the governmental funds. The statement of net position includes these costs, net of amortization.97,114Liabilities not due and payable from current available resources are not reported as liabilities in the governmental fund statements. All liabilities, both current and long-term, are reported in the government-wide financial statements. Accrued interest payable(285,352) (16,999,406)Bonds payable(17,284,758)	financial resources and, therefore, are not reported as assets in the governmental funds. The statement of net position includes those capital assets, net of any accumulated depreciation, in the net position of the		
Deferred amounnts on refunding are not reported as assets in the governmental funds. The statement of net position includes these costs, net of amortization. 97,114 Liabilities not due and payable from current available resources are not reported as liabilities in the governmental fund statements. All liabilities, both current and long-term, are reported in the government-wide financial statements. Accrued interest payable (285,352) Bonds payable (17,284,758)	•	, ,	20.257.461
resources are not reported as liabilities in the governmental fund statements. All liabilities, both current and long-term, are reported in the government-wide financial statements. Accrued interest payable (285,352) Bonds payable (16,999,406) (17,284,758)	Deferred amounnts on refunding are not reported as assets in the governmental funds. The statement of net position		-
Bonds payable (16,999,406) (17,284,758)	resources are not reported as liabilities in the governmental fund statements. All liabilities, both current and long-term,		
		(285,352)	
Net position of governmental activities \$3,988,072	Bonds payable	(16,999,406)	(17,284,758)
	Net position of governmental activities		\$ 3,988,072

#### VERANDAH EAST COMMUNITY DEVELOPMENT DISTRICT LEE COUNTY, FLORIDA STATEMENT OF REVENUES, EXPENDITURES, AND CHANGES IN FUND BALANCES GOVERNMENTAL FUNDS FOR THE FISCAL YEAR ENDED SEPTEMBER 30, 2021

	Major Funds						Total	
				Debt		Capital		vernmental
	(	General		Service	Ρ	rojects		Funds
REVENUES								
Assessments	\$	170,858	\$	1,450,096	\$	-	\$	1,620,954
Interest Income		22		67		1		90
Total revenues		170,880		1,450,163		1		1,621,044
EXPENDITURES Current:								
General government		116,604		-		-		116,604
Maintenance and operations		52,137		-		-		52,137
Debt service:								
Principal		-		760,000		-		760,000
Interest		-		710,494		-		710,494
Total expenditures		168,741		1,470,494		-		1,639,235
Excess (deficiency) of revenues over (under) expenditures		2,139		(20,331)		1		(18,191)
Fund balances - beginning		36,905		899,539		2		936,446
Fund balances - ending	\$	39,044	\$	879,208	\$	3	\$	918,255

#### VERANDAH EAST COMMUNITY DEVELOPMENT DISTRICT LEE COUNTY, FLORIDA RECONCILIATION OF THE STATEMENT OF REVENUES, EXPENDITURES AND CHANGES IN FUND BALANCES OF GOVERNMENTAL FUNDS TO THE STATEMENT OF ACTIVITIES FOR THE FISCAL YEAR ENDED SEPTEMBER 30, 2021

Net change in fund balances - total governmental funds	\$ (18,191)
Amounts reported for governmental activities in the statement of activities are different because:	
Depreciation of capital assets is not recognized in the governmental fund statements but is reported as an expense in the statement of activities.	(282,921)
Repayment of long-term liabilities are reported as expenditures in the governmental fund financial statement but such repayments reduce liabilities in the statement of net position and are eliminated in the statement of activities.	760,000
Amortization of the deferred amount on refunding and original issue discount is shown on the statement of activities but not on the fund financial statements.	(6,768)
The change in accrued interest on long-term liabilities between the current and prior fiscal year is recorded in the statement of activities but not in the fund financial statements.	 10,687
Change in net position of governmental activities	\$ 462,807

# VERANDAH EAST COMMUNITY DEVELOPMENT DISTRICT LEE COUNTY, FLORIDA NOTES TO FINANCIAL STATEMENTS

# NOTE 1 – NATURE OF ORGANIZATION AND REPORTING ENTITY

Verandah East Community Development District ("District") was created on December 6, 2005 by Ordinance 05-27 of the Lee County, Florida, pursuant to the Uniform Community Development District Act of 1980, otherwise known as Chapter 190, Florida Statutes. The Act provides among other things, the power to manage basic services for community development, power to borrow money and issue bonds, and to levy and assess non-ad valorem assessments for the financing and delivery of capital infrastructure.

The District was established for the purposes of financing and managing the acquisition, construction, maintenance and operation of a portion of the infrastructure necessary for community development within the District.

The District is governed by the Board of Supervisors ("Board"), which is composed of five members. The Supervisors are elected by the owners of the property within the District. The Board of Supervisors of the District exercise all powers granted to the District pursuant to Chapter 190, Florida Statutes. At September 30, 2021, all of the Board members are affiliated with the Developer, (owned by Kolter Homes), (the "Developer").

The Board has the responsibility for:

- 1. Assessing and levying assessments.
- 2. Approving budgets.
- 3. Exercising control over facilities and properties.
- 4. Controlling the use of funds generated by the District.
- 5. Approving the hiring and firing of key personnel.
- 6. Financing improvements.

The District is related to Verandah West Community Development District and shares the same Developer.

The financial statements were prepared in accordance with Governmental Accounting Standards Board ("GASB") Statements. Under the provisions of those standards, the financial reporting entity consists of the primary government, organizations for which the District is considered to be financially accountable and other organizations for which the nature and significance of their relationship with the District are such that, if excluded, the financial statements of the District would be considered incomplete or misleading. There are no entities considered to be component units of the District; therefore, the financial statements include only the operations of the District.

# NOTE 2 – SUMMARY OF SIGNIFICANT ACCOUNTING POLICIES

#### **Government-Wide and Fund Financial Statements**

The basic financial statements include both government-wide and fund financial statements.

The government-wide financial statements (i.e., the statement of net position and the statement of activities) report information on all of the non-fiduciary activities of the primary government. For the most part, the effect of interfund activity has been removed from these statements.

The statement of activities demonstrates the degree to which the direct expenses of a given function or segment is offset by program revenues. *Direct expenses* are those that are clearly identifiable with a specific function or segment. *Program revenues* include 1) charges to customers who purchase, use or directly benefit from goods, services or privileges provided by a given function or segment (Operating-type special assessments for maintenance and debt service are treated as charges for services.) and 2) grants and contributions that are restricted to meeting the operational or capital requirements of a particular function or segment. Other items not included among program revenues are reported instead as *general revenues*.

#### Measurement Focus, Basis of Accounting and Financial Statement Presentation

The government-wide financial statements are reported using the *economic resources measurement* focus and the *accrual basis of accounting*. Revenues are recorded when earned and expenses are recorded when a liability is incurred, regardless of the timing of related cash flows. Assessments are recognized as revenues in the year for which they are levied. Grants and similar items are to be recognized as revenue as soon as all eligibility requirements imposed by the provider have been met.

Governmental fund financial statements are reported using the *current financial resources measurement focus* and the *modified accrual basis of accounting*. Revenues are recognized as soon as they are both measurable and available. Revenues are considered to be *available* when they are collectible within the current period or soon enough thereafter to pay liabilities of the current period. For this purpose, the government considers revenues to be available if they are collected within 60 days of the end of the current fiscal period. Expenditures are recorded when a liability is incurred, as under accrual accounting. However, debt service expenditures are recorded only when payment is due.

#### Assessments

Assessments are non-ad valorem assessments on all platted lots within the District. Assessments are levied each November 1 on property as of the previous January 1 to pay for the operations and maintenance of the District. The fiscal year for which annual assessments are levied begins on October 1 with discounts available for payments through February 28 and become delinquent on April 1. For debt service assessments, amounts collected as advance payments are used to prepay a portion of the Bonds outstanding. Otherwise, assessments are collected annually to provide funds for the debt service on the portion of the Bonds which are not paid with prepaid assessments.

Assessments and interest associated with the current fiscal period are all considered to be susceptible to accrual and so have been recognized as revenues of the current fiscal period. Only the portion of assessments receivable due within the current fiscal period is considered to be susceptible to accrual as revenue of the current period.

The District reports the following major governmental funds:

#### General Fund

The general fund is the general operating fund of the District. It is used to account for all financial resources except those required to be accounted for in another fund.

#### **Debt Service Fund**

The debt service fund is used to account for the accumulation of resources for the annual payment of principal and interest on long-term debt.

#### Capital Projects Fund

This fund accounts for the financial resources to be used for the acquisition or construction of major infrastructure within the District.

As a general rule, the effect of interfund activity has been eliminated from the government-wide financial statements.

When both restricted and unrestricted resources are available for use, it is the government's policy to use restricted resources first for qualifying expenditures, then unrestricted resources as they are needed.

#### Assets, Liabilities and Net Position or Equity

#### Restricted Assets

These assets represent cash and investments set aside pursuant to Bond covenants or other contractual restrictions.

#### Deposits and Investments

The District's cash and cash equivalents are considered to be cash on hand and demand deposits.

The District has elected to proceed under the Alternative Investment Guidelines as set forth in Section 218.415 (17) Florida Statutes. The District may invest any surplus public funds in the following:

- a) The Local Government Surplus Trust Funds, or any intergovernmental investment pool authorized pursuant to the Florida Interlocal Cooperation Act;
- b) Securities and Exchange Commission registered money market funds with the highest credit quality rating from a nationally recognized rating agency;
- c) Interest bearing time deposits or savings accounts in qualified public depositories;
- d) Direct obligations of the U.S. Treasury.

Securities listed in paragraph c and d shall be invested to provide sufficient liquidity to pay obligations as they come due. In addition, surplus funds may be deposited into certificates of deposit which are insured and any unspent Bond proceeds are required to be held in investments as specified in the Bond Indenture.

The District records all interest revenue related to investment activities in the respective funds. Investments are measured at amortized cost or reported at fair value as required by generally accepted accounting principles.

#### Prepaid Items

Certain payments to vendors reflect costs applicable to future accounting periods and are recorded as prepaid items in both government-wide and fund financial statements.

#### Capital Assets

Capital assets, which include property, plant and equipment, and infrastructure assets (e.g., roads, sidewalks and similar items) are reported in the government activities columns in the government-wide financial statements. Capital assets are defined by the government as assets with an initial, individual cost of more than \$5,000 (amount not rounded) and an estimated useful life in excess of two years. Such assets are recorded at historical cost or estimated historical cost if purchased or constructed. Donated capital assets are recorded at acquisition value at the date of donation.

The costs of normal maintenance and repairs that do not add to the value of the asset or materially extend assets lives are not capitalized. Major outlays for capital assets and improvements are capitalized as projects are constructed.

Property, plant and equipment of the District are depreciated using the straight-line method over the following estimated useful lives:

AssetsYearsInfrastructure – water management20-30

In the governmental fund financial statements, amounts incurred for the acquisition of capital assets are reported as fund expenditures. Depreciation expense is not reported in the governmental fund financial statements.

#### Assets, Liabilities and Net Position or Equity (Continued)

#### Unearned Revenue

Governmental funds report unearned revenue in connection with resources that have been received, but not yet earned.

#### Refundings of Debt

For current refundings and advance refundings resulting in the defeasance of debt, the difference between the reacquisition price and the net carrying amount of the old debt is reported as a deferred outflow of resources and recognized ratably as a component of interest expense over the remaining life of the old debt or the life of the new debt, whichever is shorter.

#### Long-Term Obligations

In the government-wide financial statements long-term debt and other long-term obligations are reported as liabilities in the statement of net position. Bond premiums and discounts are deferred and amortized ratably over the life of the Bonds. Bonds payable are reported net of applicable premiums or discounts. Bond issuance costs are expensed when incurred.

In the fund financial statements, governmental fund types recognize premiums and discounts, as well as issuance costs, during the current period. The face amount of debt issued is reported as other financing sources. Premiums received on debt issuances are reported as other financing sources while discounts on debt issuances are reported as other financing uses. Issuance costs, whether or not withheld from the actual debt proceeds received, are reported as debt service expenditures.

#### Deferred Outflows/Inflows of Resources

In addition to assets, the statement of financial position will sometimes report a separate section for deferred outflows of resources. This separate financial statement element, deferred outflows of resources, represents a consumption of net position that applies to a future period(s) and so will not be recognized as an outflow of resources (expense/expenditure) until then.

In addition to liabilities, the statement of financial position will sometimes report a separate section for deferred inflows of resources. This separate financial statement element, deferred inflows of resources, represents an acquisition of net position that applies to a future period(s) and so will not be recognized as an inflow of resources (revenue) until that time.

#### Fund Equity/Net Position

In the fund financial statements, governmental funds report non spendable and restricted fund balance for amounts that are not available for appropriation or are legally restricted by outside parties for use for a specific purpose. Assignments of fund balance represent tentative management plans that are subject to change.

# Assets, Liabilities and Net Position or Equity (Continued)

#### Fund Equity/Net Position (Continued)

The District can establish limitations on the use of fund balance as follows:

<u>Committed fund balance</u> – Amounts that can be used only for the specific purposes determined by a formal action (resolution) of the Board of Supervisors. Commitments may be changed or lifted only by the Board of Supervisors taking the same formal action (resolution) that imposed the constraint originally. Resources accumulated pursuant to stabilization arrangements sometimes are reported in this category.

<u>Assigned fund balance</u> – Includes spendable fund balance amounts established by the Board of Supervisors that are intended to be used for specific purposes that are neither considered restricted nor committed. The Board may also assign fund balance as it does when appropriating fund balance to cover differences in estimated revenue and appropriations in the subsequent year's appropriated budget. Assignments are generally temporary and normally the same formal action need not be taken to remove the assignment.

The District first uses committed fund balance, followed by assigned fund balance and then unassigned fund balance when expenditures are incurred for purposes for which amounts in any of the unrestricted fund balance classifications could be used.

Net position is the difference between assets and deferred outflows of resources less liabilities and deferred inflows of resources. Net position in the government-wide financial statements are categorized as net investment in capital assets, restricted or unrestricted. Net investment in capital assets represents net position related to infrastructure and property, plant and equipment. Restricted net position represents the assets restricted by the District's Bond covenants or other contractual restrictions. Unrestricted net position consists of the net position not meeting the definition of either of the other two components.

#### **Other Disclosures**

#### Use of Estimates

The preparation of financial statements in conformity with generally accepted accounting principles requires management to make estimates and assumptions that affect the reported amounts of assets and liabilities, and disclosure of contingent assets and liabilities at the date of the financial statements, and the reported amounts of revenues and expenditures during the reporting period. Actual results could differ from those estimates.

# **NOTE 3 – BUDGETARY INFORMATION**

The District is required to establish a budgetary system and an approved Annual Budget. Annual Budgets are adopted on a basis consistent with generally accepted accounting principles for the general fund. All annual appropriations lapse at fiscal year-end.

The District follows these procedures in establishing the budgetary data reflected in the financial statements.

- a) Each year the District Manager submits to the District Board a proposed operating budget for the fiscal year commencing the following October 1.
- b) Public hearings are conducted to obtain public comments.
- c) Prior to October 1, the budget is legally adopted by the District Board.
- d) All budget changes must be approved by the District Board.
- e) The budgets are adopted on a basis consistent with generally accepted accounting principles.
- f) Unused appropriation for annually budgeted funds lapse at the end of the year.

# **NOTE 4 – DEPOSITS AND INVESTMENTS**

# **Deposits**

The District's cash balances were entirely covered by federal depository insurance or by a collateral pool pledged to the State Treasurer. Florida Statutes Chapter 280, "Florida Security for Public Deposits Act", requires all qualified depositories to deposit with the Treasurer or another banking institution eligible collateral equal to various percentages of the average daily balance for each month of all public deposits in excess of any applicable deposit insurance held. The percentage of eligible collateral (generally, U.S. Governmental and agency securities, state or local government debt, or corporate bonds) to public deposits is dependent upon the depository's financial history and its compliance with Chapter 280. In the event of a failure of a qualified public depository, the remaining public depositories would be responsible for covering any resulting losses.

# **Investments**

The District's investments were held as follows at September 30, 2021:

	Amortized Cost		Credit Risk	Maturities
Money Market Mutual Funds - First American				Weighted average of the fund
Government Obligations Fund Class Y	\$	879,100	S&PAAAm	portfolio: 44 days
Total Investments	\$	879,100		

*Credit risk* – For investments, credit risk is generally the risk that an issuer of an investment will not fulfill its obligation to the holder of the investment. This is measured by the assignment of a rating by a nationally recognized statistical rating organization. Investment ratings by investment type are included in the preceding summary of investments.

*Concentration risk* – The District places no limit on the amount the District may invest in any one issuer.

*Interest rate risk* – The District does not have a formal policy that limits investment maturities as a means of managing exposure to fair value losses arising from increasing interest rates.

However, the Bond Indenture limits the type of investments held using unspent proceeds.

*Fair Value Measurement* – When applicable, the District measures and records its investments using fair value measurement guidelines established in accordance with GASB Statements. The framework for measuring fair value provides a fair value hierarchy that prioritizes the inputs to valuation techniques.

These guidelines recognize a three-tiered fair value hierarchy, in order of highest priority, as follows:

- Level 1: Investments whose values are based on unadjusted quoted prices for identical investments in active markets that the District has the ability to access;
- Level 2: Investments whose inputs other than quoted market prices are observable either directly or indirectly; and,
- Level 3: Investments whose inputs are unobservable.

The fair value measurement level within the fair value hierarchy is based on the lowest level of any input that is significant to the entire fair value measurement. Valuation techniques used should maximize the use of observable inputs and minimize the use of unobservable inputs.

Money market investments that have a maturity at the time of purchase of one year or less and are held by governments other than external investment pools should be measured at amortized cost. Accordingly, the District's investments have been reported at amortized cost above.

# NOTE 5 – CAPITAL ASSETS

Capital asset activity for the fiscal year ending September 30, 2021, was as follows:

	Beginning Balance	Additions	Reductions	Ending Balance
Governmental activities				
Capital assets, not being depreciated				
Land	\$ 12,789,435	\$-	\$-	\$ 12,789,435
Infrastructure under construction	2,738,412	-	-	2,738,412
Total capital assets, not being depreciated	15,527,847	-	-	15,527,847
Capital assets, being depreciated				
Infrastructure	8,455,040	-	-	8,455,040
Total capital assets, being depreciated	8,455,040	-	-	8,455,040
Less accumulated depreciation for:				
Infrastructure	3,442,505	282,921	-	3,725,426
Total accumulated depreciation	3,442,505	282,921	-	3,725,426
Total capital assets, being depreciated, net	5,012,535	(282,921)	-	4,729,614
Governmental activities capital assets	\$ 20,540,382	\$ (282,921)	\$-	\$ 20,257,461

The total cost of the project has been estimated at approximately \$2,500,000, any costs in excess of the amount available from the Series 2016 bond proceeds will be paid by the Developer. Certain improvements will be conveyed to other governmental entities upon completion of the project.

Depreciation expense was charged to the maintenance and operations function.

#### **NOTE 6 – LONG TERM LIABILITIES**

#### Series 2016

On October 1, 2016, the District issued \$20,615,000 of Special Assessment Revenue Refunding and Improvement Bonds Series 2016, due May 1, 2037, with interest rates ranging from 3.375%-4.25%. The Bonds were issued to refund the District's outstanding Capital Improvements Revenue Bonds, Series 2006 (the "Refunded Bonds"), acquire and construct certain assessable improvements (the "Project"), and pay certain costs associated with the issuance of the Bonds. Interest is to be paid semiannually on each May 1 and November 1. Principal on the Bonds is to be paid serially commencing May 1, 2017 through May 1, 2037.

The Series 2016 Bonds are subject to redemption at the option of the District prior to maturity. The Series 2016 Bonds are subject to extraordinary mandatory redemption prior to maturity in the manner determined by the Bond Registrar if certain events occurred as outlined in the Bond Indenture.

The Bond Indenture established a debt service reserve requirement as well as other restrictions and requirements relating principally to the use of proceeds to pay for the infrastructure improvements and the procedures to be followed by the District on assessments to property owners. The District agrees to levy special assessments in annual amounts adequate to provide payment of debt service and to meet the reserve requirements. The District was in compliance with the requirements at September 30, 2021.

# NOTE 6 – LONG TERM LIABILITIES (Continued)

# Long-term debt activity

Changes in long-term liability activity for the fiscal year ending September 30, 2021, were as follows:

	Beginning Balance	A	dditions	Re	eductions	Ending Balance	_	ue Within Ine Year
Governmental activities								
Bonds payable:								
Series 2016	\$ 17,780,000	\$	-	\$	760,000	\$ 17,020,000	\$	785,000
Less: Original issue discount	21,967		-		1,373	20,594		-
Total	\$ 17,758,033	\$	-	\$	758,627	\$ 16,999,406	\$	785,000

At September 30, 2021, the scheduled debt service requirements on the long-term debt were as follows:

Year ending	Governmental Activities							
September 30:	Principal			Interest	Total			
2022	\$	785,000	\$	684,844	\$	1,469,844		
2023	815,000			655,406		1,470,406		
2024	845,000			624,844		1,469,844		
2025	880,000		593,156			1,473,156		
2026	910,000			560,156		1,470,156		
2027-2031		5,130,000		2,235,356		7,365,356		
2032-2036		6,265,000		1,106,494		7,371,494		
2037		1,390,000		59,075		1,449,075		
Total	\$	17,020,000	\$	6,519,331	\$	23,539,331		

# **NOTE 7 – CONCENTRATION**

The District's activity is dependent upon the continued involvement of the Developer, the loss of which could have a material adverse effect on the District's operations.

#### NOTE 8 – MANAGEMENT COMPANY

The District has contracted with Wrathell, Hunt and Associates to perform management advisory services, which include financial and accounting services. Certain employees of the management company also serve as officers of the District. Under the agreement, the District compensates the management company for management, accounting, financial reporting, computer and other administrative costs.

#### **NOTE 9 – RISK MANAGEMENT**

The District is exposed to various risks of loss related to torts; theft of, damage to, and destruction of assets; errors and omissions; and natural disasters. The District has obtained commercial insurance from independent third parties to mitigate the costs of these risks; coverage may not extend to all situations.

#### VERANDAH EAST COMMUNITY DEVELOPMENT DISTRICT LEE COUNTY, FLORIDA SCHEDULE OF REVENUES, EXPENDITURES AND CHANGES IN FUND BALANCE - BUDGET AND ACTUAL – GENERAL FUND FOR THE FISCAL YEAR ENDED SEPTEMBER 30, 2021

	Budgeted Amounts				Actual	Variance with Final Budget - Positive		
		Original		Final	ŀ	Amounts	(N	legative)
REVENUES								
Assessments								
Assessments	\$	169,356	\$	170,858	\$	170,858	\$	-
Interest Income		263		22		22		
Total revenues		169,619		170,880		170,880		-
EXPENDITURES Current: General government Maintenance and operations		112,717 56,466		119,686 57,291		116,604 52,137		3,082 5,154
Total expenditures		169,183		176,977		168,741		8,236
Excess (deficiency) of revenues over (under) expenditures	\$	436	\$	(6,097)		2,139	\$	8,236
Fund balance - beginning						36,905		
Fund balance - ending					\$	39,044		

See notes to required supplementary information

# VERANDAH EAST COMMUNITY DEVELOPMENT DISTRICT LEE COUNTY, FLORIDA NOTES TO REQUIRED SUPPLEMENTARY INFORMATION

The District is required to establish a budgetary system and an approved Annual Budget for the general fund. The District's budgeting process is based on estimates of cash receipts and cash expenditures which are approved by the Board. The budget approximates a basis consistent with accounting principles generally accepted in the United States of America (generally accepted accounting principles).

The legal level of budgetary control, the level at which expenditures may not exceed budget, is in the aggregate. Any budget amendments that increase the aggregate budgeted appropriations must be approved by the Board of Supervisors. The general fund budget for the fiscal year ended September 30, 2021, was amended to increase revenues by \$1,261 and increase appropriations by \$7,794. Actual general fund expenditures did not exceed appropriations for the fiscal year ended September 30, 2021.

#### VERANDAH EAST COMMUNITY DEVELOPMENT DISTRICT LEE COUNTY, FLORIDA OTHER INFORMATION – DATA ELEMENTS REQUIRED BY FL STATUTE 218.39(3)(C) UNAUDITED

<u>Element</u>	Comments					
Number of district employees compensated at 9/30/2021	None					
Number of independent contractors compensated in September 2021	None					
Employee compensation for FYE 9/30/2021 (paid/accrued)	None					
Independent contractor compensation for FYE 9/30/2021	None					
Construction projects to begin on or after October 1; (>\$65K)	None					
Budget variance report	See page 21 of annual financial report					
Ad Valorem taxes;	Not applicable					
Millage rate FYE 9/30/2021	Not applicable					
Ad valorem taxes collected FYE 9/30/2021	Not applicable					
Outstanding Bonds:	Not applicable					
Non ad valorem special assessments;						
Special assessment rate FYE 9/30/2021	Operations and maintenance - \$233.04-\$233.18					
	Debt service - \$1,300 - \$3,755					
Special assessments collected FYE 9/30/20XX	\$1,620,954					
Outstanding Bonds:						
Series 2006, due May 1, 2037,	See Note 6, page 20 for details					



951 Yamato Road • Suite 280 Boca Raton, Florida 33431 (561) 994-9299 • (800) 299-4728 Fax (561) 994-5823 www.graucpa.com

# INDEPENDENT AUDITOR'S REPORT ON INTERNAL CONTROL OVER FINANCIAL REPORTING AND ON COMPLIANCE AND OTHER MATTERS BASED ON AN AUDIT OF FINANCIAL STATEMENTS PERFORMED IN ACCORDANCE WITH GOVERNMENT AUDITING STANDARDS

To the Board of Supervisors Verandah East Community Development District Lee County, Florida

We have audited, in accordance with the auditing standards generally accepted in the United States of America and the standards applicable to financial audits contained in *Government Auditing Standards* issued by the Comptroller General of the United States, the financial statements of the governmental activities and each major fund of Verandah East Community Development District, Lee County, Florida ("District") as of and for the fiscal year ended September 30, 2021, and the related notes to the financial statements, which collectively comprise the District's basic financial statements, and have issued our report thereon dated June 28, 2022.

# Internal Control Over Financial Reporting

In planning and performing our audit of the financial statements, we considered the District's internal control over financial reporting (internal control) to determine the audit procedures that are appropriate in the circumstances for the purpose of expressing our opinions on the financial statements, but not for the purpose of expressing an opinion on the effectiveness of the District's internal control. Accordingly, we do not express an opinion on the effectiveness of the District's internal control.

A *deficiency in internal control* exists when the design or operation of a control does not allow management or employees, in the normal course of performing their assigned functions, to prevent, or detect and correct misstatements on a timely basis. A *material weakness* is a deficiency, or a combination of deficiencies, in internal control, such that there is a reasonable possibility that a material misstatement of the entity's financial statements will not be prevented, or detected and corrected on a timely basis. A *significant deficiency* is a deficiency, or a combination of deficiencies, in internal control that is less severe than a material weakness, yet important enough to merit attention by those charged with governance.

Our consideration of internal control was for the limited purpose described in the first paragraph of this section and was not designed to identify all deficiencies in internal control that might be material weaknesses or, significant deficiencies. Given these limitations, during our audit we did not identify any deficiencies in internal control that we consider to be material weaknesses. However, material weaknesses may exist that have not been identified.

#### **Compliance and Other Matters**

As part of obtaining reasonable assurance about whether the District's financial statements are free from material misstatement, we performed tests of its compliance with certain provisions of laws, regulations, contracts, and agreements, noncompliance with which could have a direct and material effect on the determination of financial statement amounts. However, providing an opinion on compliance with those provisions was not an objective of our audit, and accordingly, we do not express such an opinion. The results of our tests disclosed no instances of noncompliance or other matters that are required to be reported under *Government Auditing Standards*.

# Purpose of this Report

The purpose of this report is solely to describe the scope of our testing of internal control and compliance and the results of that testing, and not to provide an opinion on the effectiveness of the entity's internal control or on compliance. This report is an integral part of an audit performed in accordance with *Government Auditing Standards* in considering the entity's internal control and compliance. Accordingly, this communication is not suitable for any other purpose.

I hav & Associates

June 28, 2022



951 Yamato Road • Suite 280 Boca Raton, Florida 33431 (561) 994-9299 • (800) 299-4728 Fax (561) 994-5823 www.graucpa.com

#### INDEPENDENT AUDITOR'S REPORT ON COMPLIANCE WITH THE REQUIREMENTS OF SECTION 218.415, FLORIDA STATUTES, REQUIRED BY RULE 10.556(10) OF THE AUDITOR GENERAL OF THE STATE OF FLORIDA

To the Board of Supervisors Verandah East Community Development District Lee County, Florida

We have examined Verandah East Community Development District, Lee County, Florida's ("District") compliance with the requirements of Section 218.415, Florida Statutes, in accordance with Rule 10.556(10) of the Auditor General of the State of Florida during the fiscal year ended September 30, 2021. Management is responsible for District's compliance with those requirements. Our responsibility is to express an opinion on District's compliance based on our examination.

Our examination was conducted in accordance with attestation standards established by the American Institute of Certified Public Accountants. Those standards require that we plan and perform the examination to obtain reasonable assurance about whether the District complied, in all material respects, with the specified requirements referenced in Section 218.415, Florida Statutes. An examination involves performing procedures to obtain evidence about whether the District complied with the specified requirements. The nature, timing, and extent of the procedures selected depend on our judgment, including an assessment of the risks of material noncompliance, whether due to fraud or error. We believe that the evidence we obtained is sufficient and appropriate to provide a reasonable basis for our opinion. Our examination does not provide a legal determination on the District's compliance with specified requirements.

In our opinion, the District complied, in all material respects, with the aforementioned requirements for the fiscal year ended September 30, 2021.

This report is intended solely for the information and use of the Legislative Auditing Committee, members of the Florida Senate and the Florida House of Representatives, the Florida Auditor General, management, and the Board of Supervisors of Verandah East Community Development District, Lee County, Florida and is not intended to be and should not be used by anyone other than these specified parties.

B way & Assocutes

June 28, 2022



951 Yamato Road • Suite 280 Boca Raton, Florida 33431 (561) 994-9299 • (800) 299-4728 Fax (561) 994-5823 www.graucpa.com

#### MANAGEMENT LETTER PURSUANT TO THE RULES OF THE AUDITOR GENERAL FOR THE STATE OF FLORIDA

To the Board of Supervisors Verandah East Community Development District Lee County, Florida

#### **Report on the Financial Statements**

We have audited the accompanying basic financial statements of Verandah East Community Development District ("District") as of and for the fiscal year ended September 30, 2021, and have issued our report thereon dated June 28, 2022.

# Auditor's Responsibility

We conducted our audit in accordance with auditing standards generally accepted in the United States of America; Government Auditing Standards, issued by the Comptroller General of the United State; and Chapter 10.550, Rules of the Florida Auditor General. Those standards require that we plan and perform the audit to obtain reasonable assurance about whether the financial statements are free of material misstatement.

# Other Reporting Requirements

We have issued our Independent Auditor's Report on Internal Control over Financial Reporting and on Compliance and Other Matters Based on an Audit of the Financial Statements Performed in Accordance with *Government Auditing Standards;* and Independent Auditor's Report on an examination conducted in accordance with *AICPA Professional Standards*, AT-C Section 315, regarding compliance requirements in accordance with Chapter 10.550, Rules of the Auditor General. Disclosures in those reports, which are dated June 28, 2022, should be considered in conjunction with this management letter.

# Purpose of this Letter

The purpose of this letter is to comment on those matters required by Chapter 10.550 of the Rules of the Auditor General for the State of Florida. Accordingly, in connection with our audit of the financial statements of the District, as described in the first paragraph, we report the following:

- I. Current year findings and recommendations.
- II. Status of prior year findings and recommendations.
- III. Compliance with the Provisions of the Auditor General of the State of Florida.

Our management letter is intended solely for the information and use of the Legislative Auditing Committee, members of the Florida Senate and the Florida House of Representatives, the Florida Auditor General, Federal and other granting agencies, as applicable, management, and the Board of Supervisors of Verandah East Community Development District, Lee County, Florida and is not intended to be and should not be used by anyone other than these specified parties.

We wish to thank Verandah East Community Development District, Lee County, Florida and the personnel associated with it, for the opportunity to be of service to them in this endeavor as well as future engagements, and the courtesies extended to us.

B you & associates

June 28, 2022

# **REPORT TO MANAGEMENT**

# I. CURRENT YEAR FINDINGS AND RECOMMENDATIONS

None

# II. PRIOR YEAR FINDINGS AND RECOMMENDATIONS

None

#### III. COMPLIANCE WITH THE PROVISIONS OF THE AUDITOR GENERAL OF THE STATE OF FLORIDA

Unless otherwise required to be reported in the auditor's report on compliance and internal controls, the management letter shall include, but not be limited to the following:

1. A statement as to whether or not corrective actions have been taken to address findings and recommendations made in the preceding annual financial audit report.

There were no significant findings and recommendations made in the preceding annual financial audit report for the fiscal year ended September 30, 2020.

2. Any recommendations to improve the local governmental entity's financial management.

There were no such matters discovered by, or that came to the attention of, the auditor, to be reported for the fiscal year ended September 30, 2021.

3. Noncompliance with provisions of contracts or grant agreements, or abuse, that have occurred, or are likely to have occurred, that have an effect on the financial statements that is less than material but which warrants the attention of those charged with governance.

There were no such matters discovered by, or that came to the attention of, the auditor, to be reported, for the fiscal year ended September 30, 2021.

- 4. The name or official title and legal authority of the District are disclosed in the notes to the financial statements.
- 5. The District has not met one or more of the financial emergency conditions described in Section 218.503(1), Florida Statutes.
- 6. We applied financial condition assessment procedures and no deteriorating financial conditions were noted as of September 30, 2021. It is management's responsibility to monitor financial condition, and our financial condition assessment was based in part on representations made by management and the review of financial information provided by same.
- 7. Management has provided the specific information required by Section 218.39(3)(c) in the Other Information section of the financial statements on page 23.

# VERANDAH EAST COMMUNITY DEVELOPMENT DISTRICT



### **RESOLUTION 2022-06**

## A RESOLUTION OF THE BOARD OF SUPERVISORS OF THE VERANDAH EAST COMMUNITY DEVELOPMENT DISTRICT HEREBY ACCEPTING THE AUDITED FINANCIAL REPORT FOR THE FISCAL YEAR ENDED SEPTEMBER 30, 2021

**WHEREAS**, the District's Auditor, Grau & Associates, has heretofore prepared and submitted to the Board, for accepting, the District's Audited Financial Report for Fiscal Year 2019;

## NOW, THEREFORE, BE IT RESOLVED BY THE BOARD OF SUPERVISORS OF THE VERANDAH EAST COMMUNITY DEVELOPMENT DISTRICT;

1. The Audited Financial Report for Fiscal Year 2021 heretofore submitted to the Board is hereby accepted for Fiscal Year 2021, for the period ending September 30, 2021; and

2. A verified copy of said Audited Financial Report for Fiscal Year 2021 shall be attached hereto as an exhibit to this Resolution in the District's "Official Record of Proceedings".

**PASSED AND ADOPTED** this 10th day of August, 2022.

## VERANDAH EAST COMMUNITY DEVELOPMENT DISTRICT

Secretary/Assistant Secretary

Chair/Vice Chair, Board of Supervisors

# VERANDAH EAST COMMUNITY DEVELOPMENT DISTRICT



# The News-Press media group

### VERANDAH EAST CDD 2300 GLADES RD #410W BOCA RATON, FL 33431 ATTN DAPHNE GILLYARD

#### STATE OF WISCONSIN COUNTY OF BROWN:

Before the undersigned authority personally appeared said legal clerk, who on oath says that he or she is a Legal Assistant of the News-Press, a daily newspaper published at Fort Myers in Lee County, Florida; that the attached copy of advertisement, being a Legal Ad in the matter of

#### PUBLIC NOTICE

In the Twentieth Judicial Circuit Court was published in said newspaper in the issues of:

#### 7/21/2022; 7/27/2022

Affiant further says that the said News-Press is a paper of general circulation daily in Lee, Charlotte, Collier, Glades and Hendry Counties and published at Fort Myers, in said Lee County, Florida, and that the said newspaper has heretofore been continuously published in said Lee County, Florida each day and has been entered as periodicals matter at the post office in Fort Myers. in said Lee County, Florida, for a period of one year next preceding the first publication of the attached copy of advertisement; and affiant further says that he or she has never paid nor promised any person, firm or corporation any discount, rebate, commission or refund for the purpose of securing this advertisement for publication in the said newspaper.

Sworn to and Subscribed before me this 27th of July, 2022

Legal Clerk Notary Public County of Brown Stake of

My commission expires

Publication Cost: \$2,985.20 Ad No: GCl0915853 Customer No: 900986 PO#: PUBLIC NOTICE THIS IS NOT AN INVOICE

NANCY HEYRMAN Notary Public State of Wisconsin

NOTICE OF PUBLIC HEARING TO CONSIDER THE ADOPTION OF THE FISCAL YEAR 2022/2023 BUDGET; NOTICE OF PUBLIC HEARING TO CONSIDER THE IMPOSITION OF OPERATIONS AND MAINTENANCE SPECIAL ASSESSMENTS, ADOPTION OF AN ASSESSMENT ROLL, AND THE LEVY, COLLECTION, AND ENFORCEMENT OF THE SAME; AND NOTICE OF REGULAR BOARD OF SUPERVISORS' MEETING.

#### Upcoming Public Hearings, and Regular Meeting

The Board of Supervisors ("Board") of the Verandah East Community Development District ("District") will hold the following two public hearings and a regular meeting:

DATE: TIME LOCATION:

1:00 p.m. Verandah Community Association, Inc., 11390 Palm Beach Blvd., First Floor Fort Myers, Florida 33905

Wednesday, August 10, 2022

The first public hearing is being held pursuant to Chapter 190, Florida Statutes, to receive public comment and objections on the District's proposed budget ("Proposed Budget") for the fiscal year beginning October 1, 2022 and ending September 30, 2023 ("Fiscal Year 2022/2023"). The second public hearing is being held pursuant to Chapters 170, 190 and 197, Florida Statutes, to consider the imposition of operations and maintenance special assessments ("O&M Assessments") upon the lands located within the District, to fund the Proposed Budget for Fiscal Year 2022/2023; to consider the adoption of an assessment roll; and, to provide for the levy, collection, and enforcement of assessments. At the conclusion of the hearings, the Board will, by resolution, adopt a budget and levy O&M Assessments as finally approved by the Board. A Board meeting of the District will also be held where the Board may consider any other District business

#### **Description of Assessments**

The District imposes O&M Assessments on benefitted property within the District for the purpose of funding the District's general administrative, operations, and maintenance budget. Pursuant to Section 170.07, Florida Statutes, a description of the services to be funded by the O&M Assessments, and the properties to be impoved and benefitted from the O&M Assessments, are all set forth in the Proposed Budget. A geographic depiction of the property potentially subject to the proposed O&M Assessments, si identified in the map attached hereto. The table below shows the schedule of the proposed O&M Assessments, which are subject to change at the bodget. subject to change at the hearing:

Land Use	Total # of Units / Acres	EAU Factor	Proposed Annual O&M Assessment (including collection costs / early payment discounts)
Single Family	757	1.00	\$434.91

The proposed O&M Assessments as stated include collection costs and/or early payment discounts, which Lee County ("County") may impose on assessments that are collected on the County tax bill. Moreover, pursuant to Section 197.3632(4), Florida Statutes, the lien amount shall serve as the "maximum rate" authorized by law for O&M Assessments, such that no assessment hearing shall be held or notice provided in future years unless the assessments are proposed to be increased or another criterion within Section 197.3632(4), Florida Statutes, is met. Note that the O&M Assessments do not include any debt service assessments previously levied by the District and due to be collected for Fiscal Year 2022/2023.

For Fiscal Year 2022/2023, the District intends to have the County tax collector collect the assessments imposed on certain eveloped property, and will directly collect the assessments imposed on the remaining benefitted property by sending out a bill prior to, or during, November 2022. It is important to pay your assessment because failure to pay will cause a tax certificate to be issued against the property which may result in loss of title, or for direct billed assessments, may result in a foreclosure action, which also may result in a loss of title. The District's decision to collect assessments on the tax roll or by direct billing does not preclude the District from later electing to collect those or other assessments in a different manner at a future time.

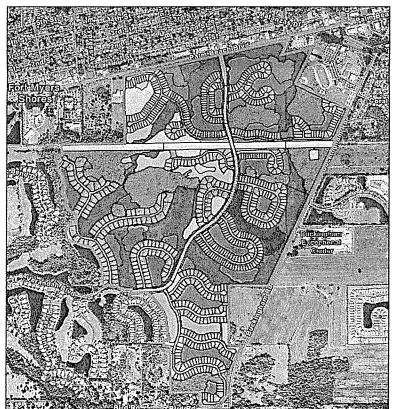
#### Additional Provisions

The public hearings and meeting are open to the public and will be conducted in accordance with the provisions of Florida Iaw. A copy of the Proposed Budget, proposed assessment roll, and the agenda for the hearings and meeting may be obtained at the offices of the District Manager, located at Wrathell, Hunt and Associates, LLC, at 2300 Glades Road, Suite 410W. Boca Raton, Florida 33431, Ph: (561) 571-0010 ("District Manager's Office"), during normal business hours. The public hearings and meeting may be continued to a date, time, and place to be specified on the record at the hearings or meeting. There may be occasions when staff or board members may participate by speaker telephone.

Any person requiring special accommodations at this meeting because of a disability or physical impairment should contact the District Manager's Office at least forty-eight (48) hours prior to the meeting. If you are hearing or speech impaired, please contact the Florida Relay Service by dialing 7-1-1, or 1-800-955-8771 (TTY) / 1-800-955-8770 (Voice), for aid in contacting the District Manager's Office.

Please note that all affected property owners have the right to appear and comment at the public hearings and meeting, and may also file written objections with the District Manager's Office within twenty (20) days of issuance of this notice. Each person who decides to appeal any decision made by the Board with respect to any matter considered at the public hearings or meeting is advised that person will need a record of proceedings and that accordingly, the person may need to ensure that a verbatim record of the proceedings is made, including the testimony and evidence upon which such appeal is to be based. If you have any questions, please do not hesitate to contact the District Manager's Office.

District Manager





City of Sanibel is accepting applications for the following positions:

BUILDING INSPECTOR: Inspect plumbing, dechtrat, methanical and other related inspections for building construction. Certification as a Building Inspectar in the State of Florida with 1 and 2 hamily dwelling certification (B) 3 or more state certifications in Building. Plumbing, Electica Methanical and/er Plane Stamming is <u>gravity</u>. Florid artives a license, High Stored Dyoman, and free [2998) resists related instructionation for the Management field. Satiany range is \$60,805 to \$91,207, annuality, based on licensing and experience.

CHEF BUILDING OFFICIAL: Serves as Over Building Official and Department Director response for the approvision, management and technical direction of ad personnel and achietes of the Building Department. This imply response big posticity is accountable for the proper issuarce of Dubling persons. The managing building and set enspections in accountable the proper issuarce of Dubling persons and entransports. Dubling and set enspections personal and contractive circuity processing. Industry of the proper issuarce and the technology and personal and contractive circuity processing. Industry of the activity of the personal the OLY 5 federal Energiency Management Administration (EMA) flood program. Perform after cubes as regulated or assigned under the administrative direction of the OLY Manage. Bablet's degree from an accedited colyce or unrestry with a many in Engineering. Architecture, Building Construction, or a railate field. License Building construction or the State assigned under the Degramment Administration (Feld) for the (5) must have been in a management or supervision assigned under the unsent and transport and generation REGUIRED. Statery aronge is \$114,656 to \$111,384 annually, based on licensing, certification and/or experience.

DEPUTY BUILDING OFFICIAL: Responsible for examining plans and specifications for new construction and DEPUTY BUILDING OF HCIAL Response for examining para and specifications to new construction and remoteling of easily platicins. Provide assistance to the public on interpretation and applications of specific building electrical, and mechanical acides and regulations. Two-year degree from and accredited collegt, supplemented by ten (10) years experience inconstruction intelli fold or an equivalent combination of training and experience. Wall fordat Driver 5 Lecence, State of Fronta Building Code Administration, Standard Inspector, and Standard Pans Scammer leteness by the Driver of Success State of Fronta Blegation and FEOURIED. Statary range las 594,328 to 5141,492 annuality. based on licensing, certification and/or experience.

ENGINEERING INTERN: Sorve under the supervision of the Deputy Community Sorverse Director/hole: Wavs. Operators: responsible in technical engineering wavs. The Topherengia and Auto Warks projects. Sorvers as project manage and/or occupier of moderalely official Phate Wavks projects and is responsible for various appects of planning, design, permiting, a diding and contriction services. All engineering wavs is performed under the appectivition and direction of a Professional Engineer registered in the State of Horida. Excluding a control as a concentre of the awards with a may in onix or environmental engineering or table tide; or conscional capitalismo as an engineering intern parsant to Prons Status, and Engineer Intern Testing Certification; or an equivalent combination of expressee and ta an sq. Status range is 557,909 to 586,864 annuality, based on licensing, certification, and/or experience.

ENGINEERING TECHNICIAN: to perform technical engineering work in the office & field in support of engineering projects, propare engineering design skelches, plans & maps, cost estimates and specifications, collaborati and confers with webdyess, contractes, engineers and guide; and provides support to professional engineering staff. Performs as project manager for capital improvement projects and performs other work as requested Bachelor's Degree in Engineering of Engineering Technology, and provides support Engineering professional engineering staff. Performs as project manager for capital improvement projects and performs other work as requested Bachelor's Degree in Engineering of Engineering Technology, as vacaultated of Sterice Degree in Cult Engineering or related field of an equivalent combination of taxing and esperience. Experience with Auro/DU and GIS or other technical mapping is essential. Salary angle is \$50,024 to \$75,036 annuality, based on Ilcensing, certification, and/or experience.

EXECUTIVE ASSISTANT TO THE CITY MANAGER: Perloms difficult and complex high level socretural administrative and circial duties in support of the City Managet. Addits with the day-to-day general administrative and bunness details of the City Manager 2014 cit, latel candidate will have operintern in buck general administrative and Fvents purmiting, Requires an Associativa Degree and Noir (4) years of progressively responseb administrative accentrices. Advanced Microbiol Differ under complex solida se essensial. Starting asslary is SS2;25: 05 730,788 annually, based on experience.

FISCAL ASSISTANT: Responsible for performing routine, moderately complex to paraprotectional accounting work reliating to accounts payable functions and outsioner service work involved in processing financia U brancations as symmetif or various tass, fees, while yealing, fines, business tar recepts, permit and other financia to baseness on CAy. Requires an Associates dopre or completion of two (2) years of curse work in an accounting, finance or business or a list circleted the work supplemented by a minimum of these (3) years of progressivy in repossible accounting parts or fiscal assistant experience, or an equivalent combination of education and espectence. Exceptional computer with while Microsoft Office 2010 Word and Excet required. Salary range is \$45,373 to \$68,060 annually, based on licensing, certification, and/or experience.

LIFEGUARD (Part-time, As-needed): Current Red Cross Lifeguard, CPR and First Aid Certifications REQUIRED. Must be a high school graduate or current High School senior, age 17 or older, Pay rate is \$17.94 per hour.

PERMIT TECHNICIAN: Assists observations and contractors with the processes of application, review and approval to building permits and inspections enforcing compliance with established State, County and City safety coets. Employee is responsible for adminisability/diservation work in relation to regulatory structures, inspection advices, and permiting and Ecensing functions for building construction throughout the City. Requires high Scredo Diplama or (ED. supplemental by three (3) for (w(1) gars progressive) resonable screars/abilicultameter since septence. Vary Public Certification. Salary range is \$39, 195 to \$50,793, based on licensing, certification, and/or environces.

PLANNER: Perform professional planning work in the implementation and enforcement of the Comprehensive Land PLANNER: Perform protessional planning work in the implementation and enforcement of the Comprehensive Loan User Plan. 1 and Providenment Tokica, and relicid development thus: regulations codes, and outhances. A Bachelsin degree from an accordied college or university in thibm and/or Regional Parning, Public Aministration, Architecture, Economics, Georgany, Econopering, Econoportation, Enormentant Management or Studes, stude roades, Provide Economics, Decorgany, Econopering, Econoportation, Enormentant Management or Studes, stude roades, Prover Point a plus, Salary range Is \$57,000 to \$86,864 annuality, based on licensing, certification and/or Experience.

POLICE AIDE (Part-time, As-needed): Primary function is to control pedetricin and vehou/ar traific flow at various assigned intersections and the control of bathic leading in and out of special events. Request standing and walking with repetitive hand and arm movement for extended or continuous periods of time while working in the outco elements. Additional dues as trags are of column assisting with escenting whiles parking enforcement; and entergroups management lunctions. High school diploma or equivalent and valid Flor da driver's license are required. Weekend, evening & holiday work required. Pay Is \$18.84 per hour.

POLICE OFFICER (Certified Outside the State of Florida): MUST be cancerly cettind as a law enforcement officer in another state to quality for this pib class. Is perform a water variety of poice, law enforcement, and investigative distas including the protection of lak and property, crime distiction, ratific enforcement, enorgency management, and out public safety reprosibilities. Candidates must possesse current Law Enforcement Certification in another state, High School Diploma or GED, and ability to obtain a Florida Driver's License within 30 days of employment. Shit, holday and weekens werk required. Starting pay is \$57,909 annually

POLICE OFFICER: I aw enforcement and investigative dutes and either public safety responsibilities. MUST POSESS CURRENT Florida Department of Law Enforcement (FDLE) Certification, high Schoo Dighma of ED and Valid Briad Divers' I cleans or ability to bothan a FL Divers' License within 30 and sensitive Shit hid day and weekend work required. Paid heath and dental insurance for officers, spouse/orgendents. Starting pays 18 557, 900 annually.

Public WORKS DIRECTOR/CITY ENGINEER: Sonis in an executive level position that is responsible to the overall election, administration, and management of the Public Works Organizment which insules Beach & Paris, and Stress J. Dramage. Reservation for administration of the Public Works Organizment which insules Mean and elevels and the second stress of the Public Works Organizment which insules Mean and elevels and the second stress of the Public Works Organizment of the Stress of the elevels of the Stress of the Public Works Organizment of the elevels of the Stress of the Public Works Organizment of the organization of the Public Works Organizment of advisoring the stress of the Stress of the Stress of the public Users of the Stress of the Stress of the Stress of the public Users of the Stress of the Stress of the public Users of the Stress of the Stress of the Stress of the public Users of the Stress of the Stress of the Stress of the public Users of the Stress of the Stress of the public Users of the Stress of the Stress of the public Users of the Stress of the Stress of the public Users of the Stress of the public Users of the Stress of the Stress

RECREATION AIDE (Part-time, As-needed): High school senior or High school graduate, must be age 17 or older. Experience as a you'rit coursefor dis rable, but not required. Starting pay rate is \$15:50 per hour.

RECREATION SERVICES ASSISTANT (Part-time, As-needed): To perform receptonst administrative and dental duces in support of the Recreation Center High school diploma or general excitation degree (KBI) and nex (b) years of organizative (psional dentation administrative exponentic, or an Assocratics Bogree from an accredicat callege or an examplent combinition of ducation and espennee. Pay is \$17.09 per hour.

TRADESWORKER (Full-Time) - Portom a wee range of select and som-skilled work in the construction mandmarker and regard IC by mask stand use pairs municipal belongs, tak filter, regularent and gravids. Skil work assigned notices construk, pairing, submiter, concernitio tange and more exercise. Skield stades escennce preferent fibria over silecters reauries with aking to acquite a Rindig CD, work - Einst the 'o' her and aking ta acquire 50 of 'stade' lyottator' concernition (State). Skield stade weekend schedule. Salary range is \$41,155 to \$61,733 annuality, based on licensing, certification and/or experience

The City of Sanbe offers lat-time emoryees highly competitive senelits inducing health and certal insurance. If earce ADAD muscree, long term dissolvity, retrement pair, betweet compensation pair, vacation, merca, and personal leave 10 pair holicopy, unlimites Sanbei Causeway transporter and Cape Coral bridge folls pair. If applicable, and numerous autorities genetics

Positions are open until filled. Complete job descriptions for advertised positions are available online interested contributive zan ponky at https://www.dovernmendides.com/comercition.het \_FIG12D2DMFAVP













O'MA,LEY \$1,116.00 AD# 5351413 7/27/2022 Ap 533143) 2077029 Retification of Balaon Fest An applicit on has been upomited by Although a state of the state of the state for a new Works's Telecommunications the new Works's Telecommunications for a new Yorks's Telecommunications for a new Yorks's Telecommunications for a new Yorks's Telecommunications the proposed viscourses

 VAM, AND, AND, ANDIE, OT, WOLLAN, EXCAPD OF MERNORS METRIC.
 The Beard of Luper-state (Filesch) of Varian Schements, Dereitigment of Varian Schements, Dereitigment, Dereitin, Dereitigment, Dereitigment, Dereitigment, Dereitigment, De the event of poor visibility or other 👽 Legal Notices 👘 🐼 Legal Notices 👘 💽 Legal Notices

VERANDAH EAST COMMUNITY DEVELOPMENT DISTRICT NOTICE OF PUBLIC HEATING TO CONSIDER THE ADOPTION OF THE FISCAL YEAR X7227252 DUP DUBLIC HEATING TO CONSIDER THE MOPOSITION OF OPERATIONS AND MAINTENANCE SPECIAL ADOPTION OF AN ASSESSMENT ROLL AND THE LEVY COLLECTION, AND ENFORCEMENT OF THE SA OT REGULAT BOATON OF SUPERVISORS MEETING.

COULD DOARD OF SUPERVISOR'S VEETING.
Usccenting builts (Hardings, and Hesukar Meeting
Use Board of Supervisor, "Board") of the Versional Call Community Development Datiest ("Distinct") will hadd the
Control of Supervisor, "Board" (1), 2022
DATE
Verdersan, August 10, 2022
COUNTING Verdersan, August 10, 2022
COUNTING Verdersan, August 10, 2022
COUNTING Verdersan, Commenty Association, Inc.
11300 New Board Bud, "Yes Hoard
Top Counting of Development Datiest 10, 2022
COUNTING
Verdersan, Commenty 10, 2002
COUNTING
Verdersan, County 10, 2002
COUNTING
Verd

- For thypes. Florts 33050 The first podde heaving is being real poyouwh to Dispter 190, Florts Statutes, to receive public convenient and objections on the Distor's proposed budget (Phoposed Budget) for the finally are beinging Cottoer 1, 2023 and endre Statutes 40, 2022 (Final Have 2022/2023) The second public heaving being the physical to Cottoer 10, 1923 and 1916, Finals Statutes, consider the increasion of operations and maintrance special assessments (Cottoer 1, and 2014). Finals and and the Exception of the Phoposed Budget in final final and the Statutes and the Statutes and the Budget I and the Statutes a levy O&M Assessments as finally app consider any other District business

Distribution of Assessments in privated administration of the effect of the propose of the propose of the data of the District privated administration, generators, and mainmannes bedget. Provident Section 120 07, Forthal Sections, a development administration of the data of the

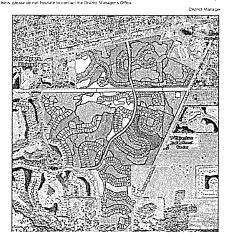


The proposed GAM Assessments as stated include collector costs and/or early payment decounts, which Lee County Thomas proper an assessments has a stated include collector to the GAM to be "Moreover provant to Section 10333126 housing" in the state of the state of the GAM to be a state of the GAM to be an assessment have properties of the assessment have properties to be increased on another contensis with Section 193 GAX(4). Fronta State to be more that the GAM assessment are properties to be increased on another contensis with Section 193 GAX(4). Fronta State to be contended to front 20222023.

ber Aussenreits protocols into Danci and during bei codencial for Pacel Yeau (202020).
bei Priscul War (2020), zhi du chard verinders ta name the course has a conservation through a conservation into and a conservation of the end of

her zum o sona one server ing zwissen og sonaer remoter. Ung person sonaer server ing zwissen og sonaer ingen og besaute of a disably og pyskal ingenieren dvold ostal og sonaer ingenieren og so onder ingenieren og sonaer ingenieren og sonaer ingenieren og sonaer ingenieren og sonaer ingenieren og son onder ingenieren og sonaer ingenieren og sonaer ingenieren og sonaer ingenieren og sonaer ingenieren og son onder ingenieren og sonaer onder ingenieren og sonaer ingenieren og sonaer ingenieren og sonaer ingenieren og sonaer ingenieren og sonaer

nd Malages Unce. Teams note to all affectos property overen have the right to appear and comment all the public hearings and means also devotes that objectos a simple block to assign 4 Shifty work to being 500 days of based or earlier works. Each base that persons the real a rend of or porcentions and taccordeny, the porcent may real earlier works. The simple base that persons the real a rend of or porcentions and taccordeny is beyone may real earlier works that are of of the porcenting is made including the testimory and extence and which appeals to be based. If you ha base, based on the provide the during the based marging of the source of the simple and which appeals to be based. If you ha base, based on the theorem is the based transmission Street.





nearing date The public hearings and meeting are open to the public and will be consult-con accordence with the provisions of flor da law. The public hearings area meeting may be continued to a date, sume, and place to be specified on the excoud at the meeting. There may be occasions when Board Supervisors of per telephone or other electronic means.

Any perion requiring spe-cal accommodations at this meeting because of a diability or physical im-painment should contact the Datrice Manager's Dirtice at least tors-eight (48) hours prior to the meeting. If you are hearing or speech impaired, please along 1-bit, or 1-800-955-8271 (TTV/1-1 800-955-8270 (Voce), for a d in con-tacting the District Manager's Office.

taining the Junion Kanager's Unice. Each periors won derdies to appeal any decision made by the Board with re-user to any mater compared all the distribution of the second of the proceedings and that accordingly, the proceedings and that accordingly, the basim record of the proceedings and derive upon which such appeal is to be based.

Srian Lamb District Manager Run Date: 7/20/2022 & 07/27/2022

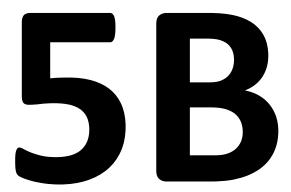
SELL IT BUY IT FIND IT cars vard sales tickets antiques motorcycles computers hoats sports equipment

instruments jewelry furniture auctions collectibles appliances cameras coins

pets

Place your classified ad today.

# VERANDAH EAST COMMUNITY DEVELOPMENT DISTRICT



### **RESOLUTION 2022-07**

## THE ANNUAL APPROPRIATION RESOLUTION OF THE VERANDAH EAST COMMUNITY DEVELOPMENT DISTRICT ("DISTRICT") RELATING TO THE ANNUAL APPROPRIATIONS AND ADOPTING THE BUDGETS FOR THE FISCAL YEAR BEGINNING OCTOBER 1, 2022, AND ENDING SEPTEMBER 30, 2023; AUTHORIZING BUDGET AMENDMENTS; AND PROVIDING AN EFFECTIVE DATE.

WHEREAS, the District Manager has, prior to the fifteenth (15<sup>th</sup>) day in June, 2022, submitted to the Board of Supervisors ("Board") of the Verandah East Community Development District ("District") proposed budgets ("Proposed Budget") for the fiscal year beginning October 1, 2022 and ending September 30, 2023 ("Fiscal Year 2022/2023") along with an explanatory and complete financial plan for each fund of the District, pursuant to the provisions of Section 190.008(2)(a), *Florida Statutes*; and

WHEREAS, at least sixty (60) days prior to the adoption of the Proposed Budget, the District filed a copy of the Proposed Budget with the local governing authorities having jurisdiction over the area included in the District pursuant to the provisions of Section 190.008(2)(b), *Florida Statutes*; and

**WHEREAS**, the Board set a public hearing thereon and caused notice of such public hearing to be given by publication pursuant to Section 190.008(2)(a), *Florida Statutes*; and

**WHEREAS**, the District Manager posted the Proposed Budget on the District's website at least two days before the public hearing; and

WHEREAS, Section 190.008(2)(a), *Florida Statutes*, requires that, prior to October 1<sup>st</sup> of each year, the Board, by passage of the Annual Appropriation Resolution, shall adopt a budget for the ensuing fiscal year and appropriate such sums of money as the Board deems necessary to defray all expenditures of the District during the ensuing fiscal year; and

WHEREAS, the District Manager has prepared a Proposed Budget, whereby the budget shall project the cash receipts and disbursements anticipated during a given time period, including reserves for contingencies for emergency or other unanticipated expenditures during the fiscal year.

# NOW, THEREFORE, BE IT RESOLVED BY THE BOARD OF SUPERVISORS OF THE VERANDAH EAST COMMUNITY DEVELOPMENT DISTRICT:

## SECTION 1. BUDGET

a. The Board has reviewed the Proposed Budget, a copy of which is on file with the office of the District Manager and at the District's Local Records Office, and hereby approves certain amendments thereto, as shown in Section 2 below.

- b. The Proposed Budget, attached hereto as **Exhibit "A,"** as amended by the Board, is hereby adopted in accordance with the provisions of Section 190.008(2)(a), *Florida Statutes* (**"Adopted Budget"**), and incorporated herein by reference; provided, however, that the comparative figures contained in the Adopted Budget may be subsequently revised as deemed necessary by the District Manager to reflect actual revenues and expenditures.
- c. The Adopted Budget, as amended, shall be maintained in the office of the District Manager and at the District's Local Records Office and identified as "The Budget for the Verandah East Community Development District for the Fiscal Year Ending September 30, 2022."
- d. The Adopted Budget shall be posted by the District Manager on the District's official website within thirty (30) days after adoption, and shall remain on the website for at least 2 years.

## SECTION 2. APPROPRIATIONS

There is hereby appropriated out of the revenues of the District, for Fiscal Year 2022/2023, the sum of \$1,786,731 to be raised by the levy of assessments and/or otherwise, which sum is deemed by the Board to be necessary to defray all expenditures of the District during said budget year, to be divided and appropriated in the following fashion:

TOTAL GENERAL FUND	\$ 316,325
DEBT SERVICE FUND - (SERIES 2016)	<u>\$1,470,406</u>
TOTAL ALL FUNDS	\$1,786,731

## SECTION 3. BUDGET AMENDMENTS

Pursuant to Section 189.016, *Florida Statutes*, the District at any time within Fiscal Year 2022/2023 or within 60 days following the end of the Fiscal Year 2022/2023 may amend its Adopted Budget for that fiscal year as follows:

- a. The Board may authorize an increase or decrease in line item appropriations within a fund by motion recorded in the minutes if the total appropriations of the fund do not increase.
- b. The District Manager or Treasurer may authorize an increase or decrease in line item appropriations within a fund if the total appropriations of the fund do not increase and if the aggregate change in the original appropriation item does not exceed \$10,000 or 10% of the original appropriation.

- c. By resolution, the Board may increase any appropriation item and/or fund to reflect receipt of any additional unbudgeted monies and make the corresponding change to appropriations or the unappropriated balance.
- d. Any other budget amendments shall be adopted by resolution and consistent with Florida law.

The District Manager or Treasurer must establish administrative procedures to ensure that any budget amendments are in compliance with this Section 3 and Section 189.016, *Florida Statutes*, among other applicable laws. Among other procedures, the District Manager or Treasurer must ensure that any amendments to budget under subparagraphs c. and d. above are posted on the District's website within 5 days after adoption and remain on the website for at least 2 years.

**SECTION 4. EFFECTIVE DATE.** This Resolution shall take effect immediately upon adoption.

PASSED AND ADOPTED THIS 10TH DAY OF AUGUST, 2022.

ATTEST:

## VERANDAH EAST COMMUNITY DEVELOPMENT DISTRICT

Secretary/Assistant Secretary

Chair/Vice Chair, Board of Supervisors

Exhibit A

VERANDAH EAST & VERANDAH WEST COMMUNITY DEVELOPMENT DISTRICTS PROPOSED BUDGETS FISCAL YEAR 2023

# VERANDAH EAST & VERANDAH WEST COMMUNITY DEVELOPMENT DISTRICTS TABLE OF CONTENTS

Description	Page Number(s)
Combined General Fund Budgets	1 - 2
Definitions of General Fund Expenditures	3 - 4
General Fund Budget - Verandah East	5 - 6
General Fund Budget - Verandah West	7 - 8
Debt Service Fund Budget - Verandah East - Series 2016 Bonds	9
Debt Service Fund - Verandah East - Series 2016 Bonds - Debt Service Schedule	10
Debt Service Fund Budget - Verandah West - Series 2013 Bonds	11
Debt Service Fund - Verandah West - Series 2013 A Bonds - Debt Service Schedule	12
Projected Assessments - Verandah East	13
Projected Assessments - Verandah West	14

# VERANDAH EAST & VERANDAH WEST COMMUNITY DEVELOPMENT DISTRICTS COMBINED GENERAL FUND BUDGETS FISCAL YEAR 2023

		Fiscal	l Year 2022		
	Adopted	Actual	Projected	Total	Proposed
	Budget	through	through	Actual &	Budget
	FY 2022	3/31/2022	9/30/2022	Projected	FY 2023
REVENUES					
Assessment levy: on-roll - gross	\$ 382,644				\$ 531,305
Allowable discounts (4%)	(15,306)				(21,252)
Assessment levy: on-roll - net	367,338	\$355,935	\$ 11,403	\$ 367,338	510,053
Assessment levy: off-roll	19,154	7,981	11,173	19,154	18,999
Interest and miscellaneous	600	30	570	600	600
Total revenues	387,092	363,946	23,146	387,092	529,652
EXPENDITURES					
Professional & admin					
Supervisors	7,000	4,000	3,000	7,000	7,000
Management and accounting	124,960	62,480	62,480	124,960	124,960
Audit	14,900	-	14,900	14,900	14,900
Legal	10,000	9,128	872	10,000	10,000
Field management	21,163	10,581	10,582	21,163	21,163
Engineering	5,000	26,114	11,500	37,614	5,000
Trustee	10,000	5,375	4,625	10,000	10,000
Dissemination agent	8,280	4,140	4,140	8,280	8,280
Arbitrage rebate calculation	3,000	-	3,000	3,000	3,000
Assessment roll preparation	24,000	24,000	-	24,000	24,000
Telephone	775	388	387	775	775
Postage	500	651	-	651	500
Insurance	13,300	13,539	-	13,539	15,200
Printing & binding	1,614	807	807	1,614	1,614
Legal advertising	1,500	763	737	1,500	1,500
Office expenses & supplies	250	-	250	250	250
Website	1,410	-	1,410	1,410	1,410
ADA website compliance	400	-	400	400	400
Contingencies	1,500	676	824	1,500	1,500
Annual district filing fee	350	273		273	350
Total professional & admin	249,902	162,915	119,914	282,829	251,802
Water management					
Contractual services	115,000	48,929	66,071	115,000	123,050
Aquascaping/pipe cleanout	5,000	351	4,649	5,000	5,000
Perimeter fence/wall repairs Cap Rpl (not shared)	-	-	-	-	100,000
Perimeter Fence /Wall ongoing RM (not shared)	-	-	-	-	20,000
Utilities	3,000	458	742	1,200	1,200
Contingencies	5,000	-	5,000	5,000	5,000
Total water management	128,000	49,738	76,462	126,200	254,250

# VERANDAH EAST & VERANDAH WEST COMMUNITY DEVELOPMENT DISTRICTS COMBINED GENERAL FUND BUDGETS FISCAL YEAR 2023

	Adopted	Actual	Projected	Total	Pro	oposed
	Budget	through	through	Actual &	В	udget
	FY 2022	3/31/2022	9/30/2022	Projected	F١	2023
Other fees and charges						
Property appraiser	1,740	1,211	529	1,740		1,740
Tax collector	5,740	2,785	2,955	5,740		2,610
Total other fees and charges	7,480	3,996	3,484	7,480		4,350
Total expenditures	385,382	216,649	199,860	416,509		510,402
Net increase/(decrease) of fund balance	1,710	147,297	(176,714)	(29,417)		19,250
Fund balance - beginning (unaudited)	147,319	162,520	309,817	162,520		133,103
Fund balance - ending (projected)	\$ 149,029	\$309,817	\$ 133,103	\$ 133,103	\$	152,353

# VERANDAH EAST & VERANDAH WEST COMMUNITY DEVELOPMENT DISTRICTS DEFINITIONS OF GENERAL FUND EXPENDITURES

## EXPENDITURES

Supervisors	\$	7,000	)
Statutorily set at \$200 for each meeting of the Board of Supervisors not to exceed \$4,800 for each fiscal year. The District anticipates four (4) meetings and all five (5) Board Members receiving fees.	·	-	
Management and accounting Wrathell, Hunt and Associates, LLC specializes in managing Community Development Districts in the State of Florida by combining the knowledge, skills and experience of a team of professionals to ensure compliance with all governmental requirements of the Districts, develop financing programs, oversee the issuance of tax exempt bonds, and operate and maintain the assets of the community.	1:	24,960	•
Audit Fees		14,900	)
The Districts are required to complete annual, independent examinations of their accounting records and procedures. These audits are conducted pursuant to Florida law and the rules of the Florida Auditor General.		,	
Legal		10,000	)
The District's attorney provides on-going general counsel and legal representation. He handles issues relating to public finance, public bidding, rulemaking, open meetings, public records, real property dedications, conveyances and contracts.			
Field management	:	21,163	;
Wrathell, Hunt & Associates, LLC is responsible for day-to-day field operations. These responsibilities include, but are not limited to, preparing and bidding services, contract administration, hiring and maintaining qualified personnel, preparing operating schedules and policies, ensuring compliance with operating permits, preparing and implementing field operating budgets, providing District-related information to the public and attending board meetings.			
Engineering Johnson Engineering provides an array of engineering and consulting services to the Districts, assisting in developing infrastructure and improvement-related solutions for them in addition to advising the Districts on facility maintenance.		5,000	,
Trustee		10,000	)
Annual fees paid to U.S. Bank for acting as trustee, paying agent and registrar.		0.000	
Dissemination agent The Districts must annually disseminate financial information in order to comply with the requirements of Rule 15c2-12 under the Securities & Exchange Act of 1934.		8,280	,
Arbitrage rebate calculation		3,000	)
To ensure the Districts' compliance with all tax regulations, annual computations are necessary to calculate arbitrage rebate liability.			
Assessment roll preparation The Districts have contracts with AJC Associates, Inc., to prepare the annual assessment rolls.		24,000	1
Telephone Telephone and fax machine services.		775	;
Postage		500	)
Mailing of agenda packages, overnight deliveries, correspondence, etc.		4 5 000	
Insurance The Districts carry public officials liability and general liability insurance. Each District has a general liability insurance limit of \$1,000,000 (\$2,000,000 general aggregate) and a public officials liability limit of \$1,000,000.		15,200	,

# VERANDAH EAST & VERANDAH WEST COMMUNITY DEVELOPMENT DISTRICTS DEFINITIONS OF GENERAL FUND EXPENDITURES

### **EXPENDITURES (continued)**

EXPENDITORES (continued)	
Printing & binding	1,614
Letterhead, envelopes, copies, etc.	
Legal advertising	1,500
Required advertisements for monthly meetings, special meetings, public hearings, bidding, etc.	
Office expenses & supplies	250
Administrative and accounting supplies.	
Website	1,410
ADA website compliance	400
Contingencies	1,500
Bank charges and miscellaneous expenses incurred throughout the year.	,
Annual district filing fee	350
Annual fee paid to the Department of Economic Opportunity.	
Contractual services	123,050
Contracts entered into by the Districts for water management related professional services.	,
Aquascaping/pipe cleanout	5,000
Expenses incurred relating to supplemental lake littoral plantings and lake interconnect pipe cleanout.	,
Perimeter fence/wall repairs Cap Rpl (not shared)	100,000
Perimeter Fence /Wall ongoing RM (not shared)	20,000
Utilities	1,200
Covers the costs of Electricity for CDD aerators.	
Contingencies	5,000
Miscellaneous water management expenses incurred throughout the year.	
Property appraiser	1,740
The property appraiser's fee is \$1.00 per parcel.	
Annual Fee paid to Wachovia Bank for the service provided as Trustee, Paying Agent and Registrar.	
Tax collector	2,610
The tax collector's fee is \$1.50 of assessments collected.	
Total expenditures	\$510,402

# VERANDAH EAST COMMUNITY DEVELOPMENT DISTRICT GENERAL FUND BUDGET FISCAL YEAR 2023

	Adopted	Actual	Projected	Total	Proposed
	Budget	through through		Actual &	Budget
	FY 2022	3/31/2022	9/30/2022	Projected	FY 2023
REVENUES					
Assessment levy: on-roll - gross	\$176,409				\$329,231
Allowable discounts (4%)	(7,056)				(13,169)
Assessment levy: on-roll - net	169,353	\$ 166,339	\$ 3,014	\$ 169,353	316,062
Interest and miscellaneous	263	15	248	263	263
Total revenues	169,616	166,354	3,262	169,616	316,325
EXPENDITURES					
Professional & admin					
Supervisors	3,064	1,758	1,306	3,064	3,070
Management and accounting	54,698	27,349	27,349	54,698	54,805
Audit	6,522	-	6,522	6,522	6,535
Legal	4,377	3,614	763	4,377	4,386
Field management	9,264	4,632	4,632	9,264	9,282
Engineering	2,189	11,593	5,000	16,593	2,193
Trustee	4,377	2,372	2,005	4,377	4,386
Dissemination agent	3,624	1,812	1,812	3,624	3,631
Arbitrage rebate calculation	1,313	-	1,313	1,313	1,316
Assessment roll preparation	10,505	10,591	-	10,591	10,526
Telephone	339	170	169	339	340
Postage	219	286	-	286	219
Insurance	5,822	6,018	-	6,018	6,666
Printing & binding	706	353	353	706	708
Legal advertising	657	335	322	657	658
Office expenses & supplies	109	-	109	109	110
Website	617	-	617	617	618
ADA website compliance	175	-	175	175	175
Contingencies	657	352	305	657	658
Annual district filing fee	153	77		77	154
Total professional & admin	109,387	71,312	52,752	124,064	110,436
Water management					
Contractual services	50,338	21,653	28,685	50,338	53,967
Aquascaping/Pipe Cleanout	2,189	351	1,838	2,189	2,193
Perimeter fence/wall repairs Cap Rpl (not shared	-	-	-	, -	100,000
Perimeter Fence /Wall ongoing RM (not shar	-	-	-	-	20,000
Utilities	1,313	201	324	525	526
Contingencies	2,189	-	2,189	2,189	2,193
Total water management	56,029	22,205	33,036	55,241	178,879
-					

# VERANDAH EAST COMMUNITY DEVELOPMENT DISTRICT GENERAL FUND BUDGET FISCAL YEAR 2023

	Adopted	Actual	Projected	Total	Proposed
	Budget	through	through	Actual &	Budget
	FY 2022	3/31/2022	9/30/2022	Projected	FY 2023
Other fees and charges					
Property appraiser	802	720	82	802	804
Tax collector	2,646	1,090	1,556	2,646	1,206
Total other fees and charges	3,448	1,810	1,638	3,448	2,010
Total expenditures	168,864	95,327	87,426	182,753	291,325
Net increase/(decrease) of fund balance	752	71,027	(84,164)	(13,137)	25,000
Fund balance - beginning (unaudited)	32,928	39,044	110,071	39,044	25,907
Fund balance - ending (projected)	\$ 33,680	\$ 110,071	\$ 25,907	\$ 25,907	\$ 50,907

Assessment Summary								
			oposed	Total				
Description		Units	Ass	sessment	Ass	essment	Revenue	
On-roll		757.00	\$	233.04	\$	434.91	\$ 329,226.87	
Off-roll		0.00		219.16		414.86	0.00	
	Total units:	757.00			Tota	l revenue:	\$ 329,226.87	

# VERANDAH WEST COMMUNITY DEVELOPMENT DISTRICT GENERAL FUND BUDGET FISCAL YEAR 2023

	Adopted	Actual	Projected	Total	Proposed
	Budget	through	through	Actual &	Budget
	FY 2022	3/31/2022	9/30/2022	Projected	FY 2023
REVENUES					
Assessment levy: on-roll - gross	\$206,234				\$202,074
Allowable discounts (4%)	(8,249)				(8,083)
Assessment levy: on-roll - net	197,985	<b>\$</b> 189,596	\$ 8,389	\$ 197,985 <sup>.</sup>	193,991
Assessment levy: off-roll	19,154	7,981	11,173	19,154	18,999
Interest and miscellaneous	337	15	322	337	337
Total revenues	217,476	197,592	19,884	217,476	213,327
EXPENDITURES					
Professional & admin		0.040	4 00 4	0.000	
Supervisors	3,936	2,242	1,694	3,936	3,930
Management and accounting	70,262	35,131	35,131	70,262	70,155
Audit	8,378	-	8,378	8,378	8,365
Legal	5,623	5,514	109	5,623	5,614
Field management	11,899	5,949	5,950	11,899	11,881
Engineering	2,811	14,521	6,500	21,021	2,807
Trustee	5,623	3,003	2,620	5,623	5,614
Dissemination agent	4,656	2,328	2,328	4,656	4,649
Arbitrage rebate calculation	1,687	-	1,687	1,687	1,684
Assessment roll preparation	13,495	13,409	-	13,409	13,474
Telephone	436	218	218	436	435
Postage	281	365	-	365	281
Insurance	7,478	7,521	-	7,521	8,534
Printing & binding	908	454	454	908	906
Legal advertising	843	428	415	843	842
Office expenses & supplies	141	-	141	141	140
Website	793	-	793	793	792
ADA website compliance	225	-	225	225	225
Contingencies	843	324	519	843	842
Annual district filing fee	197	196		196	196
Total professional & admin fees	140,515	91,603	67,162	158,765	141,366
Water management					
Contractual services	64,662	27,276	37,386	64,662	69,083
Aquascaping/Pipe Cleanout	2,811	21,210	2,811	2,811	2,807
Utilities	1,687	- 257	418	675	2,807 674
Contingencies	2,811	201	2,811	2,811	2,807
Total water management	71,971	27,533	43,426	70,959	75,371
i olai walei manayemeni	11,971	21,000	43,420	70,959	10,011

# VERANDAH WEST COMMUNITY DEVELOPMENT DISTRICT GENERAL FUND BUDGET FISCAL YEAR 2023

	Adopted Budget FY 2022	Actual through 3/31/2022	Projected through 9/30/2022	Total Actual & Projected	Proposed Budget FY 2023
Other fees and charges					
Property appraiser	938	491	447	938	936
Tax collector	3,094	1,695	1,399	3,094	1,404
Total other fees and charges	4,032	2,186	1,846	4,032	2,340
Total expenditures	216,518	121,322	112,434	233,756	219,077
Net Increase/(decrease) of fund balance	958	76,270	(92,550)	(16,280)	(5,750)
Fund balance - beginning (unaudited)	114,391	123,476	199,746	123,476	107,196
Fund balance - ending (projected)	\$115,349	\$ 199,746	\$ 107,196	\$ 107,196	\$101,446

Assessment Summary										
	Total									
Description		Units	Ass	sessment	Assessment		Revenue			
On-roll		881.63	\$	233.04	\$	229.20	\$ 202,069.60			
Off-roll		87.40	219.16			217.38	18,999.01			
	Total units:	969.03			Total revenue:		\$ 221,068.61			

# VERANDAH EAST COMMUNITY DEVELOPMENT DISTRICT DEBT SERVICE FUND - SERIES 2016 BONDS FISCAL YEAR 2023

	Adopted	Actual	Projected	Total	Proposed
	Budget	through	through	Actual &	Budget
	FY 2022	3/31/2022	9/30/2022	Projected	FY 2023
REVENUES					
Assessment levy: on-roll - gross	\$ 1,507,189				\$ 1,507,189
Allowable discounts (4%)	(60,288)				(60,288)
Assessment levy: on-roll - net	1,446,901	\$ 1,411,548	\$ 35,353	\$ 1,446,901	1,446,901
Interest	-	34		34	
Total revenues	1,446,901	1,411,582	35,353	1,446,935	1,446,901
EXPENDITURES					
Debt service					
Principal	785,000	-	785,000	785,000	815,000
Interest	684,844	342,422	342,422	684,844	655,406
Total debt service	1,469,844	342,422	1,127,422	1,469,844	1,470,406
	, , -	_ ,	,	,,-	, , ,
Excess/(deficiency) of revenues					
over/(under) expenditures	(22,943)	1,069,160	(1,092,069)	(22,909)	(23,505)
			<b>,</b>		
Fund balance:					
Net increase/(decrease) in fund balance	(22,943)	1,069,160	(1,092,069)	(22,909)	(23,505)
Beginning fund balance (unaudited)	875,975	879,209	1,948,369	879,209	856,300
Ending fund balance (projected)	\$ 853,032	\$1,948,369	\$ 856,300	\$ 856,300	832,795
Use of fund balance					
Debt service reserve account balance (Require	ed)				(375,000)
Interest expense - November 1, 2023					(312,422)
Projected fund balance surplus/(deficit) as of	September 30,	2023			\$ 145,373

## Verandah East

Community Development District Series 2016 \$20,615,000

# **Debt Service Schedule**

Date	Pate Principal Coupon Interest		Interest	Total P+I
11/01/2022	-	-	327,703.13	327,703.13
05/01/2023	815,000.00	3.750%	327,703.13	1,142,703.13
11/01/2023	-	-	312,421.88	312,421.88
05/01/2024	845,000.00	3.750%	312,421.88	1,157,421.88
11/01/2024	-	-	296,578.13	296,578.13
05/01/2025	880,000.00	3.750%	296,578.13	1,176,578.13
11/01/2025	-	-	280,078.13	280,078.13
05/01/2026	910,000.00	3.750%	280,078.13	1,190,078.13
11/01/2026	-	-	263,015.63	263,015.63
05/01/2027	950,000.00	4.000%	263,015.63	1,213,015.63
11/01/2027	-	-	244,015.63	244,015.63
05/01/2028	985,000.00	4.000%	244,015.63	1,229,015.63
11/01/2028	-	-	224,315.63	224,315.63
05/01/2029	1,025,000.00	4.000%	224,315.63	1,249,315.63
11/01/2029	-	-	203,815.63	203,815.63
05/01/2030	1,065,000.00	4.000%	203,815.63	1,268,815.63
11/01/2030	-	-	182,515.63	182,515.63
05/01/2031	1,105,000.00	4.000%	182,515.63	1,287,515.63
11/01/2031	-	-	160,415.63	160,415.63
05/01/2032	1,155,000.00	4.125%	160,415.63	1,315,415.63
11/01/2032	-	-	136,593.75	136,593.75
05/01/2033	1,200,000.00	4.125%	136,593.75	1,336,593.75
11/1/2033			111,843.75	111,843.75
5/1/2034	1,250,000.00	4.125%	111,843.75	1,361,843.75
11/1/2034			86,062.50	86,062.50
5/1/2035	1,305,000.00	4.250%	86,062.50	1,391,062.50
11/1/2035			58,331.25	58,331.25
5/1/2036	1,355,000.00	4.250%	58,331.25	1,413,331.25
11/1/2036			29,537.50	29,537.50
5/1/2037	1,390,000.00	4.250%	29,537.50	1,419,537.50
Total	\$17,020,000.00	-	\$6,519,331.36	\$23,539,331.36

## VERANDAH WEST COMMUNITY DEVELOPMENT DISTRICT DEBT SERVICE FUND - SERIES 2013 BONDS

Adopted BudgetActual throughProjected throughTotal Actual & BudgetProposed BudgetREVENUESAssessment levy: on-roll - gross\$ 950,902\$ 945,391Allowable discounts (4%)(38,036)(37,816)Assessment levy: on-roll - net912,866\$ 866,702\$ 46,164\$ 912,866Assessment levy: on-roll - net912,866\$ 866,702\$ 46,164\$ 912,866Assessment levy: on-roll - net912,866\$ 866,702\$ 46,164\$ 912,866Assessment prepayments-41,944-41,944Interest-28-28Total revenues1,246,912981,311307,5731,288,8841,240,274EXPENDITURES Debt service-538,700269,350269,350538,700507,300Principal700,0005,000-5,000-Total expenditures1,238,700274,350969,3501,243,7001,227,300Excess/(deficiency) of revenues over/(under) expenditures8,212706,961(661,777)45,18412,974Fund balance: Net increase/(decrease) in fund balance sover/(under) expenditures8,212706,961(661,777)45,18412,974Fund balance: Net increase/(decrease) in fund balance sover/(under)\$ 674,460\$ 1,381,519\$ 719,742\$ 719,742\$ 732,716Use of fund balance Debt service reserve account balance (required) Interest expense - November 1, 2023 Projected fund balance surplus/(deficit) as		Fiscal Year 2022							
FY 2022         3/31/2022         9/30/2022         Projected         FY 2023           Assessment levy: on-roll - gross         \$ 950,902         \$ 945,391         (37,816)         (37,816)           Allowable discounts (4%)         (38,036)         (37,816)         (37,816)         907,575           Assessment levy: on-roll - net         912,866         \$ 866,702         \$ 46,164         \$ 912,866         907,575           Assessment levy: on-roll - net         912,866         \$ 866,702         \$ 46,164         \$ 912,866         907,575           Assessment levy: on-roll - net         912,866         \$ 866,702         \$ 46,164         \$ 912,866         907,575           Assessment levy: on-roll - net         912,866         \$ 866,702         \$ 46,164         \$ 912,866         907,575           Assessment levy: on-roll - net         .         28         -         28         -         28         -         28         -         28         -         1,240,274           EXPENDITURES         Debt service         -         5,000         -         5,000         -         5,000         -         5,000         -         5,000         -         -         5,000         -         5,000         -         1,227,300         -		Adopted	ŀ	Actual	F	rojected		Total	Proposed
REVENUES         \$ 950,902         \$ 945,391           Allowable discounts (4%)         (38,036)         (38,036)         (37,816)           Assessment levy: on-roll - net         912,866         \$ 866,702         \$ 46,164         \$ 912,866         907,575           Assessment levy: off-roll         334,046         72,637         261,409         334,046         32,699           Assessment prepayments         -         41,944         -         41,944         -         28         -         269,350         538,700         500,00         -         700,000         700,000         -         700,000         -         700,000         -         50,000         -         1,227,300         -         50,000 <t< td=""><td></td><td>Budget</td><td>th</td><td>nrough</td><td></td><td>through</td><td></td><td>Actual &amp;</td><td>Budget</td></t<>		Budget	th	nrough		through		Actual &	Budget
Assessment levy: on-roll - gross       \$ 950,902       \$ 945,391         Allowable discounts (4%)       (38,036)       (37,816)         Assessment levy: on-roll - net       912,866       \$ 866,702       \$ 46,164       \$ 912,866         Assessment levy: on-roll - net       912,866       \$ 866,702       \$ 46,164       \$ 912,866       907,575         Assessment levy: on-roll - net       912,866       \$ 866,702       \$ 46,164       \$ 912,866       907,575         Assessment prepayments       -       41,944       -       41,944       -       41,944       -         Interest       -       28       -       28       -       28       -       28       -       28       -       28       -       28       -       1,240,274         EXPENDITURES       Debt service       Principal       700,000       -       700,000       700,000       -       5,000       -       5,000       -       5,000       -       5,000       -       5,000       -       5,000       -       1,227,300         Excess/(deficiency) of revenues       0ver/(under) expenditures       8,212       706,961       (661,777)       45,184       12,974         Fund balance:       Net increase/(decrease) in fund		FY 2022	3/3	31/2022	9	/30/2022	F	Projected	FY 2023
Allowable discounts (4%)       (38,036)       (37,816)         Assessment levy: on-roll - net       912,866       \$ 866,702       \$ 46,164       \$ 912,866       907,575         Assessment levy: off-roll       334,046       72,637       261,409       334,046       332,699         Assessment prepayments       -       41,944       -       41,944       -       1,246,912       981,311       307,573       1,288,884       1,240,274         EXPENDITURES       -       28       -       270,000       -       5,000       -       700,000       -	REVENUES								
Assessment levy: on-roll - net       912,866       \$ 866,702       \$ 46,164       \$ 912,866       907,575         Assessment levy: off-roll       334,046       72,637       261,409       334,046       332,699         Assessment prepayments       -       41,944       -       41,944       -       41,944       -         Interest       -       28       -       28       -       28       -       28       -       28       -       1,240,274         EXPENDITURES       -       1,246,912       981,311       307,573       1,288,884       1,240,274         Expenditures       -       269,350       269,350       538,700       507,300         Principal       700,000       -       700,000       -       5,000       -         Total expenditures       -       1,238,700       274,350       969,350       1,243,700       1,227,300         Excess/(deficiency) of revenues over/(under) expenditures       8,212       706,961       (661,777)       45,184       12,974         Fund balance:       Net increase/(decrease) in fund balance       8,212       706,961       (661,777)       45,184       12,974         Beginning fund balance (projected)       \$ 674,460       \$ 1,381,519 <td>Assessment levy: on-roll - gross</td> <td>\$ 950,902</td> <td></td> <td></td> <td></td> <td></td> <td></td> <td></td> <td>\$ 945,391</td>	Assessment levy: on-roll - gross	\$ 950,902							\$ 945,391
Assessment levy: off-roll       334,046       72,637       261,409       334,046       332,699         Assessment prepayments       -       41,944       -       41,944       -         Interest       -       28       -       28       -         Total revenues       1,246,912       981,311       307,573       1,288,884       1,240,274         EXPENDITURES       Debt service       -       700,000       -       700,000       720,000         Interest       538,700       269,350       269,350       538,700       507,300         Prepayment       -       5,000       -       5,000       -         Total expenditures       1,238,700       274,350       969,350       1,243,700       1,227,300         Excess/(deficiency) of revenues over/(under) expenditures       8,212       706,961       (661,777)       45,184       12,974         Fund balance:       Net increase/(decrease) in fund balance       8,212       706,961       (661,777)       45,184       12,974         Beginning fund balance (projected) <u>666,248</u> / <sub>674,558</sub> 1,381,519       674,558       719,742       732,716         Use of fund balance       § 674,460       \$ 1,381,519       \$ 719,742       \$ 732,716<	Allowable discounts (4%)	(38,036)							(37,816)
Assessment prepayments       -       41,944       -       41,944       -         Interest       -       28       -       28       -         Total revenues       1,246,912       981,311       307,573       1,288,884       1,240,274         EXPENDITURES       Debt service       -       700,000       -       700,000       720,000         Interest       538,700       269,350       269,350       538,700       507,300         Prepayment       -       5,000       -       5,000       -         Total expenditures       1,238,700       274,350       969,350       1,243,700       1,227,300         Excess/(deficiency) of revenues over/(under) expenditures       8,212       706,961       (661,777)       45,184       12,974         Fund balance:       Net increase/(decrease) in fund balance       8,212       706,961       (661,777)       45,184       12,974         Beginning fund balance (unaudited)       666,248       674,558       1,381,519       674,558       719,742       732,716         Use of fund balance       (239,250)       \$       (448,350)       (239,250)       (239,250)	Assessment levy: on-roll - net	912,866	\$	866,702	\$	46,164	\$	912,866	907,575
Interest       -       28       -       28       -         Total revenues       1,246,912       981,311       307,573       1,288,884       1,240,274         EXPENDITURES       Debt service       -       700,000       -       700,000       700,000       720,000         Interest       538,700       269,350       269,350       538,700       507,300         Prepayment       -       5,000       -       5,000       -         Total expenditures       1,238,700       274,350       969,350       1,243,700       1,227,300         Excess/(deficiency) of revenues over/(under) expenditures       8,212       706,961       (661,777)       45,184       12,974         Fund balance:       Net increase/(decrease) in fund balance       8,212       706,961       (661,777)       45,184       12,974         Fund balance:       8,212       706,961       (661,777)       45,184       12,974         Beginning fund balance (unaudited)       666,248       674,558       1,381,519       674,558       719,742       732,716         Use of fund balance       (projected)       \$ 674,460       \$1,381,519       \$ 719,742       \$ 719,742       732,716         Use of fund balance       (projected) </td <td>Assessment levy: off-roll</td> <td>334,046</td> <td></td> <td>72,637</td> <td></td> <td>261,409</td> <td></td> <td>334,046</td> <td>332,699</td>	Assessment levy: off-roll	334,046		72,637		261,409		334,046	332,699
Total revenues $1,246,912$ $981,311$ $307,573$ $1,288,884$ $1,240,274$ EXPENDITURES Debt servicePrincipal $700,000$ - $700,000$ $700,000$ $720,000$ Interest $538,700$ $269,350$ $269,350$ $538,700$ $507,300$ Prepayment $5,000$ - $5,000$ -Total expenditures $1,238,700$ $274,350$ $969,350$ $1,243,700$ $1,227,300$ Excess/(deficiency) of revenues over/(under) expenditures $8,212$ $706,961$ $(661,777)$ $45,184$ $12,974$ Fund balance: Net increase/(decrease) in fund balance 	Assessment prepayments	-		41,944		-		41,944	-
EXPENDITURES           Debt service           Principal         700,000         -         700,000         720,000           Interest         538,700         269,350         269,350         538,700         507,300           Prepayment         -         5,000         -         5,000         -         -           Total expenditures         1,238,700         274,350         969,350         1,243,700         1,227,300           Excess/(deficiency) of revenues over/(under) expenditures         8,212         706,961         (661,777)         45,184         12,974           Fund balance: Net increase/(decrease) in fund balance         8,212         706,961         (661,777)         45,184         12,974           Ending fund balance (unaudited)         666,248         674,558         1,381,519         674,558         719,742         732,716           Use of fund balance         (pojected)         \$ 674,460         \$ 1,381,519         \$ 719,742         732,716           Use of fund balance         (pojected)         \$ 674,460         \$ 1,381,519         \$ 719,742         732,716           Use of fund balance         (pojected)         \$ (239,250)         (239,250)         (239,250)	Interest	-		28		-		28	-
Debt service           Principal         700,000         -         700,000         720,000           Interest         538,700         269,350         269,350         538,700         507,300           Prepayment         -         5,000         -         5,000         -         -           Total expenditures         1,238,700         274,350         969,350         1,243,700         1,227,300           Excess/(deficiency) of revenues over/(under) expenditures         8,212         706,961         (661,777)         45,184         12,974           Fund balance: Net increase/(decrease) in fund balance         8,212         706,961         (661,777)         45,184         12,974           Beginning fund balance (unaudited)         666,248         674,558         1,381,519         674,558         719,742         732,716           Use of fund balance         § 674,460         \$ 1,381,519         \$ 719,742         \$ 719,742         732,716           Use of fund balance         (required)         (448,350)         (239,250)         (239,250)	Total revenues	1,246,912		981,311		307,573		1,288,884	1,240,274
Debt service           Principal         700,000         -         700,000         720,000           Interest         538,700         269,350         269,350         538,700         507,300           Prepayment         -         5,000         -         5,000         -         -           Total expenditures         1,238,700         274,350         969,350         1,243,700         1,227,300           Excess/(deficiency) of revenues over/(under) expenditures         8,212         706,961         (661,777)         45,184         12,974           Fund balance: Net increase/(decrease) in fund balance         8,212         706,961         (661,777)         45,184         12,974           Beginning fund balance (unaudited)         666,248         674,558         1,381,519         674,558         719,742         732,716           Use of fund balance         § 674,460         \$ 1,381,519         \$ 719,742         \$ 719,742         732,716           Use of fund balance         (required)         (448,350)         (239,250)         (239,250)									
Principal       700,000       -       700,000       700,000       720,000         Interest       538,700       269,350       269,350       538,700       507,300         Prepayment       -       5,000       -       5,000       -         Total expenditures       1,238,700       274,350       969,350       1,243,700       1,227,300         Excess/(deficiency) of revenues       0ver/(under) expenditures       8,212       706,961       (661,777)       45,184       12,974         Fund balance:       Net increase/(decrease) in fund balance       8,212       706,961       (661,777)       45,184       12,974         Beginning fund balance (unaudited)       666,248       674,558       1,381,519       674,558       719,742       732,716         Use of fund balance       1,203       \$ 1,381,519       \$ 719,742       \$ 719,742       732,716	EXPENDITURES								
Interest         538,700         269,350         269,350         538,700         507,300           Prepayment         -         5,000         -         5,000         -         -         -         -         -         5,000         -	Debt service								
Prepayment Total expenditures         -         5,000         -         5,000         -           Total expenditures         1,238,700         274,350         969,350         1,243,700         1,227,300           Excess/(deficiency) of revenues over/(under) expenditures         8,212         706,961         (661,777)         45,184         12,974           Fund balance: Net increase/(decrease) in fund balance Beginning fund balance (unaudited)         8,212         706,961         (661,777)         45,184         12,974           Ending fund balance (unaudited)         666,248         674,558         1,381,519         674,558         719,742           Ending fund balance (projected)         \$ 674,460         \$ 1,381,519         \$ 719,742         \$ 732,716           Use of fund balance Debt service reserve account balance (required) Interest expense - November 1, 2023         (448,350) (239,250)         (239,250)	Principal	700,000		-		700,000		700,000	720,000
Total expenditures       1,238,700       274,350       969,350       1,243,700       1,227,300         Excess/(deficiency) of revenues over/(under) expenditures       8,212       706,961       (661,777)       45,184       12,974         Fund balance: Net increase/(decrease) in fund balance       8,212       706,961       (661,777)       45,184       12,974         Beginning fund balance (unaudited)       666,248       674,558       1,381,519       674,558       719,742         Ending fund balance (projected)       \$ 674,460       \$ 1,381,519       \$ 719,742       \$ 732,716         Use of fund balance       (equired)       (equired)       (448,350)       (239,250)         Interest expense - November 1, 2023       (239,250)       (239,250)       (239,250)	Interest	538,700		269,350		269,350		538,700	507,300
Excess/(deficiency) of revenues over/(under) expenditures       8,212       706,961       (661,777)       45,184       12,974         Fund balance: Net increase/(decrease) in fund balance       8,212       706,961       (661,777)       45,184       12,974         Beginning fund balance (unaudited)       666,248       674,558       1,381,519       674,558       719,742         Ending fund balance (projected)       \$ 674,460       \$ 1,381,519       \$ 719,742       \$ 719,742         Use of fund balance       Leventer       (448,350)       (448,350)       (239,250)         Interest expense - November 1, 2023       (239,250)       (239,250)       (239,250)	Prepayment	-		5,000		-		5,000	-
over/(under) expenditures         8,212         706,961         (661,777)         45,184         12,974           Fund balance:         Net increase/(decrease) in fund balance         8,212         706,961         (661,777)         45,184         12,974           Beginning fund balance (unaudited)         666,248         674,558         1,381,519         674,558         719,742           Ending fund balance (projected)         \$ 674,460         \$ 1,381,519         \$ 719,742         \$ 732,716           Use of fund balance         (equired)         (equired)         \$ (448,350)         (239,250)           Interest expense - November 1, 2023         (239,250)         (239,250)         (239,250)	Total expenditures	1,238,700		274,350		969,350		1,243,700	1,227,300
over/(under) expenditures         8,212         706,961         (661,777)         45,184         12,974           Fund balance:         Net increase/(decrease) in fund balance         8,212         706,961         (661,777)         45,184         12,974           Beginning fund balance (unaudited)         666,248         674,558         1,381,519         674,558         719,742           Ending fund balance (projected)         \$ 674,460         \$ 1,381,519         \$ 719,742         \$ 732,716           Use of fund balance         (equired)         (equired)         \$ (448,350)         (239,250)           Interest expense - November 1, 2023         (239,250)         (239,250)         (239,250)									
Fund balance: Net increase/(decrease) in fund balance $8,212$ $706,961$ $(661,777)$ $45,184$ $12,974$ Beginning fund balance (unaudited) $666,248$ $674,558$ $1,381,519$ $674,558$ $719,742$ Ending fund balance (projected) $$674,460$ $$1,381,519$ $$719,742$ $$719,742$ $732,716$ Use of fund balanceDebt service reserve account balance (required) $(448,350)$ Interest expense - November 1, 2023 $(239,250)$									
Net increase/(decrease) in fund balance       8,212       706,961       (661,777)       45,184       12,974         Beginning fund balance (unaudited)       666,248       674,558       1,381,519       674,558       719,742         Ending fund balance (projected)       \$ 674,460       \$ 1,381,519       \$ 719,742       \$ 732,716         Use of fund balance         Debt service reserve account balance (required)       (448,350)         Interest expense - November 1, 2023       (239,250)	over/(under) expenditures	8,212		706,961		(661,777)		45,184	12,974
Net increase/(decrease) in fund balance       8,212       706,961       (661,777)       45,184       12,974         Beginning fund balance (unaudited)       666,248       674,558       1,381,519       674,558       719,742         Ending fund balance (projected)       \$ 674,460       \$ 1,381,519       \$ 719,742       \$ 732,716         Use of fund balance         Debt service reserve account balance (required)       (448,350)         Interest expense - November 1, 2023       (239,250)									
Beginning fund balance (unaudited)       666,248       674,558       1,381,519       674,558       719,742         Ending fund balance (projected)       \$ 674,460       \$ 1,381,519       \$ 719,742       \$ 719,742       732,716         Use of fund balance         Debt service reserve account balance (required)       (448,350)         Interest expense - November 1, 2023       (239,250)									
Ending fund balance (projected)\$ 674,460\$ 1,381,519\$ 719,742\$ 719,742732,716Use of fund balanceDebt service reserve account balance (required)(448,350)Interest expense - November 1, 2023(239,250)		,				,			,
Use of fund balanceDebt service reserve account balance (required)Interest expense - November 1, 2023(239,250)									
Debt service reserve account balance (required)(448,350)Interest expense - November 1, 2023(239,250)	Ending fund balance (projected)	\$ 674,460	\$1	,381,519	\$	719,742	\$	719,742	732,716
Debt service reserve account balance (required)(448,350)Interest expense - November 1, 2023(239,250)									
Interest expense - November 1, 2023 (239,250)									
		red)							· ,
Projected fund balance surplus/(deficit) as of September 30, 2023 \$ 45,116									
	Projected fund balance surplus/(deficit) as o	f September 30	), 202	23					\$ 45,116

# Verandah West

Community Development District Series 2013 \$15,920,000

# **Debt Service Schedule**

Date	Principal	Coupon	Interest	Total P+I
11/01/2022	-	-	253,650.00	253,650.00
05/01/2023	720,000.00	4.000%	253,650.00	973,650.00
11/01/2023	-	-	239,250.00	239,250.00
05/01/2024	755,000.00	5.000%	239,250.00	994,250.00
11/01/2024	-	-	220,375.00	220,375.00
05/01/2025	795,000.00	5.000%	220,375.00	1,015,375.00
11/01/2025	-	-	200,500.00	200,500.00
05/01/2026	835,000.00	5.000%	200,500.00	1,035,500.00
11/01/2026	-	-	179,625.00	179,625.00
05/01/2027	880,000.00	5.000%	179,625.00	1,059,625.00
11/01/2027	-	-	157,625.00	157,625.00
05/01/2028	925,000.00	5.000%	157,625.00	1,082,625.00
11/01/2028	-	-	134,500.00	134,500.00
05/01/2029	970,000.00	5.000%	134,500.00	1,104,500.00
11/01/2029	-	-	110,250.00	110,250.00
05/01/2030	1,020,000.00	5.000%	110,250.00	1,130,250.00
11/01/2030	-	-	84,750.00	84,750.00
05/01/2031	1,075,000.00	5.000%	84,750.00	1,159,750.00
11/01/2031	-	-	57,875.00	57,875.00
05/01/2032	1,130,000.00	5.000%	57,875.00	1,187,875.00
11/01/2032	-	-	29,625.00	29,625.00
05/01/2033	1,185,000.00	5.000%	29,625.00	1,214,625.00
Total	\$10,990,000.00	-	\$3,874,500.00	\$14,864,500.00

Verandah East Community Development District Projected Assessments Fiscal Year 2022-2023 2016 Series Bonds

\*\*\*PRELIMINARY\*\*\*

Lee County 14 years remaining

Neighborhoods	Parcel #	# Units	Bond Designation	Debt Service Assessment	O & M Assessment	Total Assessment	Outstanding Principal after 2022-2023 tax payment
Arlington Oaks	119	31	SF 100-1	\$ 3,755.00	\$ 434.91	\$ 4,189.91	\$ 38,422.97
Brantley Oaks	117	23	SF 100-2	3,500.00	434.91	3,934.91	35,808.40
Whispering Oaks	118	31	SF-100-2	3,500.00	434.91	3,934.91	35,808.40
Torey Pines	127S	26	SF-85-1	2,963.00	434.91	3,397.91	30,295.62
Cedar Hammock	124	38	SF 85-2	2,600.00	434.91	3,034.91	26,600.52
Edgewater Trace	127N	23	SF 75	2,662.85	434.91	3,097.76	27,226.67
Palmetto Grove	120	34	SF 70-2	2,000.00	434.91	2,434.91	20,447.30
Sabal Point	121	29	SF 70-3	1,400.00	434.91	1,834.91	14,323.36
Otter Bend	123	45	Villa 60-1	1,600.00	434.91	2,034.91	16,369.55
Citrus Creek	122	30	Villa 60-2	1,300.00	434.91	1,734.91	13,300.17
Woodhaven	126	72	Villa 60-3	2,000.00	434.91	2,434.91	20,447.30
Willow Bend	128	26	SF 50	1,616.00	434.91	2,050.91	16,539.22
Amblewind Cove	132	54	SF 50	1,616.00	434.91	2,050.91	16,539.22
Heritage Preserve	131	108	SF 50	1,616.00	434.91	2,050.91	16,539.22
Magnolia Pointe	129/130	51	SF 50	1,616.00	434.91	2,050.91	16,539.22
Willow Ridge	132	43	SF 50	1,616.00	434.91	2,050.91	16,539.22
Fairway Cove	125	93	SF 50	1,616.00	434.91	2,050.91	16,539.22
'		757		•		•	,

Fiscal Year 2021 - 2022 assessments:					
	SF 100-1	\$ 3,755.00	\$ 233.05	\$ 3,988.05	\$ 40,453.75
	SF 100-2	3,500.00	233.05	\$ 3,733.05	\$ 37,701.00
	SF 85-1	2,963.00	233.05	\$ 3,196.05	\$ 31,896.84
	SF 85-2	2,600.00	233.05	\$ 2,833.05	\$ 28,006.45
	SF 75	2,662.85	233.05	\$ 2,895.90	\$ 28,665.69
	SF 70-2	2,000.00	233.05	\$ 2,233.05	\$ 21,528.01
	SF 70-3	1,400.00	233.05	\$ 1,633.05	\$ 15,080.40
	Villa 60-1	1,600.00	233.05	\$ 1,833.05	\$ 17,234.74
	Villa 60-2	1,300.00	233.05	\$ 1,533.05	\$ 14,003.13
	Villa 60-3	2,000.00	233.05	\$ 2,233.05	\$ 21,528.01
	SF 50	1,616.00	233.05	\$ 1,849.05	\$ 17,413.37

#### Verandah West Community Development District Projected Assessments \*\*\*PRELIMINARY\*\*\* Fiscal Year 2022-2023 2013 Series

Lee County 10 years remaining

	Bond	Do	bt Service		0 & M		Total	I	itstanding Principal r 2022-2023
Neighborhoods	Designation		sessment		essment	As	sessment		x payment
Hammock Creek	River Village	\$	2,245.81	\$	229.20	\$	2,475.01	\$	16,577.10
Oak Bend	River Village		2,245.81		229.20		2,475.01		16,577.10
Sanctuary Pointe	Custom SF 100		2,245.81		229.20		2,475.01		16,577.10
Shadetree Pointe	Custom SF 100		2,245.81		229.20		2,475.01		16,577.10
Mossy Oak	Custom SF 100		2,245.81		229.20		2,475.01		16,577.10
Cypress Marsh	Custom SF 85		1,641.22		229.20		1,870.42		12,114.42
River Point	Custom SF 85		1,641.22		229.20		1,870.42		12,114.42
Winding River West	Production 70-1 (NO BUYDOWN)		1,628.14		229.20		1,857.34		12,480.10
Shady Bend	Production 70-2		1,122.91		229.20		1,352.11		8,288.55
Royal Palm (Lots 1-11, 22-25)	Single Family 65		1,042.70		229.20		1,271.90		7,696.51
Royal Palm (Lots 12-21)	Single Family 50		777.43		229.20		1,006.63		5,738.44
Orange Tree Bend	SF 60/Villa 55		950.17		229.20		1,179.37		7,013.49
Bramble Cove	Villa 50		777.43		229.20		1,006.63		5,738.44
Lakeview	Villa 50		777.43		229.20		1,006.63		5,738.44
Preserves Edge	Villa 50		777.43		229.20		1,006.63		5,738.44
Idlewild	Coach Home - L		580.46		229.20		809.66		4,284.54
Pebblebrook	Coach Home - L		580.46		229.20		809.66		4,284.54
Cottonwood Bend	Town Homes		518.32		229.20		747.52		3,825.86
Fiscal year 2021 - 2022 assessments:	River Village	\$	2,245.81	\$	233.04	¢	2,478.85	¢	17,865.84
FISCAI year 2021 - 2022 assessments.	Custom SF 100	Þ	2,245.81	Þ	233.04	\$ \$	2,478.85	\$	17,865.84
	Custom SF 85		1,641.22		233.04		2,478.85	\$ \$	13,056.21
	Production 70-1		1,628.14		233.04	\$ ¢	1,874.20		,
	Production 70-1 Production 70-2		1,122.91		233.04	\$	,	\$ \$	13,450.33 8,932.92
	Single Family 65		1,122.91		233.04	\$ ¢	1,355.95		8,294.85
	Single Family 55 Single Family 50		777.43		233.04	\$ \$	1,275.74 1,010.47	\$ \$	6,184.56
	Single Farmy 50 SF 60/Villa 55		950.17		233.04		1,010.47	Ъ Ф	,
	Villa 50		950.17 777.43		233.04	\$ \$	1,183.21	\$ \$	7,558.74 6,184.56
	Coach Home - L		777.43 580.46		233.04	≯ \$	1,010.47 813.50		'
	Town Homes		580.46 518.32		233.04 233.04	» \$	751.36	\$ \$	4,617.63 4,123.29

# VERANDAH EAST COMMUNITY DEVELOPMENT DISTRICT



# The News-Press media group

### VERANDAH EAST CDD 2300 GLADES RD #410W BOCA RATON, FL 33431 ATTN DAPHNE GILLYARD

#### STATE OF WISCONSIN COUNTY OF BROWN:

Before the undersigned authority personally appeared said legal clerk, who on oath says that he or she is a Legal Assistant of the News-Press, a daily newspaper published at Fort Myers in Lee County, Florida; that the attached copy of advertisement, being a Legal Ad in the matter of

#### PUBLIC NOTICE

In the Twentieth Judicial Circuit Court was published in said newspaper in the issues of:

#### 7/21/2022; 7/27/2022

Affiant further says that the said News-Press is a paper of general circulation daily in Lee, Charlotte, Collier, Glades and Hendry Counties and published at Fort Myers, in said Lee County, Florida, and that the said newspaper has heretofore been continuously published in said Lee County, Florida each day and has been entered as periodicals matter at the post office in Fort Myers. in said Lee County, Florida, for a period of one year next preceding the first publication of the attached copy of advertisement; and affiant further says that he or she has never paid nor promised any person, firm or corporation any discount, rebate, commission or refund for the purpose of securing this advertisement for publication in the said newspaper.

Sworn to and Subscribed before me this 27th of July, 2022

Legal Clerk Notary Public County of Brown Stake of

My commission expires

Publication Cost: \$2,985.20 Ad No: GCl0915853 Customer No: 900986 PO#: PUBLIC NOTICE THIS IS NOT AN INVOICE

NANCY HEYRMAN Notary Public State of Wisconsin

NOTICE OF PUBLIC HEARING TO CONSIDER THE ADOPTION OF THE FISCAL YEAR 2022/2023 BUDGET; NOTICE OF PUBLIC HEARING TO CONSIDER THE IMPOSITION OF OPERATIONS AND MAINTENANCE SPECIAL ASSESSMENTS, ADOPTION OF AN ASSESSMENT ROLL, AND THE LEVY, COLLECTION, AND ENFORCEMENT OF THE SAME; AND NOTICE OF REGULAR BOARD OF SUPERVISORS' MEETING.

#### Upcoming Public Hearings, and Regular Meeting

The Board of Supervisors ("Board") of the Verandah East Community Development District ("District") will hold the following two public hearings and a regular meeting:

DATE: TIME LOCATION:

1:00 p.m. Verandah Community Association, Inc., 11390 Palm Beach Blvd., First Floor Fort Myers, Florida 33905

Wednesday, August 10, 2022

The first public hearing is being held pursuant to Chapter 190, Florida Statutes, to receive public comment and objections on the District's proposed budget ("Proposed Budget") for the fiscal year beginning October 1, 2022 and ending September 30, 2023 ("Fiscal Year 2022/2023"). The second public hearing is being held pursuant to Chapters 170, 190 and 197, Florida Statutes, to consider the imposition of operations and maintenance special assessments ("O&M Assessments") upon the lands located within the District, to fund the Proposed Budget for Fiscal Year 2022/2023; to consider the adoption of an assessment roll; and, to provide for the levy, collection, and enforcement of assessments. At the conclusion of the hearings, the Board will, by resolution, adopt a budget and levy O&M Assessments as finally approved by the Board. A Board meeting of the District will also be held where the Board may consider any other District business

#### **Description of Assessments**

The District imposes O&M Assessments on benefitted property within the District for the purpose of funding the District's general administrative, operations, and maintenance budget. Pursuant to Section 170.07, Florida Statutes, a description of the services to be funded by the O&M Assessments, and the properties to be impoved and benefitted from the O&M Assessments, are all set forth in the Proposed Budget. A geographic depiction of the property potentially subject to the proposed O&M Assessments, si identified in the map attached hereto. The table below shows the schedule of the proposed O&M Assessments, which are subject to change at the bodget. subject to change at the hearing:

Land Use	Total # of Units / Acres	EAU Factor	Proposed Annual O&M Assessment (including collection costs / early payment discounts)
Single Family	757	1.00	\$434.91

The proposed O&M Assessments as stated include collection costs and/or early payment discounts, which Lee County ("County") may impose on assessments that are collected on the County tax bill. Moreover, pursuant to Section 197.3632(4), Florida Statutes, the lien amount shall serve as the "maximum rate" authorized by law for O&M Assessments, such that no assessment hearing shall be held or notice provided in future years unless the assessments are proposed to be increased or another criterion within Section 197.3632(4), Florida Statutes, is met. Note that the O&M Assessments do not include any debt service assessments previously levied by the District and due to be collected for Fiscal Year 2022/2023.

For Fiscal Year 2022/2023, the District intends to have the County tax collector collect the assessments imposed on certain eveloped property, and will directly collect the assessments imposed on the remaining benefitted property by sending out a bill prior to, or during, November 2022. It is important to pay your assessment because failure to pay will cause a tax certificate to be issued against the property which may result in loss of title, or for direct billed assessments, may result in a foreclosure action, which also may result in a loss of title. The District's decision to collect assessments on the tax roll or by direct billing does not preclude the District from later electing to collect those or other assessments in a different manner at a future time.


#### Additional Provisions

The public hearings and meeting are open to the public and will be conducted in accordance with the provisions of Florida Iaw. A copy of the Proposed Budget, proposed assessment roll, and the agenda for the hearings and meeting may be obtained at the offices of the District Manager, located at Wrathell, Hunt and Associates, LLC, at 2300 Glades Road, Suite 410W. Boca Raton, Florida 33431, Ph: (561) 571-0010 ("District Manager's Office"), during normal business hours. The public hearings and meeting may be continued to a date, time, and place to be specified on the record at the hearings or meeting. There may be occasions when staff or board members may participate by speaker telephone.

Any person requiring special accommodations at this meeting because of a disability or physical impairment should contact the District Manager's Office at least forty-eight (48) hours prior to the meeting. If you are hearing or speech impaired, please contact the Florida Relay Service by dialing 7-1-1, or 1-800-955-8771 (TTY) / 1-800-955-8770 (Voice), for aid in contacting the District Manager's Office.

Please note that all affected property owners have the right to appear and comment at the public hearings and meeting, and may also file written objections with the District Manager's Office within twenty (20) days of issuance of this notice. Each person who decides to appeal any decision made by the Board with respect to any matter considered at the public hearings or meeting is advised that person will need a record of proceedings and that accordingly, the person may need to ensure that a verbatim record of the proceedings is made, including the testimony and evidence upon which such appeal is to be based. If you have any questions, please do not hesitate to contact the District Manager's Office.

District Manager





City of Sanibel is accepting applications for the following positions:

BUILDING INSPECTOR: Inspect plumbing, dechtrat, methanical and other related inspections for building construction. Certification as a Building Inspectar in the State of Florida with 1 and 2 hamily dwelling certification (B) 3 or more state certifications in Building. Plumbing, Electica Methanical and/er Plane Stamming is <u>gravity</u>. Florid artives a license, High Stored Dyoman, and free [2998) resists related instructionation for the Management field. Satiany range is \$60,805 to \$91,207, annuality, based on licensing and experience.

CHEF BUILDING OFFICIAL: Serves as Over Building Official and Department Director response (or the approvision, management and technical direction of ad personnel and achietes of the Building Department. This imply response big posticity is accountable for the proper issuarce of Dubling persons. The managing building and set enspections in accountable the proper issuarce of Dubling persons and entransports. Dubling and set enspections personal and contractive circuity processing. Industry of the proper issuarce and the technology and personal and contractive circuity processing. Industry of the activity of the personal the OLY 5 federal Energiency Management Administration (EMA) flood program. Perform after cubes as regulated or assigned under the administrative direction of the OLY Manage. Bable's discopretion an accedited colyse or unrestry with a many in Engineering. Architecture, Building Construction, or a railate field. License Building construction or the State assigned under the Department of Building Construction, or a railated field. Licenses Building Code Administrator frough the Finistic Department of Building Construction, or a railated field. Licenses Building Code Administrator for specific or United and the CSI management Regulation. The (10) years of progressively responsible experimence in building construction or I range and Regimente REGUIRED. Statery range is \$114,656 to \$111,984 annually, based on licensing, certification and/or experience.

DEPUTY BUILDING OFFICIAL: Responsible for examining plans and specifications for new construction and DEPUTY BUILDING OF HCIAL Response for examining para and specifications to new construction and remoteling of easily platicins. Provide assistance to the public on interpretation and applications of specific building electrical, and mechanical acides and regulations. Two-year degree from and accredited collegt, supplemented by ten (10) years experience inconstruction intelli fold or an equivalent combination of training and experience. Wall fordat Driver 5 Lecence, State of Fronta Building Code Administration, Standard Inspector, and Standard Pans Scammer leteness by the Driver of Success State of Fronta Blegation and FEOURIED. Statary range las 594,328 to 5141,492 annuality. based on licensing, certification and/or experience.

ENGINEERING INTERN: Sorve under the supervision of the Deputy Community Sorverse Director/hole: Wavs. Operators: responsible in technical engineering wavs. The Topherengia and Auto Warks projects. Sorvers as project manage and/or occupier of moderalely official Phate Wavks projects and is responsible for various appects of planning, design, permiting, a diding and contriction services. All engineering wavs is performed under the appectivition and direction of a Professional Engineer registered in the State of Horida. Excluding a control as a concentre of the awards with a may in onix or environmental engineering or table tide; or conscional capitalismo as an engineering intern parsant to Prons Status, and Engineer Intern Testing Certification; or an equivalent combination of expressee and ta an sq. Status range is 557,909 to 586,864 annuality, based on licensing, certification, and/or experience.

ENGINEERING TECHNICIAN: to perform technical engineering work in the office & field in support of engineering projects, propare engineering design skelches, plans & maps, cost estimates and specifications, collaborati and confers with webdyess, contractes, engineers and guide; and provides support to professional engineering staff. Performs as project manager for capital improvement projects and performs other work as requested Bachelor's Degree in Engineering of Engineering Technology, and provides support Engineering professional engineering staff. Performs as project manager for capital improvement projects and performs other work as requested Bachelor's Degree in Engineering of Engineering Technology, as vacance of Storken Degree in Cult Engineering or related field of an equivalent combination of ta ning and esperience. Experience with AuroCAD and GIS or other technical mapping is essential. Salary angle is \$50,024 to \$75,036 annuality, based on Ilcensing, certification, and/or experience.

EXECUTIVE ASSISTANT TO THE CITY MANAGER: Perloms difficult and complex high level socretural administrative and circial duties in support of the City Managet. Addits with the day-to-day general administrative and bunness details of the City Manager 2014 cit, lacel anddad and Mane sperimerice in bacal generance and Special Fvents purmiting, Request an Associativa Degree and Nort (1) years of progressively responsible administrative argentimes. Advanced Microsol Differs und computer sublis are secondia. Starting asiany is 56:25:26:25 to 578,788 annually, based on experience.

FISCAL ASSISTANT: Responsible for performing routine, moderately complex to paraprotectional accounting work reliating to accounts payable functions and outsioner service work involved in processing financia U laracacions as apprinent for various tass, fees, ubity bling, fines, busiesta at recepts, permait and other financia to baseness CV, Requires an Associates dopre or completion of two (2) years of curse work in an accounting, finance or business or a lact circled the work supplemented by a minimum of these (3) years of progressivy in reposite accounting test or fiscal assistant experience, or an equivalent combination of education and espectence. Exceptional computer with while Microsoft Office 2010 Word and Excet required. Salary range is \$45,373 to \$68,060 annually, based on licensing, certification, and/or experience.

LIFEGUARD (Part-time, As-needed): Current Red Cross Lifeguard, CPR and First Aid Certifications REQUIRED. Must be a high school graduate or current High School senior, age 17 or older, Pay rate is \$17.94 per hour.

PERMIT TECHNICIAN: Assists observations and contractors with the processes of application, review and approval to building permits and inspections enforcing compliance with established State, County and City safety coets. Employee is responsible for adminisability/diservation work in relation to regulatory structures, inspection advices, and permiting and Ecensing functions for building construction throughout the City. Requires high Scredo Diplama or (ED. supplemental by three (3) for (w(1) gars progressive) resonable screars/abilicultameter since septence. Vary Public Certification. Salary range is \$39, 195 to \$50,793, based on licensing, certification, and/or environces.

PLANNER: Perform professional planning work in the implementation and enforcement of the Comprehensive Land PLANNER: Perform protessional planning work in the implementation and enforcement of the Comprehensive Loan User Plan. 1 and Providenment Tokica, and relicid development thus: regulations codes, and outhances. A Bachelsin degree from an accordied college or university in thibm and/or Regional Parning, Public Aministration, Architecture, Economics, Georgany, Econopering, Econoportation, Enormentant Management or Studes, stude roades, Provide Economics, Decorgany, Econopering, Econoportation, Enormentant Management or Studes, stude roades, Prover Point a plus, Salary range Is \$57,000 to \$86,864 annuality, based on licensing, certification and/or Experience.

POLICE AIDE (Part-time, As-needed): Primary function is to control pedetricin and vehou/ar traific flow at various assigned intersections and the control of bathic leading in and out of special events. Request standing and walking with repetitive hand and arm movement for extended or continuous periods of time while working in the outco elements. Additional dues as trags are of column assisting with escenting whiles parking enforcement; and entergroups management lunctions. High school diploma or equivalent and valid Flor da driver's license are required. Weekend, evening & holiday work required. Pay Is \$18.84 per hour.

POLICE OFFICER (Certified Outside the State of Florida): MUST be cancerly cettind as a law enforcement officer in another state to quality for this pib class. Is perform a water variety of poice, law enforcement, and investigative distas including the protection of lak and property, crime distiction, ratific enforcement, enorgency management, and out public safety reprosibilities. Candidates must possesse current Law Enforcement Certification in another state, High School Diploma or GED, and ability to obtain a Florida Driver's License within 30 days of employment. Shit, holday and weekens werk required. Starting pay is \$57,909 annually

POLICE OFFICER: I aw enforcement and investigative dutes and either public safety responsibilities. MUST POSESS CURRENT Florida Department of Law Enforcement (FDLE) Certification, high Schoo Dighma of ED and Valid Briad Divers' I cleans or ability to bothan a FL Divers' License within 30 and sensitive Shit hid day and weekend work required. Paid heath and dental insurance for officers, spouse/orgendents. Starting pays 18 557, 900 annually.

Public WORKS DIRECTOR/CITY ENGINEER: Sonis in an executive level position that is responsible to the overall election, administration, and management of the Public Works Organizment which insules Beach & Paris, and Stress J. Dramage. Reservation for administration of the Public Works Organizment which insules Mean and elevels and the second stress of the Public Works Organizment which insules Mean and elevels and the second stress of the Public Works Organizment of the Stress of the elevels of the Stress of the Public Works Organizment of the elevels of the Stress of the Public Works Organizment of the organization of the Public Works Organizment of advisoring the stress of the Stress of the Stress of the public Users of the Stress of the Stress of the Stress of the public Users of the Stress of the Stress of the public Users of the Stress of the Stress of the Stress of the public Users of the Stress of the Stress of the Stress of the public Users of the Stress of the Stress of the public Users of the Stress of the Stress of the public Users of the Stress of the Stress of the public Users of the Stress of the public Users of the Stress of the Stress

RECREATION AIDE (Part-time, As-needed): High school senior or High school graduate, must be age 17 or older. Experience as a you'rit coursefor dis rable, but not required. Starting pay rate is \$15:50 per hour.

RECREATION SERVICES ASSISTANT (Part-time, As-needed): To perform receptonst administrative and dental duces in support of the Recreation Center High school diploma or general excitation degree (KBI) and nex (b) years of organizative (psional dentation administrative exponentic, or an Assocratics Bogree from an accredicat callege or an examplent combinition of ducation and espennee. Pay is \$17.09 per hour.

TRADESWORKER (Full-Time) - Portom a wee range of select and som-skilled work in the construction mandmarker and regard IC by mask stand use pairs municipal belongs, tak filter, regularent and gravids. Skil work assigned notices construk, pairing, submiter, concernitio tange and more exercise. Skield stades escennce preferent fibria over silecters reauries with aking to acquite a Rindig CD, work - Einst the 'o' her and aking ta acquire 50 of 'stade' lyottator' concernition (State). Skield stade weekend schedule. Salary range is \$41,155 to \$61,733 annuality, based on licensing, certification and/or experience

The City of Sanbe offers lat-time emoryees highly competitive senelits inducing health and certal insurance. If earce ADAD muscree, long term dissolvity, retrement pair, betweet compensation pair, vacation, merca, and personal leave 10 pair holicopy, unlimites Sanbei Causeway transporter and Cape Coral bridge folls pair. If applicable, and numerous autorities genetics

Positions are open until filled. Complete job descriptions for advertised positions are available online interested contributive zan ponky at https://www.dovernmendides.com/comercition.het \_FIG12D2DMFAVP













O'MA,LEY \$1,116.00 AD# 5351413 7/27/2022 Ap 533143) 2077029 Retification of Balaon Fest An applicit on has been upomited by Although a state of the state of the state for a new Works's Telecommunications the new Works's Telecommunications for a new Yorks's Telecommunications for a new Yorks's Telecommunications for a new Yorks's Telecommunications the proposed viscourses

 VAM, AND, AND, ANDIE, OT, WOLLAN, EXCAPD OF MERNORS METRIC.
 The Beard of Luper-state (Filesch) of Varian Schements, Dereitigment of Varian Schements, Dereitigment, Dereitin, Dereitigment, Dereitigment, Dereitigment, Dereitigment, De the event of poor visibility or other 👽 Legal Notices 👘 🐼 Legal Notices 👘 💽 Legal Notices

VERANDAH EAST COMMUNITY DEVELOPMENT DISTRICT NOTICE OF PUBLIC HEATING TO CONSIDER THE ADOPTION OF THE FISCAL YEAR X7227252 DUP DUBLIC HEATING TO CONSIDER THE MOPOSITION OF OPERATIONS AND MAINTENANCE SPECIAL ADOPTION OF AN ASSESSMENT ROLL AND THE LEVY COLLECTION, AND ENFORCEMENT OF THE SA OT REGULAT BOATON OF SUPERVISORS MEETING.

COULD DOARD OF SUPERVISOR'S VEETING.
Usccenting builts (Hardings, and Hesukar Meeting
Use Board of Supervisor, "Board") of the Versional Call Community Development Datiest ("Distinct") will hadd the
Control of Supervisor, "Board" (1), 2022
DATE
Verdersan, August 10, 2022
COUNTING Verdersan, August 10, 2022
COUNTING Verdersan, August 10, 2022
COUNTING Verdersan, Commenty Association, Inc.
11300 New Board Bud, "Yes Hoard
Top Counting of Development Datiest 10, 2022
COUNTING
Verdersan, Commenty 10, 2002
COUNTING
Verdersan, County 10, 2002
COUNTING
Verd

- For thypes. Florts 33050 The first podde heaving is being real poyouwh to Dispter 190, Florts Statutes, to receive public convenient and objections on the Distor's proposed budget (Phoposed Budget) for the finally are beinging Cottoer 1, 2023 and endre Statutes 40, 2022 (Final Have 2022/2023) The second public heaving being the physical to Cottoer 10, 1923 and 1916, Finals Statutes, consider the increasion of operations and maintrance special assessments (Cottoer 1, and 2014). Finals and and the Exception of the Phoposed Budget in final final and the Statutes and the Statutes and the Budget I and the Statutes a levy O&M Assessments as finally app consider any other District business

Distribution of Assessments in privated administration of the effect of the propose of the propose of the data of the District privated administration, generators, and mainmannes bedget. Provident Section 120 07, Forthal Sections, a development administration of the data of the




The proposed GAM Assessments as stated include collector costs and/or early payment decounts, which Lee County Thomas proper an assessments has a stated include collector to the GAM to be "Moreover provant to Section 10333126 housing" in the state of the state of the GAM to be a state of the GAM to be an assessment have properties of the assessment have properties to be increased on another contensis with Section 193 GAX(4). Fronta State to be more that the GAM assessment are properties to be increased on another contensis with Section 193 GAX(4). Fronta State to be contended to front 20222023.

ber Aussenreits protocols into Danci and during bei codencial for Pacel Yeau (202020).
bei Priscul War (2020), zhi du chard verinders ta name the course has a conservation through a conservation into and a conservation of the end of

her zum o sona one server ing zwissen og sonaer remoter. Ung person sonaer server ing zwissen og sonaer ingen og besaute of a disably og pyskal ingenieren dvold ostal og sonaer ingenieren og so onder ingenieren og sonaer ingenieren og sonaer ingenieren og sonaer ingenieren og sonaer ingenieren og son onder ingenieren og sonaer ingenieren og sonaer ingenieren og sonaer ingenieren og sonaer ingenieren og son onder ingenieren og sonaer onder ingenieren og sonaer ingenieren og sonaer ingenieren og sonaer ingenieren og sonaer ingenieren og sonaer

nd Malages Unce. Teams note to all affectos property overen have the right to appear and comment all the public hearings and means also devotes that objectos a simple block to assign 4 Shifty work to being 500 days of based or earlier works. Each base that persons the real a rend of or porcentions and taccordeny, the porcent may real earlier works. The simple base that persons the real a rend of or porcentions and taccordeny is beyone may real earlier works that are of of the porcenting is made including the testimory and extence and which appeals to be based. If you ha base, based on the provide the during the based marging of the source of the simple and which appeals to be based. If you ha base, based on the theorem is the based transmission Street.





nearing date The public hearings and meeting are open to the public and will be consult-con accordence with the provisions of flor da law. The public hearings area meeting may be continued to a date, sume, and place to be specified on the excoud at the meeting. There may be occasions when Board Supervisors of per telephone or other electronic means.

Any perion requiring spe-cal accommodations at this meeting because of a diability or physical im-painment should contact the Datrice Manager's Dirtice at least tors-eight (48) hours prior to the meeting. If you are hearing or speech impaired, please along 1-bit, or 1-800-955-8271 (TTV/1-1 800-955-8270 (Voce), for a d in con-tacting the District Manager's Office.

taining the Junion Kanager's Unice. Each periors won derdies to appeal any decision made by the Board with re-user to any mater compared all the distribution of the second of the proceedings and that accordingly, the proceedings and that accordingly, the basim record of the proceedings and derive upon which such appeal is to be based.

Srian Lamb District Manager Run Date: 7/20/2022 & 07/27/2022

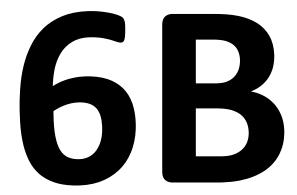
SELL IT BUY IT FIND IT cars vard sales tickets antiques motorcycles computers hoats sports equipment

instruments jewelry furniture auctions collectibles appliances cameras coins

pets

Place your classified ad today.

# VERANDAH EAST COMMUNITY DEVELOPMENT DISTRICT



#### STATE OF FLORIDA COUNTY OF PALM BEACH

#### AFFIDAVIT OF MAILING

)


**BEFORE ME,** the undersigned authority, this day personally appeared Michal Szymonowicz, who by me first being duly sworn and deposed says:

- 1. I am over eighteen (18) years of age and am competent to testify as to the matters contained herein. I have personal knowledge of the matters stated herein.
- 2. I, Michal Szymonowicz, am employed by Wrathell, Hunt and Associates, LLC, and, in the course of that employment, serve as Assessment Roll Coordinator for the Verandah East Community Development District.
- 3. Among other things, my duties include preparing and transmitting correspondence relating to the Verandah East Community Development District.
- 4. I do hereby certify that on July 21, 2022 and in the regular course of business, I caused the letter, in the form attached hereto as Exhibit A, to be sent notifying affected landowners in the Verandah East Community Development District of their rights under Chapters 170, 190 and 197, *Florida Statutes*, with respect to the District's anticipated imposition of assessments.
- 5. I have personal knowledge of having sent the letters to the addressees, and those records are kept in the course of the regular business activity for my office.

#### FURTHER AFFIANT SAYETH NOT.

Michael Sylucrosof z Michael Szymonowicz

**SWORN TO (OR AFFIRMED) AND SUBSCRIBED** before me by means of  $\square$  physical presence or  $\square$  online notarization, this 21<sup>st</sup> day of July, 2022, by Michal Szymonowicz, for Wrathell, Hunt and Associates, LLC, who is  $[\_]$  personally known to me or  $[\_]$  has provided \_\_\_\_\_\_ as identification, and who did \_\_\_/ did not \_\_\_\_ take an oath.



NOTARY PUBLIC

Print Name) Daphne Guyard Notary Public, State of Florida Commission No.: <u>GC327647</u> My Commission Expires: <u>\$20</u>2023

**EXHIBIT A:** Mailed Notice

# EXHIBIT A



# Verandah East Community Development District OFFICE OF THE DISTRICT MANAGER 2300 Glades Road, Suite 410W•Boca Raton, Florida 33431 Phone: (561) 571-0010•Toll-free: (877) 276-0889•Fax: (561) 571-0013

#### THIS IS NOT A BILL - DO NOT PAY

July 21, 2022

#### VIA FIRST CLASS MAIL

NEAL COMMUNITIES OF SOUTHWEST 5800 LAKEWOOD RANCH BLVD N SARASOTA, FL 34240

Parcel ID: See Exhibit B.

RE: Verandah East Community Development District Fiscal Year 2022/2023 Budget and O&M Assessments

Dear Property Owner:

Pursuant to Chapters 190, and 197 *Florida Statutes*, the Verandah East Community Development District ("**District**") will be holding two public hearings and a Board of Supervisors' (**"Board"**) meeting for the purpose of adopting the District's proposed budget (**"Proposed Budget"**) for the fiscal year beginning October 1, 2022 and ending September 30, 2023 (**"Fiscal Year 2022/2023"**) and levying operations and maintenance assessments (**"O&M Assessments**") to fund the Proposed Budget for Fiscal Year 2022/2023, on August 10, 2022, at 1:00 p.m., and at 11390 Palm Beach Boulevard, First Floor, Fort Myers, Florida 33905. The District is a special purpose unit of local government established under Chapter 190, *Florida Statutes*, for the purposes of providing infrastructure and services to your community. The proposed O&M Assessment information for your property is set forth in **Exhibit A.** 

The Proposed Budget reflects the inclusion of funds for perimeter wall and fence maintenance and repair. However, subsequent to the preparation of the Proposed Budget, it has been confirmed that a valid agreement is in force with the Verandah Community Association (the "Association") for maintenance of the perimeter wall and fence. As such, it likely will not be necessary to include the anticipated amount for maintenance and repair in the East CDD final budget.<sup>1</sup> The Proposed Budget and O&M Assessment amounts are disclosed in compliance with Sections 190.008 and 197.3632, Florida Statutes.

The public hearings and meeting are open to the public and will be conducted in accordance with Florida law. A copy of the Proposed Budget and assessment roll, and the agenda, for the hearings and meeting may be obtained by contacting Wrathell, Hunt and Associates, LLC, at 2300 Glades Road, Suite 410W, Boca Raton, Florida 33431, Ph: (561) 571-0010 (**"District Manager's Office"**). The public hearings and meeting may be continued to a date, time, and place to be specified on the record. There may be occasions when staff or board members may participate by speaker telephone. Any person requiring special accommodations because of a disability or physical impairment should contact the District Manager's Office at least forty-eight (48) hours

<sup>&</sup>lt;sup>1</sup> Note, statutorily the District must adopt a proposed budget reflecting the maximum level of assessments collected to support such budget and notice if there is any increase in assessments. Therefore, the proposed budget reflects funds for anticipated wall maintenance in an abundance of caution. This practice will allow the District to avoid collecting an unplanned special assessment at a later time.

prior to the meeting. If you are hearing or speech impaired, please contact the Florida Relay Service by dialing 7-1-1, or 1-800-955-8771 (TTY) / 1-800-955-8770 (Voice), for aid in contacting the District Manager's Office.

Please note that all affected property owners have the right to appear and comment at the public hearings and meeting and may also file written objections with the District Manager's Office within twenty (20) days of issuance of this notice. Each person who decides to appeal any decision made by the Board with respect to any matter considered at the public hearings or meeting is advised that person will need a record of proceedings and that accordingly, the person may need to ensure that a verbatim record of the proceedings is made, including the testimony and evidence upon which such appeal is to be based. If you have any questions, please do not hesitate to contact the District Manager's Office.

Sincerely,

Chuck Adams District Manager

### EXHIBIT A

### Summary of O&M Assessments

- 1. **Proposed Budget / Total Revenue.** For all O&M Assessments levied to fund the Proposed Budget for Fiscal Year 2022/2023, the District expects to collect no more than **\$329,231** in gross revenue.
- 2. Unit of Measurement. The O&M Assessments are allocated on a per acre basis for undeveloped property and on an Equivalent Assessment Unit ("EAU") basis for platted lots. Your property is classified as 145 Single-Family Platted Lots with a total of 145 EAUs.

### 3. Schedule of O&M Assessments:

Land Use	Total # of Units / Acres	EAU Factor	Proposed Annual O&M Assessment (including collection costs / early payment discounts)
Single Family	757	1.00	\$434.91

Note that the O&M Assessments do not include any debt service assessments previously levied by the District and due to be collected for Fiscal Year 2022/2023. Moreover, pursuant to Section 197.3632(4), *Florida Statutes*, the lien amount shall serve as the "maximum rate" authorized by law for operation and maintenance assessments, such that no assessment hearing shall be held or notice provided in future years unless the assessments are proposed to be increased or another criterion within Section 197.3632(4) is met.

## 4. Proposed O&M Assessments for Your Property.

Current Annual O&M	Proposed Annual O&M	Change in
Assessment	Assessment	Annual Dollar
(October 1, 2021 – September	(October 1, 2022 – September	Amount
30, 2022)	30, 2023)	
\$33,790.80	\$63,061.95	\$29,271.15

5. Collection. By operation of law, the District's assessments each year constitute a lien against benefitted property located within the District just as do each year's property taxes. For Fiscal Year 2022/2023, the District intends to have the County Tax Collector collect the assessments imposed on certain developed property and will directly collect the assessments imposed on the remaining benefitted property by sending out a bill prior to, or during, November 2022. For delinquent assessments that were initially directly billed by the District, the District may initiate a foreclosure action or may place the delinquent assessments on the next year's county tax bill. IT IS IMPORTANT TO PAY YOUR ASSESSMENT BECAUSE FAILURE TO PAY WILL CAUSE A TAX CERTIFICATE TO BE ISSUED AGAINST THE PROPERTY WHICH MAY RESULT IN LOSS OF TITLE, OR FOR DIRECT BILLED ASSESSMENTS, MAY RESULT IN A FORECLOSURE ACTION, WHICH ALSO MAY RESULT IN A LOSS OF TITLE. The District's decision to collect assessments on the tax roll or by direct billing does not preclude the District from later electing to collect those or other assessments in a different manner at a future time.

#### Exhibit B Parcel Identification Numbers

29-43-26-L3-07000.0190 29-43-26-L3-07000.0240 29-43-26-L3-43000.0170 29-43-26-L3-43000.0330 28-43-26-L4-44000.0840 28-43-26-L4-44000.0850 28-43-26-L4-44000.0890 28-43-26-L4-44000.0900 28-43-26-L4-44000.0920 28-43-26-L4-44000.0930 28-43-26-L4-44000.0960 28-43-26-L4-44000.0990 28-43-26-L4-44000.1000 28-43-26-L4-44000.1020 28-43-26-L4-44000.1030 28-43-26-L4-44000.1060 28-43-26-L4-44000.1070 28-43-26-L4-44000.1080 28-43-26-L4-44000.1090 28-43-26-L4-44000.1100 28-43-26-L4-44000.1110 28-43-26-L4-44000.1140 29-43-26-L3-44000.0650 29-43-26-L3-44000.0680 29-43-26-L3-46000.1420 29-43-26-L3-46000.1430 29-43-26-L3-46000.1440 29-43-26-L3-46000.1450 29-43-26-L3-46000.1490 29-43-26-L3-46000.1500 29-43-26-L3-46000.1510 29-43-26-L3-46000.1520 29-43-26-L3-46000.1530 29-43-26-L3-46000.1540 29-43-26-L3-46000.1550 29-43-26-L3-46000.1560 29-43-26-L3-46000.1570 29-43-26-L3-46000.1580 29-43-26-L3-46000.1590 29-43-26-L3-46000.1600 29-43-26-L3-46000.1610 29-43-26-L3-46000.1620 29-43-26-L3-46000.1630 29-43-26-L3-46000.1640 29-43-26-L3-46000.1650 29-43-26-L3-46000.1660 29-43-26-L3-46000.1670 29-43-26-L3-46000.1680 29-43-26-L3-46000.1690 29-43-26-L3-46000.1700 29-43-26-L3-46000.1710 29-43-26-L3-46000.1720 29-43-26-L3-46000.2380 29-43-26-L3-46000.2390 29-43-26-L3-46000.2400 29-43-26-L3-46000.2410 29-43-26-L3-46000.2420 29-43-26-L3-46000.2440 29-43-26-L3-46000.2450 29-43-26-L3-46000.2460 29-43-26-L3-46000.2470 29-43-26-L3-46000.2480 29-43-26-L3-46000.2490 29-43-26-L3-47000.1460 29-43-26-L3-47000.1470 29-43-26-L3-47000.1480 29-43-26-L4-46000.1730 29-43-26-L4-46000.1740 29-43-26-L4-46000.1750 29-43-26-L4-46000.1760 29-43-26-L4-46000.1770 29-43-26-L4-46000.1780 29-43-26-L4-46000.1790 29-43-26-L4-46000.1800 29-43-26-L4-46000.2170

29-43-26-L4-46000.1810 29-43-26-L4-46000.2180 29-43-26-L4-46000.1820 29-43-26-L4-46000.2190 29-43-26-L4-46000.1830 29-43-26-L4-46000.2200 29-43-26-L4-46000.1840 29-43-26-L4-46000.2210 29-43-26-L4-46000.1850 29-43-26-L4-46000.2220 29-43-26-L4-46000.1860 29-43-26-L4-46000.1870 29-43-26-L4-46000.1880 29-43-26-L4-46000.1890 29-43-26-L4-46000.1900 29-43-26-L4-46000.1910 29-43-26-L4-46000.1920 29-43-26-L4-46000.1930 29-43-26-L4-46000.1940 29-43-26-L4-46000.1950 29-43-26-L4-46000.1960 29-43-26-L4-46000.1970 29-43-26-L4-46000.1980 29-43-26-L4-46000.1990 29-43-26-L4-46000.2000 29-43-26-L4-46000.2010 29-43-26-L4-46000.2020 29-43-26-L4-46000.2030 29-43-26-L4-46000.2040 29-43-26-L4-46000.2050 29-43-26-L4-46000.2060 29-43-26-L4-46000.2070 29-43-26-L4-46000.2080 29-43-26-L4-46000.2090 29-43-26-L4-46000.2100 29-43-26-L4-46000.2110 29-43-26-L4-46000.2120 29-43-26-L4-46000.2130 29-43-26-L4-46000.2140 29-43-26-L4-46000.2150 29-43-26-L4-46000.2160

29-43-26-L4-46000.2230 29-43-26-L4-46000.2240 29-43-26-L4-46000.2250 29-43-26-L4-46000.2260 29-43-26-L4-46000.2270 29-43-26-L4-46000.2280 29-43-26-L4-46000.2290 29-43-26-L4-46000.2300 29-43-26-L4-46000.2310 29-43-26-L4-46000.2320 29-43-26-L4-46000.2330 29-43-26-L4-46000.2340 29-43-26-L4-46000.2350 29-43-26-L4-46000.2360 29-43-26-L4-46000.2370 29-43-26-L4-46000.2430 29-43-26-L3-45000.2510 29-43-26-L3-45000.2520 29-43-26-L3-45000.2530 29-43-26-L3-45000.2540 29-43-26-L3-45000.2550 29-43-26-L3-45000.2560 29-43-26-L3-45000.2570 29-43-26-L3-45000.2600 29-43-26-L3-45000.2630 29-43-26-L3-45000.2690 29-43-26-L3-45000.2700 29-43-26-L3-45000.2710 29-43-26-L3-45000.2720

# Verandah East Community Development District OFFICE OF THE DISTRICT MANAGER 2300 Glades Road, Suite 410W•Boca Raton, Florida 33431 Phone: (561) 571-0010•Toll-free: (877) 276-0889•Fax: (561) 571-0013

#### THIS IS NOT A BILL - DO NOT PAY

July 21, 2022

#### VIA FIRST CLASS MAIL

ACKLEY HERMAN GEORGE & ACKLEY KAY M 13745 WOODHAVEN CIR FORT MYERS, FL 33905

Parcel ID: 32-43-26-25-00000.0120

RE: Verandah East Community Development District Fiscal Year 2022/2023 Budget and O&M Assessments

Dear Property Owner:

Pursuant to Chapters 190, and 197 *Florida Statutes*, the Verandah East Community Development District ("**District**") will be holding two public hearings and a Board of Supervisors' (**"Board"**) meeting for the purpose of adopting the District's proposed budget (**"Proposed Budget"**) for the fiscal year beginning October 1, 2022 and ending September 30, 2023 (**"Fiscal Year 2022/2023"**) and levying operations and maintenance assessments (**"O&M Assessments**") to fund the Proposed Budget for Fiscal Year 2022/2023, on August 10, 2022, at 1:00 p.m., and at 11390 Palm Beach Boulevard, First Floor, Fort Myers, Florida 33905. The District is a special purpose unit of local government established under Chapter 190, *Florida Statutes*, for the purposes of providing infrastructure and services to your community. The proposed O&M Assessment information for your property is set forth in **Exhibit A.** 

The Proposed Budget reflects the inclusion of funds for perimeter wall and fence maintenance and repair. However, subsequent to the preparation of the Proposed Budget, it has been confirmed that a valid agreement is in force with the Verandah Community Association (the "Association") for maintenance of the perimeter wall and fence. As such, it likely will not be necessary to include the anticipated amount for maintenance and repair in the East CDD final budget.<sup>1</sup> The Proposed Budget and O&M Assessment amounts are disclosed in compliance with Sections 190.008 and 197.3632, Florida Statutes.

The public hearings and meeting are open to the public and will be conducted in accordance with Florida law. A copy of the Proposed Budget and assessment roll, and the agenda, for the hearings and meeting may be obtained by contacting Wrathell, Hunt and Associates, LLC, at 2300 Glades Road, Suite 410W, Boca Raton, Florida 33431, Ph: (561) 571-0010 (**"District Manager's Office"**). The public hearings and meeting may be continued to a date, time, and place to be specified on the record. There may be occasions when staff or board members may participate by speaker telephone. Any person requiring special accommodations because

<sup>&</sup>lt;sup>1</sup> Note, statutorily the District must adopt a proposed budget reflecting the maximum level of assessments collected to support such budget and notice if there is any increase in assessments. Therefore, the proposed budget reflects funds for anticipated wall maintenance in an abundance of caution. This practice will allow the District to avoid collecting an unplanned special assessment at a later time.

of a disability or physical impairment should contact the District Manager's Office at least forty-eight (48) hours prior to the meeting. If you are hearing or speech impaired, please contact the Florida Relay Service by dialing 7-1-1, or 1-800-955-8771 (TTY) / 1-800-955-8770 (Voice), for aid in contacting the District Manager's Office.

Please note that all affected property owners have the right to appear and comment at the public hearings and meeting and may also file written objections with the District Manager's Office within twenty (20) days of issuance of this notice. Each person who decides to appeal any decision made by the Board with respect to any matter considered at the public hearings or meeting is advised that person will need a record of proceedings and that accordingly, the person may need to ensure that a verbatim record of the proceedings is made, including the testimony and evidence upon which such appeal is to be based. If you have any questions, please do not hesitate to contact the District Manager's Office.

Sincerely,

c. Adamir'

Chuck Adams District Manager

# EXHIBIT A

## Summary of O&M Assessments

- 1. **Proposed Budget / Total Revenue.** For all O&M Assessments levied to fund the Proposed Budget for Fiscal Year 2022/2023, the District expects to collect no more than **\$329,231** in gross revenue.
- 2. Unit of Measurement. The O&M Assessments are allocated on a per acre basis for undeveloped property and on an Equivalent Assessment Unit ("EAU") basis for platted lots. Your property is classified as a Single-Family Platted Lot with 1 EAU.

# 3. Schedule of O&M Assessments:

Land Use	Total # of Units / Acres	EAU Factor	Proposed Annual O&M Assessment (including collection costs / early payment discounts)
Single Family	757	1.00	\$434.91

Note that the O&M Assessments do not include any debt service assessments previously levied by the District and due to be collected for Fiscal Year 2022/2023. Moreover, pursuant to Section 197.3632(4), *Florida Statutes*, the lien amount shall serve as the "maximum rate" authorized by law for operation and maintenance assessments, such that no assessment hearing shall be held or notice provided in future years unless the assessments are proposed to be increased or another criterion within Section 197.3632(4) is met.

# 4. Proposed O&M Assessments for Your Property.

Proposed Annual O&M	Change in
Assessment	Annual Dollar
(October 1, 2022 – September	Amount
30, 2023)	
\$434.91	\$201.87
	Assessment (October 1, 2022 – September 30, 2023)

5. Collection. By operation of law, the District's assessments each year constitute a lien against benefitted property located within the District just as do each year's property taxes. For Fiscal Year 2022/2023, the District intends to have the County Tax Collector collect the assessments imposed on certain developed property and will directly collect the assessments imposed on the remaining benefitted property by sending out a bill prior to, or during, November 2022. For delinquent assessments that were initially directly billed by the District, the District may initiate a foreclosure action or may place the delinquent assessments on the next year's county tax bill. IT IS IMPORTANT TO PAY YOUR ASSESSMENT BECAUSE FAILURE TO PAY WILL CAUSE A TAX CERTIFICATE TO BE ISSUED AGAINST THE PROPERTY WHICH MAY RESULT IN LOSS OF TITLE, OR FOR DIRECT BILLED ASSESSMENTS, MAY RESULT IN A FORECLOSURE ACTION, WHICH ALSO MAY RESULT IN A LOSS OF TITLE. The District's decision to collect assessments on the tax roll or by direct billing does not preclude the District from later electing to collect those or other assessments in a different manner at a future time.

124 85 - 800000730         1         BB11 BL00MBL00500 LECES LANCE PROFE DIRTY MINE LASS, M 13112           124 85 - 800000730         1         AMAD MUND Construction SUBTAL LASS, M 13112           124 85 - 800000730         1         AMAD MUND Construction SUBTAL LASS, M 13112           124 85 - 800000730         1         AMAD MUND Construction SUBTAL LASS, M 13112           124 85 - 800000730         1         AMAD MUND Construction SUBTAL LASS, M 13112           124 85 - 800000730         1         AMAD MUND Construction SUBTAL LASS, M 13112           124 85 - 800000730         1         AMAD MUND Construction SUBTAL LASS, M 13112           124 85 - 800000730         1         AMAD MUND Construction SUBTAL LASS, M 13112           124 85 - 800000730         1         AMAD MUND Construction SUBTAL LASS, M 13112           124 85 - 800000730         1         AMID MUND CONSTRUCTION SUBTAL LASS, M 13112           124 85 - 800000730         1         AMID MUND CONSTRUCTION SUBTAL LASS, M 13112           124 85 - 800000730         1         AMID MUND MUND CONSTRUCTION SUBTAL LASS, M 13112           124 85 - 8000007007         1         AMID MUND MUND CONSTRUCTION SUBTAL LASS, M 13112           124 85 - 8000007007         1         AMID MUND MUND CONSTRUCTION SUBTAL LASS, M 13112           124 85 - 8000007007         1         AMID MUND MUND CONSTRUCTION SUBTAL LASS, M	Strap	ERU's	Owner
12-43-264 000000000         1         ACEMINANI MULLIPON SUBJECTION OF 4322           24-43-264 00000000         1         ACEMINANI MULLIPON SUBJECTION OF 4023           24-43-264 00000000         1         ACEMINANI MULLIPON SUBJECTION OF 4023           24-43-264 00000000         1         ACEMINANI ALE		-	
1243-25.00000.0000         1         ALCLIPTIONING ALCOUNT MATURAL STANSIG           243-25.15.00000.0000         1         ALCLIPTIONING ALCOUNT MATURAL STANSIG           243-25.15.00000.0000         1         ALCRIPTIONING ALCOUNT MATURAL STANSIG           243-25.15.00000.0000         1         ALTRIPTIONING ALCOUNT MATURAL STANSIG           243-25.15.00000.0000         1         ALT	32-43-26-16-0000C.0270	1	ABRAHAM DAVID C & AMY5250 BIRCH BARK DRHOFFMAN ESTATES, IL 60192
24-24 24-24         A MICH DITUS ALMAGE ADMARCENT ULLEW INC. CLOCH TWEES, FLEEDS           24-24 24-24         CLEADORD CLEADORD CLEADORD CLEADORD CLEADORD ALMAN NO. CLEADORD	32-43-26-24-00000.0600		
2-43-2-1-0000000         1         ALTRAMER & ALTRAMER & ALTRAMER & ALTRAMER & ALTRAME RUNDE ONE WARPED THMES, FL3955           2-43-2-1-00000000         1         ALTRAME & STEPHANE & STEPHANE ALTRAME CONSTRUCT MARES, FL3955           2-43-2-1-00000000         1         ALTRAME & STEPHANE & ALTRAME & STEPHANE ALTRAME CONSTRUCT MARES, FL3955           2-44-2-1-000000000         1         ANDERSIN GOODE & ANDERSIN GOODE FLAND & ANDERSIN FLAND & ANDER			
12-12-56-6000.02.00         1         ALIQUE REDUCTO A E UNICES CARREND VIELAGE DIRE FLAGGADA CUT EL LAE, DIRES LES SUBMITAL           12-24-26-12-0000.02.00         1         ALIDA VIELA DIR LA ES LOBIN MANA CUT VIELA EL LOBIN MANA			
32-43-52.2000.00         1         ALISN MARE & STEMMER 13550 TOMEY WARTON TAKES, 1.3305           32-43-55.0000.00         1         ALISN MARE & STEMMER 13550 TOMEY WARTON TAKES, 1.3305           32-43-55.0000.00         1         ALISN MARE & STEMMER 13550 TOMEY WARTON TAKES, 1.3305           32-43-55.0000.000         1         ALISN MARE & STEMMER 13550 TOMEY WARTON TAKES, 1.3305           32-43-55.0000.000         1         ALISN MARE & STEMMER 13550 TOMEY WARTON TAKES, 1.3305           32-43-55.0000.000         1         ALISN MARE & STEMMER 13550 TOMEY WARTON TAKES, 1.3305           32-43-55.0000.0000         1         ALISN MARE & STEMMER 13550 TOMEY WARTON TAKES, 1.3305           32-43-55.0000.0000         1         ALISN MARE & STEMMER 14550 TOMEY WARTON TAKES, 1.3305           32-43-55.0000.0000         1         ALISN MARE & STEMMER 14550 TOMEY WARTON TAKES, 1.3305           32-43-55.0000.0000         1         ALISN MARE & STEMMER ALISN MARE TAKES, 1.3305           32-43-55.0000.0000         1         ALISN MARE & STEMMER ALISN MARE TAKES, 1.3305           32-43-55.0000.0000         1         ALISN MARE TAKES, TAKES, NARE MARE TAKES, 1.3305           32-43-55.00000.000         1         ALISN MARE TAKES, TAKES, NARE MARE TAKES,			
21-24-264000.0001ALLEM FETRO JIK & GARCELASI CLOOM HAMMOCK VETYORT MERS, FL390521-34-361-6000.0001ADDRESS MORE LOW IS AN URSEN CARC ANN BIS OTTER MED CINCEM MERS, FL390521-34-361-6000.0001ADDRESS MORE LOW IS AN URSEN CARC ANN BIS OTTER MED CINCEM MERS, FL390521-34-361-6000.0001ADDRESS MORE LOW IS AN URSEN CARC ANN BIS OTTER MED CINCEM MERS, FL390521-34-361-6000.0001ADDRESS MORE LOW IS AN URSEN CARC ANN BIS OTTER MED CINCEM MERS, FL390521-34-361-6000.0001ADDRESS MORE TI DE LOW IS AND HIS IS CONCERTRE MED CINCEM MERS, FL390521-34-361-4000.0001ADDRESS MORE TI DE LOW AND HIS IS CONCERTRE MED CINCEM MERS, FL390521-34-361-4000.0001ADDRESS MORE TI DE LOW AND HIS IS CONCERTRE MED CINCEM MERS, FL390521-34-361-4000.00051ADDRESS MORE TI DE LOW AND HIS IS CONCERTRE MERS, FL390521-34-361-4000.00051ADDRESS MORE TI DE LOW AND HIS IS CONCERTRE FLA900.000721-34-361-4000.00051ADDRESS MORE TI DE LOW AND HIS IS CONCERTRE FLA900.000721-34-361-4000.00051ADDRESS MORE TI DE LOW AND HIS IS CONCERTRE FLA900.000721-34-361-4000.00051ADDRESS MORE TI DE LOW AND HIS IS CONCERTRE FLA900.000721-34-361-4000.00051ADDRESS MORE MARKEN LOW AND HIS IS CONCERTRE FLA900.000721-34-361-4000.00051MORE MERS HIS IS AND HIS IS CONCERTRE FLA900.000021-34-361-4000.000071MORE MERS HIS IS AND HIS IS CONCERTRE FLA900.000021-34-361-4000.000071MORE MERS HIS IS AND HIS IS CONCERTRE FLA900.000021-34-361-4000.000071MORE MERS HIS IS A			
IP-45-64AND E MODES HURT - MICHAEL RUWN FERDICIDAD WINNER REGISTOR WINNER, RE 380524-45-64ADDRESS CORE CORE NOR A ADDRESS NUCLEAR CONNEL CITERE THERE, RE 380524-45-64ADDRESS CORE CORE NOR A ADDRESS NUCLEAR CORE CURVENT WINS, RE 380524-45-64ADDRESS CORE CORE NOR ADDRESS NUCLEAR CORE CURVENT WINS, RE 380524-45-64ADDRESS CORE CORE NOR ADDRESS NUCLEAR CORE CURVENT WINS, RE 380524-45-64ADDRESS CORE CORE NOR ADDRESS NUCLEAR CORE NOR ADDRE			
Pi-4-59         AMORESA CONCE CAND & AMORESA CARD, AMAND OTTHE READ CONCE WERS, FL3905           Pi-4-59         AMORESA MULLYSAG CONCE MERCE WERS, FL3905           Pi-4-50         AMORESA MULLYSAG CONCE MERCE WERS, FL3905           Pi-4-50         AMORESA MULLYSAG AMORESA MULLYSAG MULLYSAG AMORESA MULLYSAG           Pi-4-50         AMORESA MULLYSAG AMORESA MULLYSAG AMULLYSAG AMULLYSAG AMULLYSAG MULLYSAG           Pi-4-50         AMORESA MULLYSAG AMULLYSAG AMULLYSAG AMULLYSAG AMULLYSAG AMULLYSAG           Pi-4-50         AMORESA MULLYSAG AMULLYSAG AMULL			
p1-4-2-4-00000.01701Althour Make ALDRA FARAWAY COVE CTORT MERS, FL390521-4-2-4-00000.0101Alkeona KUL VAGAONA KUL VAG			
12.43-26.23         AAAOON ANU, VS400 DIRNO DROCHETE, M. 4305           24.43-26.23         AAROSTIN INSUSSIO INCETO GOND PORT MISES, 13305           24.43-26.24.2000,0000         AAROSTIN INSUSSIO INCETO GOND PORT MISES, 13305           24.43-26.24.2000,0000         AAROSTIN INSUSSIO INCETO GOND PORT MISES, 13305           24.43-26.24.2000,0000         AAROSTIN INSUSSIO INCETO MISES           24.43-26.24.2000,0000         AAROSTIN INSUSSIO INCETO MISES           24.43-26.24.2000,0000         AROSTIN INSUSSIO INCETO MISES           24.43-26.24.4300,0020         AROSTIN INSUSSIO INCETO MISES           24.43-26.24.4300,0030         AROSTIN INSUSSIO INCETO MISES           24.43-26.44.000,0030         AROSTIN INSUSSIO INCETO MISES			
1244261200000120         1         ARBSTER INSULSSIGE INJUSTICE GROUP EN PERT INSULSSI DUCTION TOTAL REIN GROUP INVERS, FL3300           12442612410000200         1         ARBORD DOWN IN LIG SAUKS TOTAL REIN GROUP IN LIG			
19.45-05.0000.0007         1         ARRESTIN ROALD B & GUIS STRENG ALLS SARRESTIN TRUSTEDIO UTTER HEND CHEOTE YMERS, PL3905           29.45-26.14.0000.0100         1         ARRESTIN ROALD B & GUIS STRENG ALLS SARRESTIN TRUSTEDIO UTTER HEND CHEOTE YMERS, PL3905           29.45-26.14.0000.0100         1         ARRESTIN ROALD B & GUIS SARRESTIN TRUSTEDIO UTTER HEND CHEOTE YMERS, PL3905           29.45-26.14.0000.0100         1         ARRESTIN ROALD B & GUIS SARRESTIN ROALD B & GUIS SARRESTIN RUSTEDIO UTTER HEND CHEOTE YMERS, PL3905           29.45-26.14.0000.0100         1         ARRESTIN ROALD B & GUIS STRENG YMER I RUSTEDIO UTTER HEND CHEOTE YMERS, PL3905           29.45-26.14.0000.0200         1         ARRESTIN RUSKED & GUIS SARRESTIN RUSKED SARREST			
2+3-51-41000.2320         1         AMARO DIEME T & BLEMA ARDERET HARDINGS DIECA DEL MAR DE 13800 CANTON, L.121333           2+3-52-51-4000.2330         1         ARTON DIEM ALS A DLE AFGRO MONTELE REDROCIVILE RED 20051           2+3-52-51-4000.2330         1         ARTON DIEM ALS ADLE AFGRO MONTELE REDROCIVILE RED 20051           2+3-51-4100.2330         1         ARTON DIEM ALS OF RED ARDER CONTELES TOUTITALISED, RED 20051           2+3-51-4100.2330         1         ARTON DIEM ALS OF RED ARDER CONTELES TOUTITALISED, RED 20051           2+3-52-41-500.0310         1         BARCON FINANCIAL CONTERS CONTELES TOUTITALISED, RED 20051           2+3-52-41-500.0310         1         BARCON FINANCIAL CONTERS CONTELES TOUTITALISED, RED 20051           2+3-52-42-500.0010         1         BARCON FINANCIAL CONTERS CONTELES TOUTITALISED, RED 20051           2+3-52-400.00100         1         BARCON FINANCIAL CONTERS CONTELES TOUTITALISED AND FINANCIAL CONTERES			
1943-61-40008.000         1         ARRON CHAR A RE DAE RADOS NOTPELEE REDOS VALUE, MO 2053           2943-61-43000.015         1         ARTAN YULLAD & ALTANA (THURLE LEEN273 AMELEWIND ONTOT MYES, FL 3305           2943-61-43000.015         1         ARADA MILES ALUE LOVEZT LAMELEWIND ONTOT MYES, FL 3305           2943-61-43000.015         1         ARADA MILES ALUE LOVEZT LAMELEWIND ONTOT MYES, FL 3305           2943-61-43000.015         1         BACHAN DO TERE INFORMATION DETAILS ALUE LOVEZT LAMELEWIND ONTOT MYES, FL 3305           2943-61-43000.015         1         BACHAN MADA DO TERE INFORMATION DETAILS ALUE LOVEZT LAMELEWIND ONTOT MYES, FL 3305           2943-62-4000.015         1         BACHAN MADA N & LEUST ADS ALUE MADELYND ONTOT MYES, FL 3305           2943-62-4000.015         1         BACHAN MADA N & BACHAN THURS TAUGS ADAM N & LUCADAS SECANAN THURT 2335           2943-62-4000.015         1         BACHY LEVY Y THURS SIGNAL CHAN THURS ALUE ADA N & LUCADAS SECANAN THURT 2335           2943-62-4000.015         1         BACHY LEVY Y THURS SIGNAL CHAN THURS ALUE ADA N & LUCADAS SECANAN THURT 2335           2943-62-4000.016         1         BACHY THURS Y THURS SIGNAL CHAN THURS ALUE ADA N & LUCADAS ALUE ADA N & LUCADAS           2943-62-4000.016         1         BACHY THURS Y THURS SIGNAL CHAN THURS ALUE ADA N & LUCADAS           2943-62-4000.016         1         BACHY THURS Y THURS SIGNAL CHAN THURS ALUE ADA N & LUCADAS ALUE ADA N & LUCAD			
24-36-14-000.0320         1         ARTAINA WILLIAN D. & ARTAINA C. WITH & D.ELENDSYS AMELENIND DRFOT WITES, F. 13905           24-36-14-000.0020         1         ANADIN RES. LIN CONSTITUTION DRFOT WITES, F. 13905           24-36-14-000.0020         1         ANALDING STUAL LIN CONSTITUTION DRFOT WITES, F. 13905           24-36-14-000.0020         1         ANALDING STUAL LIN CONSTITUTION DRFOT WITES, F. 13905           24-36-14-000.0020         1         BACHING STUAL LIN CONSTITUTION DRFOT WITES, F. 13905           24-36-14-000.00200         1         BACHING STUAL LIN CONSTITUTION DRFOT WITES, F. 13905           24-36-14-000.00200         1         BACHING STUAL LIN CONSTITUTION DRFOT WITES, F. 13905           24-36-14-000.00500         1         BACHING STUAL LIN CONSTITUTION DRFOT WITES, F. 13905           24-36-14-000.00500         1         BACHING STUAL LIN CONSTITUTION DRFOT WITES, F. 13905           24-36-14-000.00500         1         BACHING STUAL LIN CONSTITUTION DRFOT WITES, F. 13905           24-36-14-000.00500         1         BACHING STUAL LIN CONSTITUTION DRFOT WITES, F. 13905           24-36-14-000.00500         1         BACHING STUAL LIN CONSTITUTION DRFOT WITES, F. 13905           24-36-14-000.00500         1         BACHING STUAL LIN CONSTITUTION DRFOT WITES, F. 13905           24-36-14-000.00500         1         BACHING STUAL LIN CONSTITUTION DRFOT WITES, F. 13905			
943-261-4000.0450         1         AMSM NUEL 8, UILE LOYSPI AMELAWIND DEROFT MYER, FL3905           943-261-4000.0250         1         AUSTIN GENERATION ELECTRATIC CURRENT LOYAND, ON LOY LC LCAMAN           943-261-4000.0250         1         ALBCOC HOUND THERE HOUND DEFORT MYERS, FL3905           943-261-4000.0210         1         BLAGOC HOUND THERE HOUND DEFORT MYERS, FL3905           943-261-4000.0110         1         BLAGOC HOUND DEFORT MYERS, FL3905           943-261-4000.0110         1         BLADOC HOUND DEFORT MYERS, FL3905           943-261-4000.0110         1         BLADOC HOUND HERE AMELIC ALS STATE AND DEFORT MYERS, FL3905           943-261-4000.0110         1         BLADOC HOUND HERE AMELIC ALS STATE AND DEFORT MYERS, FL3905           943-261-4000.0110         1         BLADON HERE ALS OF AND PEROT MYERS, FL3905           943-261-4000.0110         1         BLADON HERE ALS OF AND AND AND AND HERE ALS OF AND AND AND AND AND HERE ALS OF AND AND AND AND AND HERE ALS OF AND AND AND AND AND AND HERE ALS OF AND AND AND AND AND HERE ALS OF AND			
943-61-43000 0000         1         AKER, DOT NUM ROBERT & DEEDORATIC CLEPCRET COURTALEDDR, ON INC ELCAMADA           943-61-61-40000 0000         1         BACCOX HOWADO TERGA ANIL SUB ROBEN DEGRAVATE TALED BORT MYERS, FL33005           943-61-61-40000 0000         1         BACCHMAN ROMEN DE ALECLEY TARSES ROBENNET TALED BORT MYERS, FL33005           943-61-61-40000 0010         1         BACHMAN ROMEN VERS, FL33005 AMELINIKO DERIFECTAL TALED ANIL VERS, FL33005           943-61-61-40000 0010         1         BALLEY LINE WERD LINE MASS AMELINIKO DERIFECTAL SUB SUB			
943-561-45000         1         ALREOD STUART FEARURU A AREROD THERES AUNUA SIGNE DECEMATE TACE DRIFT IN VERS, FL 3305           943-561-60000         1         BABCCK FUNDA DRIFT OF HUMBA DRIFCCT MURS, FL 3305           943-561-60000         1         BALCH AND BALCK MA LISTY ASDE AMLER WIND DRIFT MURS, FL 3305           943-561-60000         1         BALCH AND MA DR AACHAMAND RICK AN STREAM MA BALCH THURS SITE AND AND MA DL CH AND STREAM MA BALCH AND STREAM MA BALCH THURS SITE AND STREAM AN			
19-13-26-26-00000.0000         1         BACCCX HOURARD D TROPH HOUVARD D BACCCX TRUETS 7424 MONREPONL 10.4 8434 <sup>2</sup> 19-23-26-14-30000.0010         1         BACHMANN RULE NA LISEX PASS MARELINKIN DERVIN MERS, FL 3305           19-23-26-20000.0010         1         BACHMANN RULE NA LISEX PASS MARELINKIN DERVIN MERS, FL 3305           19-23-26-20000.0010         1         BARN LISEN RULE TRUETS 300 BALLET A00 BALLET TRUETS 300 BALLET A00 BALLET 300 BALLET A00 BALLET A00 BALLET 300 BALLET A00 BALLET 300 BALLET A00 BALLET A000 BALLET A000 BALLET A00 BALLET A00 BALLET A00 BALLET A00 BALLET			
29-36-21-2000.0310         1         MACHAAN BRUCK MA LISELY A298 AMBELWIND DRIFORT MYERS, FL3305           29-43-26-24-0000.0050         1         MACHAAN BRUCK MA LISELY A298 AMBELWIND DRIFORT MYERS, FL3305           29-43-26-40000.0070         1         MADRU FLWINS WI TRIFOR LIWUS WI BALLEY TRUTSJ300 BRATTLEY ONS DRIFORT MYERS, FL3305           29-43-26-14-0000.0030         1         MADRU FLYRY KINACYLS305 DRIFTLEY AND KYLS305 DRIFTLEY			
12-43-26-200000.0010         ID         BALCHYMAN ADMA IV & BACHMANN LUCHOAS THEOR ADM IV & LUCHOAS BACHMANN TUSTS221217 JARWAY COVE CTEORT MYERS, FL33005           12-43-26-200000.0017         ID         BALDY LEFERTY & NANCH1350 SABAL POINT DEFORT MYERS, FL33005           12-43-26-200000.0017         ID         BARNIN LEFERTY & NANCH1350 SABAL POINT DEFORT MYERS, FL33005           12-43-26-200000.0010         ID         BARNIN LEFERTY & NANCH1350 SABAL POINT DEFORT MYERS, FL33005           12-43-26-200000.0010         ID         BARNIN LEFERTY & NANCH1350 SABAL POINT DEFORT MYERS, FL33005           12-43-26-200000.0010         ID         BARNINE STANDE TANKE THEORY MARKES FLAST           12-43-26-200000.0010         ID         BARNINE STANDE TANKE THEORY MARKES FLAST           12-43-26-200000.0010         ID         BARNINE STANDE TANKE THEORY MARKES FLAST           12-43-26-200000.0010         ID         BARNINE STANDE TANKEN THEORY MARKES FLAST           12-43-26-200000.0010         ID         BARNINE STANDEST CHARMIN THEORY MARKES FLAST           12-43-26-200000.0010         ID         BARNING MARKEN FLAST MARKEN MARKEN HARMIN THEORY MARKES, FLAST           12-43-26-200000.0010         ID         BARNING MARKEN FLAST MARKEN HARMIN THEORY MARKEN FLAST           12-43-26-200000.0010         ID         BARNING MARKEN FLAST MARKEN HARMIN THEORY MARKEN FLAST           12-43-26-200000.0100         ID         BE			
1243-66-00008.0050         1         BARCY LEWS W TERO LEWS W BALEYT DUST300 BRANTEY OAKS DROTT MYEES, FL3305           1243-66-0000.0150         1         BARON TERY & NANCT3302 BRANTEY OAKS DROTT WYEES, FL3305           1243-66-0000.0040         1         BARONET THEY & NANCT3302 BROTTEY THEYS, FL3305           1243-66-0000.0040         1         BARONET MICHAEL (DRY & BARONET JANEC TERO R MICHAEL (DRY + JANE BARONET TANES, FL3305           1243-66-0000.0040         1         BARNINGER MANES 4         ALMEN TANE BARONET ANALE CHEV R MICHAEL (DRY + JANE BARONET TANES, FL3305           1243-66-0000.0040         1         BARNINGER MANES 4         ALMEN MARES (CHEVIT TANES, FL3305           1243-66-0000.0040         1         BARTINGER MANES 4         ALMEN MARES (CHEVIT TANES, FL3305           1243-66-0000.0040         1         BARTINGER MANES 4         ALMEN MARES (CHEVIT TANES, FL3305           1243-66-0000.0150         1         BARTINGER MANES (CHEVIT TANES, FL3305           1243-66-0000.0160         1         BERCH DANN M TERO BARIN MARES (CHEVIT TANES, FL3305           1243-66-0000.0160         1         BERCH DANN M TERO BARIN MARES (CHEVIT TANES, FL3305           1243-66-0000.0160         1         BERCH DANN M TERO BARIN MARES (CHEVIT TANES, FL3305           1243-66-0000.0160         1         BERCH DANN M TERO BARIN MARES (CHEVIT TANES, FL3305           1243-66-00000.0160			
1243-62-000003051BARDIN JEFFEY & MANCY 330 SOAR, DUNT OR FORT MYERS, F. 330051243-62-0000030501BARDINE STEPHANE & GRACE MAYD BRATLEY OAKS DRFORT MYERS, F. 330051243-62-0000004001BARDINE STEPHANE & GRACE MAYD BRATLEY OAKS DRFORT MYERS, F. 330051243-62-00000004001BARDINE MICHAEL OVER & BARDINE JAVE CTROM KONCARL JOY N. MRE BARDNET TRUST JS212 FAIRWAY COVE CTFORT MYERS, F. 330051243-62-00000004001BARRIN MIGHED N. BOGUELH, ON NIH JUSCANDA1243-62-0000004001BARRING MIGHED N. BOGUELH, ON NIH JUSCANDA1243-62-0000004001BARTINGSKI CMHAIL S & BARTINGSKI CMHAIL TRUGT BARTNESS I MANUT TRUST JS3051243-62-0000004001BARTING MARKIS H «LARIN MOBIO CTTRE MIRKS, F. 133051243-62-0000004001BARTNE CAMERON DAWA & BARRIN BATURI STAVIC GRFORT MIRES, F. 133051243-62-0000004001BARTNE CAMERON DAWA & BARRIN BATURI USTRY UNCOMAVER CHFORT MIRES, F. 133051243-62-0000004001BARTNE CAMERON DAWA & BARRIN BARD OUTOTT MIRES, F. 133051243-62-0000004001BERCHT PANCES MARKIN STAVIC GRFORT MIRES, F. 133051243-62-0000004001BERCHT ROBERT STRICT MARKIN STAVIC GRFORT MIRES, F. 13305 <td></td> <td></td> <td></td>			
1243-26-3         Autome STEPHAN & GANCE MAYD BRANTLEY DAKS DRFORT MYERS, FL 3305           1243-26-4         BARDONE TRIVIALES LOYS & BRANDET JANC ETROR MICHELE, DUYN JANE BARONET TRUSTIZISIZ FAIRWAY COYE CTORT MYERS, FL 3305           1243-26-4         BARR LYNNEBO WIRBLEDON ROGUELHY, ON NIT JUSCAMADA           1243-26-5         BARR LYNNEBO WIRBLEDON ROGUELHY, ON NIT JUSCAMADA           1243-26-5         BARR LYNNEBO WIRBLEDON ROGUELHY, ON NIT JUSCAMADA           1243-26-5         BARTIKOSKI MICHAEL S& BARTIKOSKI CUTHIN TRFOR BARTIKOSKI FAMULT KURST, FL 3305           1243-26-5         BARTIKOSKI MICHAEL S& BARTIKOSKI CUTHIN TRFOR BARTIKOSKI FAMULT KURST, FL 3305           1243-26-5         BARTIKOSKI MICHAEL S& BARTIKOSKI CUTHIN TRFOR BARTIKOSKI FAMULT KURST, FL 3305           1243-26-5         BARTIKOSKI MICHAEL S& BARTIKOSKI CUTHIN TRFOR BARTIKOSKI FAMULT KURST, FL 3305           1243-26-5         BARTIKOSKI MICHAEL S& BARTIKOSKI FAMULT KURST, FL 3305           1243-26-5         BARTIKOSKI MICHAEL CORR FAMULT MAS BARTIKOSKI FAMULT KURST, FL 3305           1243-26-5         BEACH FRANCES MARINI KORD KURST KURST, FL 3305           1243-26-5         BEACH FRANCES MARINI KORD KIR FERR TS MARINI KURST, FL 3305           1243-26-5         BERNORDONO         BERNORDON KURST KIR CURDIT KURST, FL 3305           1243-26-5         BERNORDONO         BERNORDON KURST KIR CURDIT KURST, FL 3305           1243-26-5         BERNORDONOLONO         BE		1	
1243-26 4000000000         1         BARONET MICHAEL JORY & BARONET, MARC TROPA MICHAEL JORY - IANE BARONET TRUSTIZED 2 FARWAY COVE CTFORT MYERS, FL33005           1243-26 4000000000         1         BARRINGERI JANES DI KABEGON MOGUELH, ON INT TAJOCANADA           1243-26 4000000000         1         BARRINGERI JANES DI KABEGON TROPA BENO CIFFOR TATROR BATTIGON MINIT TRUSTIZED 2 FARWAY COVE CTFORT MYERS, FL33005           1243-26 4000000400         1         BATEMAN LEO M TROR LEO M ATTEROR BATTIGON MINIT TRUSTIZED VACION MOCON HAVEN CIFFORT MYERS, FL33005           1243-26 4000000400         1         BATEMAN LEO M TROR LEO M ATTEROR BATTIGON VACION EXPONTEMENTE, FL33005           1243-26 4000000400         1         BARONET MICHAEL SAUDOCAVITO TO MINIT TROR BATTIGON VACION EXPONTEMES, FL33005           1243-26 4000000000         1         BECKER DAWIN M TROR DAWIN M ECCKER TRUSTIZIS VOODIAVEN OLINE MINI BASIC           1243-26 4000000000         1         BECKER DAWIN M TROR DAWIN M ECCKER TRUSTIZIS VOODIAVEN DAVIG MINI BASIC           1243-26 4000000000         1         BECKER DAWIN M TROR DAWIN M ECCKER TRUSTIZIS VODIAVEN DAVIG DAVIG VACIONET MINIS FL33005           1243-26 4000000000         1         BECKER DAWIN M TROR DAWIN M ECCKER TRUSTIZIS VODIAVEN DAVIG VACIONET MINIS FL33005           1243-26 4000000000         1         BECKER DAWIN M TROR DAWIN M ECCKER TRUSTIZIS VODIAVEN DAVIG VACIONET MINIS FL33005           1243-26 4000000000         1         BEHAN WILLIAM N ELEM TROR BELANDA	32-43-26-25-00000.0350	1	BARIN LEVENTW5552 HOELZEL WAYAPPLETON, WI 54915
1243-26-2400000.0800         1         BARR LINNEEGU WINGLEDON N DIGULEPL, ON NIH 7U2GAAADA           1243-26-250000.0400         1         BARTINGSH MICHAELS & BARTINGS IN MICHAELS & BARTINGSKI FAMILTS 13813 WOODHAVEN CIRFORT MYERS, FL 33005           1243-26-250000.0400         1         BATTINGSH MICHAELS & BARTINGS IN KILTS 4301 BRANTLEY ONAS DBFORT MYERS, FL 33005           1243-26-250000.0400         1         BATTING CAMELGO M BATTAM TITY 3401 BRANTLEY ONAS DBFORT MYERS, FL 33005           1243-26-250000.0400         1         BATTING CAMELGO M BATTAM TITY 3401 BRANTLEY ONAS DBFORT MYERS, FL 33005           1243-26-250000.0000         1         BEACH FRANCES MARILY 3202 OTTER BEND CIRFORT MYERS, FL 33005           1243-26-250000.0000         1         BEACH FRANCES MARILY 3202 OTTER BEND CIRFORT MYERS, FL 33005           1243-26-250000.0100         1         BEHAM AN THFOR WILLMAM N HE CAME TRANT RUSTI 3205 WOODHAVEN CIRFORT MYERS, FL 33005           1243-26-250000.0100         1         BEHAMAN ANTHON'T HOMAS & BEHAMAN NICHELLE DOTSON 13341 AMBLEND COVE WAYFORT MYERS, FL 33005           1243-26-250000.0101         1         BEHONDEN NEVIL AM X CANDU 13221 WOODHAVEN CIRFORT MYERS, FL 33005           1243-26-250000.0102         1         BEHAMAN ANTHON'T HOMAS & BEHAMAN NICHELE DOTSON 13341 AMBLEND COVE WAYFORT MYERS, FL 33005           1243-26-250000.0120         1         BEHAMAN ANTHON'T HOMAS & BEHAMAN NICHELE DOTSON 1341 AMBLEND COVE WAYFORT MYERS, FL 33005	32-43-26-16-0000A.0040	1	BARONE STEPHAN & GRACE M3470 BRANTLEY OAKS DRFORT MYERS, FL 33905
1243-62-030000.0400         1         BARRINGER LAMES & LAREN MARGI TITER BEND CIRPORT MYERS, FL 33005           1243-62-050000.0300         1         BARTINGSKI MICHAEL S& BARTINGSKI CYMINE TA RORE RAMTINGSKI FAMILY TRUST 1331 BARNI EFY O AKS DREVAR MYERS, FL 33005           1243-62-050000.0440         1         BAYEN CAMERON DEAN & BARTINGSKI CYMINE TRORE RAMTINGSKI MYERS, FL 33005           1243-62-050000.0440         1         BAYEN CAMERON DEAN & BARTINGSKI CYMINE TRORE RAMTINGSKI MYERS, FL 33005           1243-62-050000.0500         1         BACKERON DEAN & BARTINGSKI CYMINE TRORE RAMTINGSKI MYERS, FL 33005           1243-62-06000.0500         1         BECKER DAWN M THFOR DAWN MECKER TRUSTINGS STEWART ROMMORGK MYERS, FL 33005           1243-62-06000.0500         1         BEEKAR WILLIAM M LEA M TEROR DAWN MECKER TRUSTINGS STEWART ROMMORGK MYERS, FL 33005           1243-62-06000.0500         1         BEHARN WILLIAM M & LEA M TEROR MYERS, FL 33005           1243-62-07 0000.0500         1         BEHARN WILLIAM M S LEA M TEROR BURGER TRUSTIS STEWART DAWNER ORRORT MYERS, FL 33005           1243-62-07 0000.0500         1         BEHARN WILLIAM M S LEA M TEROR BURGER MYERS, FL 33005           1243-62-07 0000.0500         1         BEHARN WILLIAM M S LEA M TEROR BURGER MYERS, FL 33005           1243-62-07 0000.0500         1         BEHARN WILLIAM M S LEA M TEROR BURGER MYERS, FL 33005           1243-62-07 0000.0500         1         BEHARN WILLIAM A	32-43-26-24-00000.0040	1	BARONET MICHAEL JORY & BARONET JANE C TRFOR MICHAEL JORY + JANE BARONET TRUST12612 FAIRWAY COVE CTFORT MYERS, FL 33905
1243-26-50000.0300         1         BARTINOSIK MICHAEL S. B. BARTINOSIK MICHAEL S. B. BARTINOSIK MICHAEL FO ALS DEFORT MIRES, FL 33905           1243-26-500000.0400         1         BANNE CAMERON DEAN & BANNE EOM BERTAMN NETS 400 EBRANTURE ON LST SING SENDENT MIRES, FL 3305           1243-26-500000.0400         1         BANNE CAMERON DEAN & BANNE KATHY LL3373 WOODHAVEN CIFFORT MIRES, FL 3305           1243-26-500000.0500         1         BECKER MANIN MIREN DAWNOK VIEW CIFFORT MIRES, FL 3305           1243-26-100000.0500         1         BECKER MANIN DAWNOK VIEW CIFFORT MIRES, FL 3305           1243-26-14-00000.0500         1         BERKER MANIN DAWN M BECKER TINJET303 STEMART REMONING (MI 46162           1243-26-14-00000.0500         1         BERKER DAWN D A KONT MIRES (MILLIMA MIRELLE MIRESTIDIAS) STEMART REMONING CIFFORT MIRES, FL 33905           1243-26-14-0000.0500         1         BERKER DAWN D A KONT MIRES (MILLIMA MIRELLE MIRESTIDIAS) STEMART REMONING CIFFORT MIRES, FL 33905           1243-26-14-0000.0300         1         BERKER DAWN A TREOR BELFORT DINESTISAI AMBLEWING COVE UNKFORT MIRES, FL 33905           1243-26-14-0000.0310         1         BERKER DAWN A TREOR BELFORT DINESTISAI AMBLEWING COVE UNKFORT MIRES, FL 33905           1243-26-14-00000.0310         1         BELFORT DINESTISAI AMALEURING COVE UNKFORT MIRES, FL 33905           1243-26-14-00000.0310         1         BENNETT DIALESTIV DINESTISAI AMBLEWING COVE UNKFORT MIRES, FL 33905 <td< td=""><td>32-43-26-24-00000.0890</td><td>1</td><td>BARR LYNNE80 WIMBLEDON RDGUELPH, ON N1H 7U3CANADA</td></td<>	32-43-26-24-00000.0890	1	BARR LYNNE80 WIMBLEDON RDGUELPH, ON N1H 7U3CANADA
123-23-25-16-0000.01400         1         BATEMAN LEO M TEFOR LEO M BATEMAN TRUIT 300 BRANTLEY OAKS DERORT MYERS, FL 3305           123-23-25-25-0000.0440         1         BAYE CAMERNO LEAN & BAYNE KATYLEO INSTRUMENCI CARPORT MYERS, FL 3305           124-32-25-25-0000.0400         1         BEALH FRANCES MARLIN 303 OTTEM BEND CHRORT MYERS, FL 3305           124-32-25-40.0000.0600         1         BEALE DAWIN M TEFOR DAWN M ECKER TRUSTID33 OSTEWART RIDMONROE, MI 48162           124-32-25-40.0000.0600         1         BEERS DAWID D & JOYCE LI3A'I SAAL POINT DRFCH TWERS, FL 3305           124-32-25-40.0000.0600         1         BEHRMAN ANTHONT THOMAS BEHRMAN MICHELE DOTSON 1381 AMBLEWIND COVE WARFORT MYERS, FL 3305           124-32-25-20000.0310         1         BEHRMAN ANTHONT THOMAS BEHRMAN MICHELE DOTSON 1381 AMBLEWIND COVE WARFORT MYERS, FL 3305           124-32-25-20000.0300         1         BENDKEN KEVIN & CAROLIS2E WOODHAREN CIRFORT MYERS, FL 3305           124-32-25-20000.0300         1         BENDKEN KEVIN & CAROLIS2E WOODHAREN CIRFORT MYERS, FL 3305           124-32-25-20000.0300         1         BENDKEN KEVIN & CAROLIS2E WOODHAREN CIRFORT MYERS, FL 3305           124-32-25-20000.0300         1         BENNET LEVINS C N & BENNETT LIVE AS 200 BRANTLEY OAKS DERORT MYERS, FL 3305           124-32-25-20000.0300         1         BENNET KENNET HANNO LECESSE WOOD MAREN CIRFORT MYERS, FL 3305           124-32-25-20000.0400         1         BENN	32-43-26-19-00000.0400	1	BARRINGER JAMES B + KAREN M4081 OTTER BEND CIRFORT MYERS, FL 33905
1243-2625-00000.0420         1         BXYNE CAMERON DEAN & BAYNE KATHY L13873 WOODHAKEN CIFCORT MYERS, FL 33005           1243-261-50.0000.0500         1         BEACH FRANCES MARIUN3220 OTTER BEND CIFCORT MYERS, FL 33005           1243-261-50.0000.0500         1         BEACH FRANCES MARIUN3220 OTTER BEND CIFCORT MYERS, FL 33005           1243-262-54-00000.0500         1         BEERS DAVID D & JOYCE L13471 SABAL POINT DRFORT MYERS, FL 3305           1243-262-54-00000.0500         1         BEERS DAVID D & JOYCE L13471 SABAL POINT DRFORT MYERS, FL 3305           1243-262-54-00000.0500         1         BEERS DAVID D & JOYCE L13471 SABAL POINT DRFORT MYERS, FL 3305           1243-262-54-00000.0500         1         BEIRN WILLIAM M & LEA M TRFOR BILLIAM M MICHELL DE DSTOINSIBAL AMBLEWIND COVE WAYFORT MYERS, FL 3305           1243-262-54-00000.0500         1         BEIRNET DRAIBL JOSE BERNET MERS NEW ASS BERNET VIEA AND RUSS SABLEMANN CVEW CIFCORT MYERS, FL 3305           1243-262-54-00000.0510         1         BEINNET TO MARIEL JOSEPH & BEINNET MICH ASS DE RANTE WORK SO REFORT MYERS, FL 3305           1243-262-54-00000.0520         1         BEINNET TROBIEL JOSEPH & BEINNET SILDAZ DE BANTE YORK SO REFORT MYERS, FL 3305           1243-262-54-00000.0520         1         BEINNET TROBIEL JOSEPH & BEINNET SILDAZ DE BANTE YORK SO REFORT MYERS, FL 3305           1243-262-14-00000.0520         1         BEINNET TROBIEL JOSEPH & BEINNET SINE SILDAZ DE BANTE YORK SO REFORT MYERS, FL 3305	32-43-26-25-00000.0300	1	BARTIKOSKI MICHAEL S & BARTIKOSKI CYNTHIA TRFOR BARTIKOSKI FAMILY TRUST13819 WOODHAVEN CIRFORT MYERS, FL 33905
3243-26-16-0000.0050         1         BAXS DONALD R & DERBA L34A0 CEDAR HAMMOCK VIEW CTFORT WERS, FL 3305           3243-26-14-0000.0060         1         BECKER DAWIN M TEFOR DAWN M BECKER TRUSTL330 STEWART RDMONROE, MI 48162           3243-26-14-0000.0060         1         BEEKER DAWIN M TEFOR DAWN M BECKER TRUSTL330 STEWART RDMONROE, MI 48162           3243-26-14-0000.0060         1         BEEKER DAWN M TEFOR DAWN M BECKER TRUSTL330 STEWART RDMONROE, MI 48162           3243-26-14-0000.01600         1         BEEKAR AN WILLIAM M A LEA M TEROR WILLIAM M + LEA MARKOW MICK VIEW CTFORT MYERS, FL 33905           2943-26-14-0000.01600         1         BEHARMAN ANTHONY THOMAS & BEHAM RULLIAM M + LEA MARKOW VIEW CTFORT MYERS, FL 33905           2943-26-10000.01000         1         BEHARMAN ANTHONY THOMAS & BEHAM RULLIAM M + LEA MARKOW VIEW CTFORT MYERS, FL 33905           2943-26-25-00000.0100         1         BEHANTE TD ANELLIO DEFHA BEINOR TRUSTS1354 LEDAR HAMMOCK VIEW CTFORT MYERS, FL 33905           2943-26-14-00000.0200         1         BENNETT DANELLIO DEFHA BEINOR TRUSTAS14 LEDAR HAMMOCK VIEW CTFORT MYERS, FL 33905           2943-26-14-00000.0200         1         BENNETT DANELLIO DEFHA BEINOR TRUSTAS14 CEDAR HAMMOCK VIEW CTFORT MYERS, FL 33905           2943-26-14-00000.0200         1         BENNETT DANELLIO DEFHA BEINNETT HAWEN CYCLE CTFORT WYERS, FL 33905           2943-26-14-00000.0200         1         BENNETT DANELLIO DEFHA BEINNETT DANELLIO DAWING WIEW CONT WYERS, FL 33905			
3243-26-19-00000.0060         1         BEACH FARANCES MARIUM3202 OTTER BEND CIRPORT MYTERS, FL 33005           3243-26-14-00000.0060         1         BEERS DAVID D & JOYCE LI3471 SABAL POINT DRFORT MYTERS, FL 33005           3243-26-14-00000.0060         1         BEHAN WILLAM M & LEAM THFOR WILLM M A LEAM THFOR WILL DOTSON ISBAL AMBUCTS IFTO WATERS, FL 33005           3243-26-14-00000.0050         1         BEHAN WILLAM M & LEAM THFOR WILL DOTSON ISBAL AMBUCTS WATERS, FL 33005           3243-26-14-00000.0050         1         BELAN WILLAM M & LEAM THFOR WILL DOTSON ISBAL AMBUCTS WATERS, FL 33005           3243-26-24-00000.0150         1         BELORD CARY G & KATHLEEM M TRFOR BELICOD TIMETSS AL CLEAR HAMMOCT WIET WICTOR THERS, FL 33005           3243-26-24-00000.0120         1         BENNETT LISK ACALOLISSEN KEN KEN KACALOLISSEN KARAN KACALOLISSEN KEN KEN KACALOLISSEN KARAN KACALOLISSEN KEN KACALOLISSEN KARAN KALOLISSEN KARAN KALOLISSE			
3243-26-24-00000.0050         1         BECKER DAWID D & JOYCE L13471 SABAL POINT DAFORT MYERS, FL 33905           3243-26-14-00000.0160         1         BEHAN WILLIAM M & LEA M TRORO WILLIAM H + LEA M BEHAN TRUST 13761 WOODHAVEN CIRFORT MYERS, FL 33905           2943-26-13-00000.0160         1         BEHANAM ANTHONY THORAS & BEHANAM MICHELLE DOTSONITSBA1 AMBLEWIND COVE WARFORT MYERS, FL 33905           2943-26-15-00000.0300         1         BEHANAM ANTHONY THORAS & BEHANAM MICHELLE DOTSONITSBA1 AMBLEWIND COVE WARFORT MYERS, FL 33905           2943-26-15-00000.0320         1         BENDERKI KEWIN & CAROLISS21 WOODHAVEN CIRFORT MYERS, FL 33905           2943-26-15-00000.0320         1         BENNETT LEWIST & CAROLISS21 WOODHAVEN CIRFORT MYERS, FL 33905           2943-26-14-00000.0202         1         BENNETT LEWIST & CAROLISS21 WOODHAVEN CIRFORT MYERS, FL 33905           2943-26-14-00000.0202         1         BENNETT LEWIST & CAROLISS21 WOODHAVEN CIRFORT MYERS, FL 33905           2943-26-14-00000.0202         1         BENNETT KENTH & BENNETT SHANNON LEEJ391 AMBLEWIND COVE WARFORT MYERS, FL 33905           2943-26-10-0000.0102         1         BENNETT KENTH & BENNET THORAL MYERS MENDI TIVIC TORT MYERS, FL 33905           2943-26-16-00000.0150         1         BENTOR NOBERT S TRFOR BENTOR FREWTS BENNON THERS ST 1325 ORREW THYERS, FL 33905           2943-26-16-00000.0150         1         BENTOR MUCHAE (REGORT & BIALON DEGEST UTROR TIVICST 2000 MARE MICHES, FL 33905			
3243-26-14-0000A 0080         1         BEERS DAVID D & JOYCE L13/T J SABAL POINT DRFORT MYERS, FL 33905           3243-26-25-00000 0150         1         BEHAN WILLAM N & LEAM TERNA TILEAM BEHAN TUUSTIJ751 WOODAVEN CIRFORT MYERS, FL 33905           3243-26-16-0000D 0300         1         BELFORD CARY G & KATHLEEN M THFOR BELFORD TRUITSJ341 LEDM AT MATHCOR Y THYERS, FL 33905           3243-26-26-00000 0310         1         BELFORD CARY G & KATHLEEN M THFOR BELFORD TRUITSJ341 CLEDM HAMMUCK VIEW CTFORT MYERS, FL 33905           3243-26-26-00000 0310         1         BENNET LIVIS C & BENNET TUISA CAROLI 324 UNODHAVEN CHERORT TWERS, FL 33905           3243-26-24-00000 0120         1         BENNETT EVISIC V & BENNETT LIVISA CONDENTIEY CARS DRFORT MYERS, FL 33905           3243-26-14-00000 0120         1         BENNETT EVISIC V & BENNETT EVISA ANNION LEEL3991 AMMUC VOE CTFORT MYERS, FL 33905           3243-26-14-00000 0120         1         BENNET I FIFOR BENTT NETT STEPOR JENTERY THERS NELWIPERS, FL 33905           3243-26-14-00000 0120         1         BENNET HENDER HERS NELWINE TRUETSJ 224 AMHATAN POINT EVICORSSLACE, MN 56442           3243-26-16-00000 0120         1         BENNU JENERT H + BORNET I TRUETSJ 2800 DAMOND PATHAPPLY CALLEY MN POSTA           3243-26-16-00000 0120         1         BERNUL HILVIN TRUETSJ 280 DAMHATAN POINT EVICORSSLACE, MN 56442           3243-26-16-00000 0120         1         BERNUL HILVIN TAUGUE CESTURT WERS, FL 33905           3243-26-1		-	,
32-32-62-500000 0150         1         BEHAM WILLIAM M & LEA M EHAM TA TUGTI 3761 WOODHAVEN CIRFORT MYERS, FL 33905           29-32-61-340000.0090         1         BELMANA ANTHONY THOMAS & BEHRMAN MICHELLE DOTSON13841 AMBLEWIND COVE WAYFORT MYERS, FL 33905           23-43-26-16-00000.0090         1         BELORD GARY & & KATHLEEN M THFOR BELFORD TRUTISTA-1 (EDAR HAMMOCK VIEW CTPORT MYERS, FL 33905           23-43-26-26-00000.0020         1         BENNETT ANILLIOSEPH & BENNET TUJAL GAR FAIR MANTOL CY LEV CFORT MYERS, FL 33905           23-43-26-26-00000.0120         1         BENNETT KINIS CY W. & CAROLI3821 WOODHAVEN CIRFORT TWERS, FL 33905           23-43-26-16-00000.0200         1         BENNETT KINIS CY W. & BENNETT TUJUL FA201 BRANTLEY OAKS DREPORT MYERS, FL 33905           23-43-26-14-0000B 0260         1         BENNETT ROBERT KEITH & BENNETT SHANNON LEE13991 AMBLEWIND COVE WAYFORT MYERS, FL 33905           23-43-26-16-0000D 0260         1         BENNET ROBERT KEITH & BENNET TREND LIVING TRUSTISIE22 MANHATTAN POINT BLVDCROSSLAKE, MN 56442           23-43-26-16-0000D 0260         1         BENNET ROBERT KIN FROR BULTOR FAILT TREND LIVING TRUSTISIE22 MANHATTAN POINT BLVDCROSSLAKE, MN 56442           23-43-26-16-0000D 0260         1         BENTSTIEN KENNETH A BENNETT STREND RAINING LEE BESTUL TRUSTISIE22 MANHATTAN POINT BLVDCROSSLAKE, MN 56442           23-43-26-16-0000D 04260         1         BENTSTEIN KENNETH A BENNETT STREND RAINING HEINESTISIES STREND RAINING MERSTEINE STREND RAINING KEINEST POINT PARTEN HABENNEST STREND RAIN			
29.34.26-L3 43000.0500         1         BEHRMAN ANTHONY THOMAS & BEHRMAN MICHELE DOSIN 13841 AMBLEWIND COVE WAYFORT MYERS, FL 33905           32.43.26-L6 00000.0310         BELODRG ARY G & KATHLEEN N TROOR BELFORD TRUTST3541 CEDAR HAMMOCK VIEW CTFORT MYERS, FL 33905           32.43.26-L6 00000.0320         1         BENDKEN KEVIN & CAROLI3E2 WOODHAVEN CIFKORT MYERS, FL 33905           32.43.26-L4 00000.0200         1         BENNETT LAINEL JOSEPH & BENNETT LIVE AVAID BEANTEY OAKS DREFORT MYERS, FL 33905           32.43.26-L4 00000.0200         1         BENNETT RUEK IVIL VOAKS DREFORT MYERS, FL 33905           32.43.26-L4 00000.0200         1         BENNETT RUEK IVIL VOAKS DREFORT MYERS, FL 33905           32.43.26-L4 00000.0200         1         BENNON IFFERY T BENNON LIVING TRUTST1402 MANHATTAN POINT BLUCCROSSLAKE, MN 56442           32.43.26-L4 00000.0200         1         BENNON IFFERY T BENNON LIVING TRUTST1452 CEDAR HAMMOK VIEW CTFORT MYERS, FL 33905           32.43.26-L4 00000.0200         1         BENNON RUEKT STARDS BENNETT HALE DRESTEIN CHARLENE SI3532 CHORAR HAMMOK VIEW CTFORT MYERS, FL 33905           32.43.26-L4 00000.0300         1         BENNOT RUEKT STARDS BENNETT MERSTEIN CHARLENE SI3532 CHORAR HAMMOK VIEW CTFORT MYERS, FL 33905           32.43.26-L4 00000.0420         1         BELON MICHAEL GREGORY & BIALON DERLANLE MISTASSO CHORA MARKOK VIEW CTFORT MYERS, FL 33905           32.43.26-L4 00000.0420         1         BIGARA WILLIAM & CHRISTINE CONSE CHER RUE NY HARPLE VALLEY, N 55124<			
32.43-26-16-0000D.00901BELFORD GARY G & KATHLEEN M TRFOR BELFORD TRUST3541 CEDAR HAMMOCK VIEW CTFORT MYERS, FL 3390532.43-26-25-0000D.0101BENNETT LISAN MYERS, FL 3390523.43-26-24-0000D.0201BENNETT LISAN MIZCOM FARWWY COVE CTFORT MYERS, FL 3390523.43-26-16-0000E.01901BENNETT LISAN MIZCOM FARWWY COVE CTFORT MYERS, FL 3390529.43-26-13-0000E.02001BENNETT LISAN MIZCOM FARWWY COVE CTFORT MYERS, FL 3390529.43-26-14-0000E.02601BENNETT SHANNUT NOL LE13991 AMBLEWIND COVE WAYFORT MYERS, FL 3390523.43-26-14-0000E.02601BENNOTN ISAN MILT TRUSTASUC CEDAR HAMMOCK VIEW CTFORT MYERS, FL 3390523.43-26-16-0000D.02601BENNOTN NEETIN FTOR JEFFERY T HENON LEI 1391 AMBLEWIND COVE WAYFORT MYERS, FL 3390523.43-26-16-0000D.02601BENNOTN NEETIN FTOR JEFFERY T HENON LIE 1393 ZORREW WAYFORT MYERS, FL 3390523.43-26-16-0000D.01501BENNOTIN KARNETEIN CHARLENS SI332 ZORREW WAYFORT MYERS, FL 3390523.43-26-17-0000D.03001BIALON MICHAEL GREGORY & BIALON DENTALIVINI 1365 WOODHAVEN CIEFORT MYERS, FL 3390523.43-26-17-0000D.03001BIALON MICHAEL GREGORY & BIALON DENTALIVINI 1365 WOODHAVEN CIEFORT MYERS, FL 3390523.43-26-17-0000D.03001BIALON MICHAEL GREGORY & BIALON DENTALIVINI 1365 WOODHAVEN CIEFORT MYERS, FL 3390523.43-26-17-0000D.03001BIALON MICHAEL GREGORY & BIALON DENTALIVINI 1360 WOODHAVEN CIEFORT MYERS, FL 3390523.43-26-17-0000D.03001BIALON MICHAEL GREGORY & BIALON DENTALIVINI 1360 WOODHAVEN CIEFORT MYERS, FL 3390523.43-26-17-0000D.03001BIALON MICHAEL GREGORY & SURLINO DENTALIVINI 1360 WO			
32-43-26-25-00000.0310         1         BENDIXEN KEVIN & CAROL13821 WOODHAVEN CIRCROTT MYERS, FL 33905           32-43-26-24-00000.0020         1         BENNETT DANIEL JOSEPH & BENNETT LISA ANN12604 FARWAY COVE CTORT MYERS, FL 33905           29-43-26-14-00008.0120         1         BENNETT RUBIC IV & BENNETT JULE ADDI BRANTLEY OAKS DRORT MYERS, FL 33905           29-43-26-14-00008.0260         1         BENNETT ROBERT KETH & BENNETT JULE ADDI BRANTLEY OAKS DRORT MYERS, FL 33905           22-43-26-14-00000.0260         1         BENNOT NOBBERT STROR BENTON FAMILY TRUST3450 CEDAR HAMMOCK VEW CTFORT MYERS, FL 33905           22-43-26-16-00000.0260         1         BENTON NOBBERT STROR BENTON FAMILY TRUST3450 CEDAR HAMMOCK VEW CTFORT MYERS, FL 33905           23-43-26-16-00000.0120         1         BENTON TROR BENTON FAMILY TRUST3450 CEDAR HAMMOCK VEW CTFORT MYERS, FL 33905           23-43-26-16-00000.0120         1         BESTUL JULE C & STUART WIFROR JULE C BESTUL TRUST2360 EJMOND PATHAPPLE VALLEY, MN 55124           23-43-26-16-00000.0130         1         BIGAR WILLAM & CHRISTINE709-2855 BLOOR ST WTORNTO, ON M&X 3AICANADA           23-43-26-17-00000.0340         1         BLANCHTER SOTT PHILIPITS COST SCHLENTRE RD # 152DEVICE, NC 28037           23-43-26-13-07000.0140         1         BOBAK KENNETH A # JULE A13736 WOODHAVEN CIRFORT MYERS, FL 33905           23-43-26-13-07000.0140         1         BOBAK KENNETH A # ALCALIPVER ALLER ADSTOR MARCHER STROR SONE DATOR MYERS, FL 33905     <			
32-43-26-24-0000.0020       1       BENNETT DANIEL JOSEPH & BENNETT LISA ANN12604 FAIRWAY COVE CTFORT MYERS, FL 33905         29-43-26-16-0000B.0190       1       BENNETT LEWIS CV & BENNETT JULIE A3201 BRANTLEY OAKS DAFORT MYERS, FL 33905         32-43-26-14-0000B.0260       1       BENNETT SHONNE J TRFOR BENNETT HANNON LEEI3991 AMBLEWIND COVE WAYFORT MYERS, FL 33905         32-43-26-14-0000B.0260       1       BENNOT ROBERT SETH & BENNETT SHANNON LEEI3991 AMBLEWIND COVE WAYFORT MYERS, FL 33905         32-43-26-16-0000D.0260       1       BENNETT HANNEN FAMILY TRUST3405 CEDAR HAMMOCK VIEW CTFORT MYERS, FL 33905         32-43-26-25-0000.041       BERNSTEIN CHARLENE S13522 TORREY WAYFORT MYERS, FL 33905         32-43-26-25-0000.0420       1       BENNETT HAILENE S13522 TORREY WAYFORT MYERS, FL 33905         32-43-26-25-0000.0420       1       BIGGAR WILLAM & CHRISTINET99-23SE BLOOR ST WTORONTO, ON M8X 301-CANADA         32-43-26-27-0000.030       1       BIGGAR WILLAM & CHRISTINET99-23SE BLOOR ST WTORONTO, ON M8X 301-CANADA         32-43-26-17-0000.030       1       BIGGAR WILLAM & CHRISTINA TROOS CENTER R0 H TIVERS, FL 33905         32-43-26-17-0000.030       1       BIGGAR WILLAM & CHRISTINA TROR BRIAN CHRISTINA TROFT SIZE MYER, FL 33905         32-43-26-17-0000.030       1       BOBAK KENNETH M 3.000 PALEWER MCRISTING TROFT MYERS, FL 33905         32-43-26-13-07000.0140       1       BOBAK RINAN A + CALDWELK KATHLEEN A2953 WILLOW RIDGE CTFORT MYERS, FL			
29-43-26-16-0000B.01901BENNETT LEWIS C IV & BENNETT JULIE A3201 BRANTLEY OAKS DRFORT MYERS, FL 330529-43-26-13-43000.01901BENNETT ROBERT KEITH & BENNETT SHANNON LEI 1SETSEN T EL13991 AMBLEWIND COVE WAYFORT MYERS, FL 3390532-43-26-14-0000B.02601BENNON ROBERT S THFOR BENTON FAMILY TRUST3450 CEDAR HAMMOCK VIEW CTFORT MYERS, FL 3390532-43-26-12-6000D.02601BENNOTN ROBERT S THFOR BENTON FAMILY TRUST3450 CEDAR HAMMOCK VIEW CTFORT MYERS, FL 3390532-43-26-12-6000D.01501BENTSTEIN KENNETH A + BERNSTEIN CHARLENE STJ332 TORREY WAYFORT MYERS, FL 3390532-43-26-16-0000D.01501BIALON MICHAEL GREGORY & BIALON DEBRA LYNN13865 WOODHAVEN CIRFORT MYERS, FL 3390532-43-26-17-00000 00301BIGGAR WILLIAM & CHRISTINFO9-2855 BLOOR ST WTORONTO, ON M8X 3A1CANADA32-43-26-17-00000 00301BIGGAR WILLIAM & CHRISTINFT09-2855 BLOOR ST WTORONTO, ON MSX 3A1CANADA32-43-26-25-00000 04101BOBAK KENNETH M & JULIE 1336 WOODHAVEN CIRFORT MYERS, FL 3390532-43-26-25-00000 05101BOBAK KENNETH M & JULIE A13736 WOODHAVEN CIRFORT MYERS, FL 3390532-43-26-25-00000 05101BOBAK KENNETH M & JULIE A13736 WOODHAVEN CIRFORT MYERS, FL 3390532-43-26-26-00000 05101BOBAK KENNETH M & JULIE A13736 WOODHAVEN CIRFORT MYERS, FL 3390532-43-26-100000 03101BOBAK KENNETH M & JULIE A13736 WOODHAVEN CIRFORT MYERS, FL 3390532-43-26-100000 03101BOBAK KENNETH M & JULIE A13736 WOODHAVEN CIRFORT MYERS, FL 3390532-43-26-100000 03101BOHAK KENNETH M & JULIE A13736 WOODHAVEN CIRFORT MYERS, FL 3390532-43-26-100000 03101BOHAKEN RETH A CAL			
29-43-26-13-43000.01901BENNETT ROBERT KEITH & BENNETT SHANNON LEE13991 AMBLEWIND COVE WAYFORT MYERS, FL 3390532-43-26-14-0000B.02601BENSON JEFFERY T + BONNEI TRFOR JEFTGRY T BENSON LIVING TRUST11622 MANHATTAN POINT BLVDCROSSLAKE, MN 5644232-43-26-16-000D.02601BENTSTEIN KENNETH A + BERNSTEIN CHARLENE S13532 TORREY WAYFORT MYERS, FL 3390532-43-26-16-000D.01501BESTUL JULIE C & STUART W TRFOR JULIE C DEAR HAMMUCK VIEW CFFORT MYERS, FL 3390532-43-26-16-000D.01501BESTUL JULIE C & STUART W TRFOR JULIE C DESTUL TRUST1280 DIAMOND PATHAPPLE VALLEY, MN 5512432-43-26-10-000D.03001BIGGAR WILLIAM & CHRISTINE709-2855 BLOOR ST WTORONTO, ON M8X 3A1CANADA32-43-26-24-0000.03801BLANCHETTE SCOTT PHILIP137 CROSS CENTER RD ± 1520ENVER, NC 2803732-43-26-24-0000.03001BIGGAR WILLIAM & CHRISTINE709-2855 BLOOR ST WTORONTO, ON M8X 3A1CANADA32-43-26-25-0000.04101BOBK RERD ± 1-CHARMAINE M1400 PALMETTO GROVE DRFORT MYERS, FL 3390532-43-26-25-0000.05101BOBK RERD ± 1-CHARMAINE M1400 PALMETTO GROVE DRFORT MYERS, FL 3390532-43-26-10-0000.03401BOBK RINA A + CALDWELL KATHLEEN A2953 WILLOW RIDGE CTFORT MYERS, FL 3390532-43-26-10-0000.01401BOBK RINA A + CALDWELL KATHLEEN A2953 WILLOW RIDGE CTFORT MYERS, FL 3390532-43-26-10-0000.02001BONGARD GARY JOSEPH TRFOR GARY JOSEPH BONGARD TRUST13470 SABAL POINT DR FORT MYERS, FL 3390532-43-26-10-0000.02001BONGARD GARY JOSEPH TRFOR GARY JOSEPH BONGARD TRUST13470 SABAL POINT DR FORT MYERS, FL 3390532-43-26-10-0000.02001BONGARD GARY JOSEPH TRFOR GARY JOSEPH BONGARD TRUST13470 SABAL POIN			
32-43-26-14-00008.02601BENSON JEFFERY T + BONNIE J TRFOR JEFFERY T BENSON LIVING TRUST11622 MANHATTAN POINT BLVDCROSSLAKE, MN 5644232-43-26-16-0000.02601BENTON ROBERT S TRFOR BENTON FAMILY TRUST3450 CEDAR HAMMOCK VIEW CTFORT MYERS, FL 3390532-43-26-12-0000.04201BERNSTEIN KENNETH A + BERNSTEIN CHARLENE 31352 TORREY WAYFORT MYERS, FL 3390532-43-26-16-0000.01501BESTU JULE C & STUART W TRFOR JULE C ESTUL TRUST12806 DIAMOND PATHAPPLE VALLEY, MN 5512432-43-26-17-0000.04201BIGAR WILLIAM & CHRISTINE709-2855 BLOOR ST WTORONTO, ON M8X 3A1CANADA32-43-26-17-0000.03001BIGAR WILLIAM & CHRISTINE709-2855 BLOOR ST WTORONTO, ON M8X 3A1CANADA32-43-26-17-0000.03401BLASMER FRED J + CHARMAINE M13400 PALMETTO GROVE DRFORT MYERS, FL 3390532-43-26-25-00000.05101BOBAK KENNETH M & JULE A13736 WOODHAVEN CIRFORT MYERS, FL 3390532-43-26-13-07000.01401BOBAK KENNETH M & JULE A13736 WOODHAVEN CIRFORT MYERS, FL 3390532-43-26-13-07000.01401BOBAK KENNETH M & JULE A13736 WOODHAVEN CIRFORT MYERS, FL 3390532-43-26-13-07000.01401BOBAK KENNETH M & JULE A13736 WOODHAVEN CIRFORT MYERS, FL 3390532-43-26-13-07000.01401BOBAK KENNETH M & JULE A13736 WOODHAVEN CIRFORT MYERS, FL 3390532-43-26-13-07000.01401BOBAK RENNETH M & JULE A13736 WOODHAVEN CIRFORT MYERS, FL 3390532-43-26-13-07000.01401BOBAK RENNETH REOR GARY JOSEPH TRFOR GARY JOSEPH TRFOR GARY JOSEPH BENGARA TRUST13470 SABAL POINT DR FORT MYERS, FL 3390532-43-26-13-07000.01401BONGARD GARY JOSEPH TRFOR GARY JOSEPH BENGARAR TE VATS13470 SABAL POINT DR FORT MYERS, FL 33905<			
32-43-26-16-0000D.02601BENTON ROBERT S TRFOR BENTON FAMILY TRUST3450 CEDAR HAMMOCK VIEW CTFORT MYERS, FL 3390532-43-26-12-26000.00401BERNSTEIN KENNETH A + BERNSTEIN CHALENE SI3S32 TORREY WAYFORT MYERS, FL 3390532-43-26-16-0000D.01501BESTUL JULIE C & STUART W TRFOR JULIE C BESTUL TRUST12806 DIAMOND PATHAPPLE VALLEY, MN 5512432-43-26-25-00000.04201BIGGAR WILLIAM & CHRISTINE709-2855 BLOOR ST WTORONTO, ON M8X 3A1CANADA32-43-26-24-00000.08801BLANCHETTE SCOTT PHILIP137 CROSS CENTER RD # 152DENVER, NC 2803732-43-26-25-00000.03401BUSKRE FRED J + CHARMAINE M13400 PALMETTO GROVE DRFORT MYERS, FL 3390532-43-26-13-07000.01401BOBAK KENNETH M & JULE A1376 WOODHAVEN CIRFORT MYERS, FL 3390532-43-26-13-07000.01401BOBK BRIAN A + CALDWELL KATHLEEN A2953 WILLOW RIDGE CTFORT MYERS, FL 3390532-43-26-13-07000.02001BOHNE BRIAN CHRISTIAN TRFOR BRIAN CHRISTIAN BOHNE TRUST2929 WILLOW RIDGE CTFORT MYERS, FL 3390532-43-26-13-07000.02001BOHNE BRIAN CHRISTIAN TRFOR BRIAN CHRISTIAN BOHNE TRUST2929 WILLOW RIDGE CTFORT MYERS, FL 3390532-43-26-13-07000.02001BOHNE BRIAN CHRISTIAN TRFOR BRIAN CHRISTIAN BOHNE TRUST2929 WILLOW RIDGE CTFORT MYERS, FL 3390532-43-26-13-07000.02001BOHNE BRIAN CHRISTIAN TRFOR BRIAN CHRISTIAN BOHNE TRUST2929 WILLOW RIDGE CTFORT MYERS, FL 3390532-43-26-13-07000.02001BOHNE BRIAN CHRISTIAN TRFOR BRIAN CHRISTIAN TRFOR BRIAN CHRISTIAN BOHNE TRUST29470 SABAL POINT DA FORT MYERS, FL 3390532-43-26-13-07000.02001BOURAPUT ANTHAILE + POUDRETTE ALAIN13861 WOODHAVEN CIR FORT MYERS, FL 3390532-43-26-20-0000.04101 <td></td> <td></td> <td></td>			
32-43-26-L2-26000.00401BERNSTEIN KENNETH A + BERNSTEIN CHARLENE S13532 TORREY WAYFORT MYERS, FL 3390532-43-26-16-0000D.01501BESTUL JULIE C & STUART W TRFOR JULIE C BESTUL TRUST12806 DIAMOND PATHAPPLE VALLEY, MN 5512432-43-26-25-00000.04201BIALON MICHAEL GREGORY & BIALON DEBRA LYNN13865 WOODHAVEN CIRFORT MYERS, FL 3390532-43-26-27-0000.03001BIGAR WILLIAM & CHRISTINET709-2855 BLOOR ST WTORONTO, ON M8X 3A1CANADA32-43-26-27-0000.03001BLANCHETTE SCOTT PHILIP137 CROSS CENTER RD # 152DENVER, NC 2803732-43-26-27-0000.03401BLISSMER FRED J + CHARMAINE M13400 PALMETTO GROVE DRFORT MYERS, FL 3390532-43-26-13-07000.01401BOBAK KENNETH M & JULIE A13736 WOODHAVEN CIRFORT MYERS, FL 3390532-43-26-13-07000.01401BOBAK KENNETH M & JULIE N2933 WILLOW RIDGE CTFORT MYERS, FL 3390529-43-26-13-07000.01401BOBAK KINTIFOR BRIAN CHRISTIAN BOHNE TRUST2929 WILLOW RIDGE CTFORT MYERS, FL 3390523-43-26-13-07000.02001BONGARD GARY JOSEPH TRFOR GARY JOSEPH BONGARD TRUST13470 SABAL POINT DR FORT MYERS, FL 3390523-43-26-13-07000.01011BONGARD GARY JOSEPH TRFOR GARY JOSEPH BONGARD TRUST13470 SABAL POINT DR FORT MYERS, FL 3390523-43-26-13-00000.07001BONGARD GARY JOSEPH TRFOR GARY JOSEPH TRFOR GARY JOSEPH TRFOR GARY JOSEPH TRFOR GARY JOSEPH TAFOR GARY JOSEPH TAF			
32-43-26-16-0000.010501BESTUL JULIE C & STUART W TRFOR JULIE C BESTUL TRUST12806 DIAMOND PATHAPPLE VALLEY, MN 5512432-43-26-25-0000.04201BIALON MICHAEL GREGORY & BIALON DEBRA LIYNN13865 WOODHAVEN CIRFORT MYERS, FL 3390532-43-26-17-0000.00301BIGGAR WILLIAM & CHRISTINE709-2855 BLOOR ST WTORONTO, ON M&X 3A1CANADA32-43-26-24-0000.08801BLANCHETTE SCOTT PHILIPI37 CROSS CENTER RD # 152DENVER, NC 2803732-43-26-17-0000.03401BLISSMER FRED J + CHARMAINE M13400 PALMETTO GROVE DRFORT MYERS, FL 3390532-43-26-25-0000.05101BOBAK KENNETH M & JULIE A13736 WOODHAVEN CIRFORT MYERS, FL 3390532-43-26-13-07000.01401BOBEK BRIAN A + CALDWELL KATHLERA A2953 WILLOW RIDGE CTFORT MYERS, FL 3390529-43-26-13-07000.02001BOHNE BRIAN CHRISTIAN TRFOR BRIAN CHRISTIAN BOHNE TRUST2929 WILLOW RIDGE CTFORT MYERS, FL 3390532-43-26-14-0000A.02501BONGARD GARY JOSEPH TRFOR GARY JOSEPH BONGARD TRUST12470 SABAL POINT DR FORT MYERS, FL 3390532-43-26-16-0000.00101BOUREAULT NATHALIE + POUDRETTE ALAIN13861 WOODHAVEN CIR FORT MYERS, FL 3390532-43-26-25-0000.04101BOUREAULT NATHALIE + POUDRETTE ALAIN13861 WOODHAVEN CIR FORT MYERS, FL 3390532-43-26-14-0000.05001BOUNE RUE K & MARGARET E L/IZ719 FARWAY COVE CTFORT MYERS, FL 3390532-43-26-14-0000.05001BOUNDE RUE C K & MARGARET E L/IZ719 FARWAY COVE CTFORT MYERS, FL 3390532-43-26-14-0000.05001BOUNDE RUE C K & MARGARET E L/IZ719 FARWAY COVE CTFORT MYERS, FL 3390532-43-26-14-0000.05001BOUNDE RUE C K & MARGARET E L/IZ719 FARWAY COVE CTFORT MYERS, FL 3390532-43-26-17-0000.0280			
32-43-26-25-0000.04201BIALON MICHAEL GREGORY & BIALON DEBRA LYNN13865 WOODHAVEN CIRFORT MYERS, FL 3390532-43-26-17-0000.03001BIGGAR WILLIAM & CHRISTINE709-2855 BLOOR ST WTORONTO, ON M8X 3ALCANADA32-43-26-17-0000.08801BLANCHETTE SCOTT PHILIP137 CROSS CENTER RD # 152DENVER, NC 2803732-43-26-17-0000.03401BLISSMER FRED J + CHARMAINE M13400 PALMETTO GROVE DRFORT MYERS, FL 3390532-43-26-25-0000.05101BOBAK KENNETH M & JULIE A13736 WOODHAVEN CIRFORT MYERS, FL 3390529-43-26-13-07000.01401BOBAK KENNETH M & JULIE A13736 WOODHAVEN CIRFORT MYERS, FL 3390529-43-26-13-07000.01401BOBAK KENNETH M & JULIE A13736 WOODHAVEN CIRFORT MYERS, FL 3390529-43-26-13-07000.02001BOBAK KENNETH M & JULIE A13736 WOODHAVEN CIRFORT MYERS, FL 3390529-43-26-13-07000.02001BOBAK KENNETH M & JULIE A13736 WOODHAVEN CIRFORT MYERS, FL 3390529-43-26-13-07000.02001BOHNE BRIAN CHRISTIAN TRFOR BRIAN CHRISTIAN BOHNE TRUST2929 WILLOW RIDGE CTFORT MYERS, FL 3390529-43-26-13-07000.02001BONGARD GARY JOSEPH TRFOR GARY JOSEPH BONGARD TRUST13470 SABAL POINT DR FORT MYERS, FL 3390529-43-26-13-0000.04101BOUREAULT NATHALIE + POUDRETTE ALAIN13861 WOODHAVEN CIR FORT MYERS, FL 3390529-43-26-24-0000.05401BOWDY BRUCE K & MARGARET E L/IZ719 FARWAY COVE CTFORT MYERS, FL 3390529-43-26-17-0000.02801BRAMSON TODD D + JERILIYN E3391 BRANTLEY OAKS DRFORT MYERS, FL 3390529-43-26-17-0000.02801BRAMSON TODD D + JERILIYN E3391 BRANTLEY COM SCRF, FL 3390529-43-26-17-0000.02801BRANSEN W MARK TAFOR W MARK + AUDREY C BRASHER T			
32-43-26-17-0000.00301BIGGAR WILLIAM & CHRISTINE709-2855 BLOOR ST WTORONTO, ON M8X 3A1CANADA32-43-26-24-0000.08801BLANCHETTE SCOTT PHILIP137 CROSS CENTER RD # 152DENVER, NC 2803732-43-26-17-0000.03401BLISSMER FRED J + CHARMAINE M13400 PALMETTO GROVE DRFORT MYERS, FL 3390532-43-26-25-0000.05101BOBKK KENNETH M & JULIE LAI3736 WOODHAVEN CIRFORT MYERS, FL 3390529-43-26-13-07000.01401BOBKK BRIAN A + CALDWELL KATHLEEN A2953 WILLOW RIDGE CTFORT MYERS, FL 3390529-43-26-13-07000.02001BOHNE BRIAN CHRISTIAN TRFOR BRIAN CHRISTIAN BOHNE TRUST3292 WILLOW RIDGE CTFORT MYERS, FL 3390532-43-26-13-07000.02001BOHNE BRIAN CHRISTIAN TRFOR BRIAN CHRISTIAN BOHNE TRUST3292 WILLOW RIDGE CTFORT MYERS, FL 3390532-43-26-16-0000C.07001BOINGARD GARY JOSEPH TRFOR GARY JOSEPH BONGARD TRUST3470 SABAL POINT DR FORT MYERS, FL 3390532-43-26-16-0000C.07001BOUREAULT NATHALIE + POUDRETTE ALAIN13861 WOODHAVEN CIR FORT MYERS, FL 3390532-43-26-25-0000.04101BOUNDERAULT NATHALIE + POUDRETTE ALAIN13861 WOODHAVEN CIR FORT MYERS, FL 3390532-43-26-14-0000.05401BOUNDERAULT NATHALIE + POUDRETTE ALAIN13861 WOODHAVEN CIR FORT MYERS, FL 3390532-43-26-14-0000.05401BOUNDERAULT NATHALIE + POUDRETTE ALAIN13861 WOODHAVEN CIR FORT MYERS, FL 3390532-43-26-14-0000.05401BOUNDERAULT NATHALIE + POUDRETTE ALAIN13861 WOODHAVEN CIR FORT MYERS, FL 3390532-43-26-14-0000.05401BOUNDERAULT NATHALIE + POUDRETTE ALAIN13861 WOODHAVEN CIR FORT MYERS, FL 3390532-43-26-14-0000.05401BOUNDERAULT NATHALIE + POUDRETTE ALAIN13861 WOODHAVEN CIR FORT MYERS, FL 33905<			
32-43-26-24-0000.0880         1         BLANCHETTE SCOTT PHILIP137 CROSS CENTER RD # 152DENVER, NC 28037           32-43-26-17-0000.0340         1         BLISSMER FRED J + CHARMAINE M13400 PALMETTO GROVE DRFORT MYERS, FL 33905           32-43-26-25-0000.0510         1         BOBAK KENNETH M & JULIE A13736 WOODHAVEN CIRFORT MYERS, FL 33905           32-43-26-13-07000.0140         1         BOBEK BRIAN A + CALDWELL KATHLEEN A2953 WILLOW RIDGE CTFORT MYERS, FL 33905           29-43-26-13-07000.0200         1         BOHNE BRIAN CHRISTIAN TRFOR BRIAN CHRISTIAN BOHNE TRUST2929 WILLOW RIDGE CTFORT MYERS, FL 33905           32-43-26-13-07000.0200         1         BONGARD GARY JOSEPH BONGARD TRUST13470 SABAL POINT DR FORT MYERS, FL 33905           32-43-26-13-07000.0200         1         BONGARD GARY JOSEPH BONGARD TRUST13470 SABAL POINT DR FORT MYERS, FL 33905           32-43-26-13-07000.0200         1         BONGRARD GARY JOSEPH BONGARD TRUST13470 SABAL POINT DR FORT MYERS, FL 33905           32-43-26-13-0000.0400         1         BONGRARD GARY JOSEPH BONGARD TRUST13470 SABAL POINT DR FORT MYERS, FL 33905           32-43-26-25-0000.0410         1         BONGRARD STON DMEDINAH DRNEWBURGH, IN 47630           32-43-26-25-0000.0400         1         BONVER MAGARET E L/E12719 FAIRWAY COVE CTFORT MYERS, FL 33905           32-43-26-24-0000.04200         1         BONVER MAGARET E L/E12719 FAIRWAY COVE CTFORT MYERS, FL 33905           32-43-26-17-00000.0280         1 <td></td> <td></td> <td></td>			
32-43-26-25-0000.055101BOBAK KENNETH M & JULIE A13736 WOODHAVEN CIRFORT MYERS, FL 3390529-43-26-13-07000.01401BOBEK BRIAN A + CALDWELL KATHLEEN A2953 WILLOW RIDGE CTFORT MYERS, FL 3390529-43-26-13-07000.02001BOHNE BRIAN CHRISTIAN TRFOR BRIAN CHRISTIAN BOHNE TRUST2929 WILLOW RIDGE CTFORT MYERS, FL 3390523-43-26-14-0000A.02501BONGARD GARY JOSEPH TROR GARY JOSEPH BONGARD TRUST13470 SABAL POINT DR FORT MYERS, FL 3390532-43-26-16-0000C.00701BOSLER DEAN + KARENS700 MEDINAH DRNEWBURGH, IN 4763032-43-26-25-0000.04101BOUDREAULT NATHALIE + POUDRETTE ALAIN13861 WOODHAVEN CIR FORT MYERS, FL 3390532-43-26-24-0000.06401BOWDY BRUCE K & MARGARET E L/IZ719 FAIRWAY COVE CTFORT MYERS, FL 3390532-43-26-17-0000.02801BRAMSON TODD D + JERILIYN E3391 BRANTLEY OAKS DRFORT MYERS, FL 3390532-43-26-17-0000.02801BRENSHER W MARK TRFOR W MARK + AUDREY C BRASHER TRUST13460 PALMETTO GROVE DRFORT MYERS, FL 3390532-43-26-24-0000.01801BRENDLE HENRY S + LINDA C12684 FAIRWAY COVE CTFORT MYERS, FL 33905			
29-43-26-L3-07000.01401BOBEK BRIAN A + CALDWELL KATHLEEN A2953 WILLOW RIDGE CTFORT MYERS, FL 3390529-43-26-L3-07000.02001BOHNE BRIAN CHRISTIAN TRFOR BRIAN CHRISTIAN BOHNE TRUST2929 WILLOW RIDGE CTFORT MYERS, FL 3390532-43-26-L3-07000.02001BONGARD GARY JOSEPH TRFOR GARY JOSEPH BONGARD TRUST13470 SABAL POINT DR FORT MYERS, FL 3390532-43-26-L6-0000C.07001BOSLER DEAN + KARENS700 MEDINAH DRNEWBURGH, IN 4763032-43-26-25-00000.04101BOUDREAULT NATHALIE + POUDRETTE ALAIN13861 WOODHAVEN CIR FORT MYERS, FL 3390532-43-26-24-00000.06401BOWDV BRUCE K & MARGARET E L/E12719 FARWAY COVE CTFORT MYERS, FL 3390532-43-26-17-0000.02801BRAMSON TODD D + JERILYN E3391 BRANTLEY OAKS DRFORT MYERS, FL 3390532-43-26-24-0000.01801BRENSHE W MARK TRFOR W MARK + AUDREY C BRASHER TRUST13460 PALMETTO GROVE DRFORT MYERS, FL 3390532-43-26-24-0000.02801BRENDLE HENRY S + LINDA C12684 FAIRWAY COVE CTFORT MYERS, FL 3390532-43-26-24-0000.01801BRENDLE HENRY S + LINDA C12684 FAIRWAY COVE CTFORT MYERS, FL 33905	32-43-26-17-00000.0340	1	BLISSMER FRED J + CHARMAINE M13400 PALMETTO GROVE DRFORT MYERS, FL 33905
29-43-26-L3-07000.02001BOHNE BRIAN CHRISTIAN TRFOR BRIAN CHRISTIAN BOHNE TRUST2929 WILLOW RIDGE CTFORT MYERS, FL 3390532-43-26-14-0000A.02501BONGARD GARY JOSEPH TRFOR GARY JOSEPH BONGARD TRUST13470 SABAL POINT DR FORT MYERS, FL 3390532-43-26-16-0000C.00701BOSLER DEAN + KARENS700 MEDINAH DRNEWBURGH, IN 4763032-43-26-25-00000.04101BOUDREAULT NATHALIE + POUDRETTE ALAIN13861 WOODHAVEN CIR FORT MYERS, FL 3390532-43-26-26-00000.06401BOWDY BRUCE K & MARGARET E L/E12719 FAIRWAY COVE CTFORT MYERS, FL 3390532-43-26-16-0000A.02001BRAMSON TODD D + JERILY B331 BRANTLEY OAKS DRFORT MYERS, FL 3390532-43-26-17-0000.02801BRASHER W MARK TRFOR W MARK + AUDREY C BRASHER TRUST13460 PALMETTO GROVE DRFORT MYERS, FL 3390532-43-26-24-0000.01801BRENDLE HENRY S + LINDA C12684 FAIRWAY COVE CTFORT MYERS, FL 33905	32-43-26-25-00000.0510	1	BOBAK KENNETH M & JULIE A13736 WOODHAVEN CIRFORT MYERS, FL 33905
32-43-26-14-0000A.0250       1       BONGARD GARY JOSEPH TRFOR GARY JOSEPH BONGARD TRUST13470 SABAL POINT DR FORT MYERS, FL 33905         32-43-26-16-0000C.0070       1       BOSLER DEAN + KARENS700 MEDINAH DRNEWBURGH, IN 47630         32-43-26-25-00000.0410       1       BOUDREAULT NATHALLE + POUDRETTE ALAIN13861 WOODHAVE CIR FORT MYERS, FL 33905         32-43-26-26-00000.0640       1       BOWDY BRUCE K & MARGARET E L/E12719 FAIRWAY COVE CTFORT MYERS, FL 33905         32-43-26-16-0000A.0200       1       BRAMSON TODD D + JERILYN E3391 BRANTLEY OAKS DRFORT MYERS, FL 33905         32-43-26-17-0000.0280       1       BRASHER W MARK TRFOR W MARK + AUDREY C BRASHER TRUST13460 PALMETTO GROVE DRFORT MYERS, FL 33905         32-43-26-24-0000.0180       1       BRENDLE HENRY S + LINDA C12684 FAIRWAY COVE CTFORT MYERS, FL 33905	29-43-26-L3-07000.0140	1	BOBEK BRIAN A + CALDWELL KATHLEEN A2953 WILLOW RIDGE CTFORT MYERS, FL 33905
32-43-26-16-0000C.0070       1       BOSLER DEAN + KARENS700 MEDINAH DRNEWBURGH, IN 47630         32-43-26-25-00000.0410       1       BOUDREAULT NATHALIE + POUDRETTE ALAIN13861 WOODHAVEN CIR FORT MYERS, FL 33905         32-43-26-24-00000.0640       1       BOWDY BRUCE K & MARGARET E L/E12719 FAIRWAY COVE CTFORT MYERS, FL 33905         32-43-26-16-0000A.0200       1       BRAMSON TODD D + JERILYN E3391 BRANTLEY OAKS DRFORT MYERS, FL 33905         32-43-26-17-0000.0280       1       BRASHER W MARK TRFOR W MARK + AUDREY C BRASHER TRUST13460 PALMETTO GROVE DRFORT MYERS, FL 33905         32-43-26-24-00000.0180       1       BRENDLE HENRY S + LINDA C12684 FAIRWAY COVE CTFORT MYERS, FL 33905	29-43-26-L3-07000.0200	1	BOHNE BRIAN CHRISTIAN TRFOR BRIAN CHRISTIAN BOHNE TRUST2929 WILLOW RIDGE CTFORT MYERS, FL 33905
32-43-26-25-0000.0410       1       BOUDREAULT NATHALIE + POUDRETTE ALAIN13861 WOODHAVEN CIR FORT MYERS, FL 33905         32-43-26-24-0000.0640       1       BOWDY BRUCE K & MARGARET E L/E17219 FAIRWAY COVE CTFORT MYERS, FL 33905         32-43-26-16-0000A.0200       1       BRAMSON TODD D + JERILYN E3391 BRANTLEY OAKS DRFORT MYERS, FL 33905         32-43-26-17-0000.0280       1       BRASHER W MARK TRFOR W MARK + AUDREY C BRASHER TRUST13460 PALMETTO GROVE DRFORT MYERS, FL 33905         32-43-26-24-0000.0180       1       BRENDLE HENRY S + LINDA C12684 FAIRWAY COVE CTFORT MYERS, FL 33905			
32-43-26-24-00000.0640       1       BOWDY BRUCE K & MARGARET E L/E12719 FAIRWAY COVE CTFORT MYERS, FL 33905         32-43-26-16-0000A.0200       1       BRAMSON TODD D + JERILYN E3391 BRANTLEY OAKS DRFORT MYERS, FL 33905         32-43-26-17-00000.0280       1       BRASHER W MARK TRFOR W MARK + AUDREY C BRASHER TRUST13460 PALMETTO GROVE DRFORT MYERS, FL 33905         32-43-26-24-00000.0180       1       BRENDLE HENRY S + LINDA C12684 FAIRWAY COVE CTFORT MYERS, FL 33905			
32-43-26-16-0000A.02001BRAMSON TODD D + JERILYN E3391 BRANTLEY OAKS DRFORT MYERS, FL 3390532-43-26-17-0000.02801BRASHER W MARK TRFOR W MARK + AUDREY C BRASHER TRUST13460 PALMETTO GROVE DRFORT MYERS, FL 3390532-43-26-24-0000.01801BRENDLE HENRY S + LINDA C12684 FAIRWAY COVE CTFORT MYERS, FL 33905			
32-43-26-17-00000.02801BRASHER W MARK TRFOR W MARK + AUDREY C BRASHER TRUST13460 PALMETTO GROVE DRFORT MYERS, FL 3390532-43-26-24-00000.01801BRENDLE HENRY S + LINDA C12684 FAIRWAY COVE CTFORT MYERS, FL 33905			
32-43-26-24-00000.0180 1 BRENDLE HENRY S + LINDA C12684 FAIRWAY COVE CTFORT MYERS, FL 33905			
32-43-26-14-0000B.0200 1 BRENNEMAN ROBERT & MARIA TRFOR BRENNEMAN FAMILY LIVING TRUST13526 CITRUS CREEK CTFORT MYERS, FL 33905			
	32-43-26-14-0000B.0200	1	BRENNEMAN RUBERT & MARIA TRFOR BRENNEMAN FAMILY LIVING TRUST13526 CITRUS CREEK CTFORT MYERS, FL 33905

Strap	ERU's	Owner
28-43-26-L4-44000.0980	1	BREWSTER JOHN STEVENS & BREWSTER BRENDA K406 LEGACY DRHERRIN, IL 62948
32-43-26-L2-26000.0150	1	BRIAN FARRO 2017 TRUST +SHELLEY CARTER 2017 TRUST757 WILLOW LAKE RDDISCOVERY BAY, CA 94505
32-43-26-14-0000A.0110	1	BROGAN CHARLES E JR1038 HUNTERS PATHLANCASTER, PA 17601
29-43-26-L3-41000.0130	1	BROSKY JAMES J & BROSKY CHRISTINA M13820 WILLOW HAVEN CTFORT MYERS, FL 33905
32-43-26-16-0000C.0250	1	BROWN PAUL M + ELIZABETH BIRKMEIER BROWN TRUST13375 WHISPERING OAKS DRFORT MYERS, FL 33905
29-43-26-16-0000B.0180	1	BROWN ROBERT E + LYDIA R3230 BRANTLEY OAKS DRFORT MYERS, FL 33905
32-43-26-24-00000.0540	1	BRUCE A + CAROLYN A HUNT TRUST43055 WHISPERING PINES PATHCOLOMA, MI 49038
32-43-26-16-0000D.0120	1	BRUMMER JOHN C & MARY C TRFOR JOHN C & MARY C BRUMMER TRUST3511 CEDAR HAMMOCK VIEW CTFORT MYERS, FL 33905
29-43-26-L3-07000.0060	1	BURNHAM JOHN F & SUSAN A2985 WILLOW RIDGE CTFORT MYERS, FL 33905
32-43-26-24-00000.0070	1	BURNS KEVIN G + SUELY S12624 FAIRWAY COVE CTFORT MYERS, FL 33905
32-43-26-L2-26000.0130	1	BURT RODNEY FRANCIS TRFOR RODNEY FRANCIS + LEEANN BURT TRUST13513 TORREY WAYFORT MYERS, FL 33905
29-43-26-L3-07000.0150	1	BUTLER ROBERT S & CHERYL A6596 CHATSWORTH DRSHELBY TOWNSHIP, MI 48316
32-43-26-16-0000D.0380	1	BUZZARD CAROL J3620 CEDAR HAMMOCK VIEW CTFORT MYERS, FL 33905
32-43-26-24-00000.0190	1	BUZZELL TERRY A + KATHLEEN TRFOR TERRY A BUZZELL TRUST +FOR KATHLEEN T BUZZELL TRUST2663 BRAEBURN LN SWROCHESTER, MN 55902
29-43-26-L3-44000.0730	1	CADY JOHN WESLEY & WIMBUSH-CADY PAMELA MAY13733 MAGNOLIA ISLE DRFORT MYERS, FL 33905
32-43-26-16-0000C.0310	1	CALLAREMI MICHAEL P & CALLAREMI LELA M137 LAKEND RDNEWFOUNDLAND, NJ 07435
29-43-26-L3-44000.0760	1	CAMPBELL THERESA EVELYN + PADGETT HOWARD STANLEY JR13745 MAGNOLIA ISLE DRFORT MYERS, FL 33905
29-43-26-L3-07000.0250	1	CANCELLIERI STEVEN & CANCELLIERI LINDA MARIE45 MILLBROOK RDBEVERLY, MA 01915
32-43-26-16-0000B.0250	1	CANNING AIDAN704-350 N FRONT STSARNIA, ON N7T 0A1CANADA
29-43-26-L3-45000.2590	1	CAPLAN MARTIN KEVIN + CAPLAN LIGIA CORINA RUEDA DEPO BOX 5095BELLAIRE, TX 77402
32-43-26-25-00000.0360	1	CARLO JOHN B & BRAWDY-CARLO AMY M33 BRANTLEY WAYPENFIELD, NY 14526
32-43-26-24-00000.0300	1	CARROLL FRANCIS E & CARROLL BARBARA A12780 FAIRWAY COVE CTFORT MYERS, FL 33905
32-43-26-14-0000B.0080	1	CARTER KENNETH W + MARY E TRFOR KENNETH + MARY CARTER TRUST13515 CITRUS CREEK CTFORT MYERS, FL 33905
32-43-26-16-0000B.0010	1	CHAPMAN TRISTAN G + DONNA3340 BRANTLEY OAKS DRFORT MYERS, FL 33905
32-43-26-24-00000.0390	1	CHEN STEWART M& PATRICIA D12816 FAIRWAY COVE CTFORT MYERS, FL 33905
32-43-26-25-00000.0540	1	CHIESTINGTHY W& LORI3748 WOODHAVEN CIRFORT MYERS, FL33905
29-43-26-L3-43000.0470	1	CHILDS AND DEAN EDWARD JR & TEWELL MELISSA ELIZABETHZIGS A MBLEWIND DRFORT MYERS, FL 33905
32-43-26-25-00000.0380	1	CHOLSA MARIE LE WARD JA & TEWELLSAR CLARBETRIZUS ANNOLEWIND CHON INTERS, FL 33303 CHOLSA MARIE LE WARTERS PETER D13849 WOODHAVEN CIRFORT MYERS, FL 33905
32-43-26-24-00000.0140	1	CHOLDOIR GREGORY J & CHOLDOIR MARY KAY12660 FAIRWAY COVE CTFORT MYERS, FL 33905
32-43-26-16-0000D.0240	1	CHUCK STEPHEN M + DENISE D3430 CEDAR HAMMOCK VIEW CITORT MYERS, FL 33905
	1	
32-43-26-16-0000D.0180	1	CIFOLELLI RUDOLFO D TRFOR RUDOLFO D CIFOLELLI INTER VIVOS TRUST 3451 CEDAR HAMMOCK VIEW CTFORT MYERS, FL 33905 CISEWSKI WALTER G III TRFOR WALTER G CISEWSKI III TRUST17008 PROSPECT PLWAYZATA, MN 55391
32-43-26-16-0000B.0140	-	
28-43-26-L4-44000.0950	1 1	COBB CAROLYN CAMPBELL & LOFTUS PATRICIA ANNAI3805 MAGNOLIA ISLE DRFORT MYERS, FL 33905
32-43-26-25-00000.0530	-	COLQUITT BARBRA L TRFOR BARBRA COLQUITT TRUST13744 WOODHAVEN CIRFORT MYERS, FL 33905
32-43-26-25-00000.0090	1	CONN DONN CARLOS & CONN PATRICIA ROAKES L/E13733 WOODHAVEN CIRFORT MYRERS, FL 33905
32-43-26-25-00000.0100	1	CONTRUCCI THOMAS MICHAEL & CONTRUCCI VICTORIA RAEFRANCESI3737 WOODHAVEN CIRFORT MYERS, FL 33905
29-43-26-L3-45000.2580	1	COOGAN TIMOTHY PATRICK & COOGAN JILL BERRY13662 EDGEWATER TRACE DRFORT MYERS, FL 33905
32-43-26-17-00000.0130	1	COONS DENIS J13571 PALMETTO GROVE DRFORT MYERS, FL 33905
32-43-26-L1-4000C.0160	1	COREY PATRICIA A TRFOR PATRICIA A COREY TRUST13466 WHISPERING OAKS DRFORT MYERS, FL 33905
32-43-26-25-00000.0210	1	CORTNER GARY J & MEIER CAROLYN R13781 WOODHAVEN CIRFORT MYERS, FL 33905
32-43-26-L2-26000.0030	1	CORTRIGHT CARMEN M & CARL W13546 TORREY WAYFORT MYERS, FL 33905
32-43-26-14-0000B.0270	1	CRAIG CHARLES W JR + LINDA M13456 CITRUS CREEK CTFORT MYERS, FL 33905
32-43-26-25-00000.0630	1	CREW DOUGLAS & NANCY105 W SOUTHBAY DRCHILLICOTHE, IL 61523
28-43-26-L4-44000.1120	1	CRITTENDEN BRUCE ALLEN & CRITTENDEN DEBORAH LYNN13881 MAGNOLIA ISLE DRFORT MYERS, FL 33905
32-43-26-L2-26000.0190	1	CROESSMANN ROBERT W13537 TORREY WAYFORT MYERS, FL 33905
29-43-26-L3-44000.0660	1	CRUNDWELL JACK L & LOREN 113705 MAGNOLIA ISLE DRFORT MYERS, FL 33905
29-43-26-L3-07000.0330	1	CULBERSON PHILIP PIERRE & CULBERSON TRACI LYNN2940 WILLOW RIDGE CTFORT MYERS, FL 33905
32-43-26-24-00000.0320	1	CULLEY KAREN L213 SOUTHERN VALLEY CTMARS, PA 16046
29-43-26-L3-44000.0810	1	CUOCO CARL & CARTWRIGHT JANICE MARY13765 MAGNOLIA ISLE DRFORT MYERS, FL 33905
32-43-26-16-0000B.0030	1	CUPPLES NANCY L TRFOR NANCY L CUPPLES TRUST3320 BRANTLEY OAKS DRFORT MYERS, FL 33905
32-43-26-14-0000A.0050	1	CURRAN SUSAN M + DANIEL J TRFOR SUSAN M + DANIEL J CURRAN TRUST13441 SABAL POINT DRFORT MYERS, FL 33905
32-43-26-L2-26000.0250	1	CURTIS GARY R TRFOR GARY R CURTIS TRUST13553 TORREY WAYFORT MYERS, FL 33905
32-43-26-24-00000.0130	1	CYWIN JANET A TRFOR JANET A CYWIN TRUST12656 FAIRWAY COVE CTFORT MYERS, FL 33905
32-43-26-14-0000A.0280	1	DALEY STEVEN W22 HALCYON CLOSEOXSHOTTUNITED KINGDOM
29-43-26-L3-45000.2660	1	DALTON JOSEPH GAIL & DALTON KAREN DENISE2011 PEBBLE BEACH DRIVENEWBURGH, IN 47630
32-43-26-L2-26000.0220	1	DALY PATRICIA P13543 TORREY WAYFORT MYERS, FL 33905
32-43-26-L2-26000.0260	1	DANIEL DOUGLAS & DIANA13557 TORREY WAYFORT MYERS, FL 33905
32-43-26-14-0000B.0210	1	DANZ THOMAS H & ANGELA47 MARILYN STEAST ISLIP, NY 11730
32-43-26-24-00000.0360	1	DE LA MATER DAVID G + DEBORAH 12804 FAIRWAY COVE CTFORT MYERS, FL 33905
32-43-26-L2-26000.0050	1	DEEG LEONARD H & KATHLEEN T TRFOR DEEG TRUST11174 WINE PALM RDFORT MYERS, FL 33966
32-43-26-14-0000B.0130	1	DEFIGUEIREDO JULIO & DEFIGUEIREDO DEBORAH13616 CITRUS CREEK CTFORT MYERS, FL 33905
32-43-26-19-00000.0030	1	DEICHMANN MATTHEW J TRFOR DEICHMANN-MILLER TRUST165 HIGHWAY EEWINFIELD, MO 63389
	1	DEL SAVIO ROBERT B & DEL SAVIO CAMILLE C 13810 WILLOW HAVEN CTFORT MYERS, FL 33905
29-43-26-L3-41000.0120		

Strap	ERU's	Owner
29-43-26-L3-42000.0260	1	DENNIS M + PATRICIA M GAYLE TR13825 WILLOW HAVEN CTFORT MYERS, FL 33905
32-43-26-19-00000.0360	1	DESKIN RANDY TR +ADOFF ARLENE B TRFOR RANDY DESKIN +ARLENE B ADOFF LIVING TRUST4021 OTTER BEND CIR FORT MYERS, FL 33905
29-43-26-L3-07000.0290	1	DIETZ TERRY P & MILLER JILL ANN2904 WILLOW RIDGE CTFORT MYERS, FL 33905
32-43-26-24-00000.0430	1	DIFILIPPI JOSEPH & VENEZIANO EDWARD2149 WALNUT STBALDWIN, NY 11510
29-43-26-L3-07000.0120	1	DIGRAVINA JOHN & MARY BETH2961 WILLOW RIDGE CFORT MYERS, FL 33905
32-43-26-16-0000C.0190	1	DITTMAN GARY & KATHRYN13455 WHISPENING OAKS DRFORT MYERS, FL 33905
32-43-26-14-0000B.0020	1	DODENHOFF WILLIAM A + CINDI R13415 CITRUS CREEK CTFORT MYERS, FL 33905
29-43-26-L3-43000.0360 29-43-26-L3-44000.0750	1 1	DOGHMAN MOHAMAD I & MARY K2998 AMBLEWIND DRFORT MYERS, FL 33905 DONOHUE JOSEPH JAMES & BOROWSKY ALICE SUE13741 MAGNOLIA ISLE DRFORT MYERS, FL 33905
32-43-26-L2-26000.0020	1	DOMONDE JOSEPH JANES & BURGWONT ALLE SUELVAL INAGNULIA ISLE DAPONT INTERS, FL 35905 DOOMS RODNEY L& KAREN B13550 TORREY WALFFORT INTERS, FL 33005
32-43-26-16-0000B.0210	1	DORCEY JOSHUA O TRFOR WILLEM DE DEUGD TRUST3231 BRANTLEY OAKS DRFORT MYERS, FL 33905
32-43-26-19-00000.0160	1	DOTI KIMBERIY A L/E130 DEMING LITERE HAUTE, IN 47803
29-43-26-L3-41000.0010	1	DOUGLAS M MADEL 2013 TRUST +JEAN A MADEL 2013 TRUST13700 WILLOW HAVEN CTFORT MYERS, FL 33905
29-43-26-L3-41000.0220	1	DOWELI SUSAN E L/E13861 WILLOW HAVEN CFORT MYERS, FL 33905
32-43-26-17-00000.0260	1	DOYLE JULIE L +BAUMEISTER WILLIAM A J/T13510 PALMETTO GROVE DRFORT MYERS, FL 33905
32-43-26-17-00000.0250	1	DRAUDE FRANCIS & CARMINE13530 PALMETTO GROVE DRFORT MYERS, FL 33905
32-43-26-24-00000.0470	1	DRIMONES ANTHONY W & DRIMONES GEORGIA TRFOR ANTHONY & GEOGIA DRIMONES TRUST12801 FAIRWAY COVE CTFORT MYERS, FL 33905
29-43-26-L3-07000.0300	1	DRZYMALA JAMES & ANISSA LEA2910 WILLOW RIDGE CTFORT MYERS, FL 33905
32-43-26-24-00000.0850	1	DUANE O STEINER TRUST +MELANIE ANN STEINER TRUST12633 FAIRWAY COVE CTFORT MYERS, FL 33905
32-43-26-L2-26000.0120	1	DUECKER PETER L & GAIL TRFOR PETER L & GAIL DUECKER TRUST13509 TORREY WAYFORT MYERS, FL 33905
32-43-26-16-0000A.0020	1	DUNCAN DANNY & JEANNE L426 COBBLESTONE BLVDSCOTT DEPOT, WV 25560
32-43-26-19-00000.0220	1	DUNLAP PAMELA H + SHELTON JOHN W4040 OTTER BEND CIRFORT MYERS, FL 33905
29-43-26-L3-07000.0040	1	DUVALL RONALD L & KATHY L L/E2991 WILLOW RIDGE CTFORT MYERS, FL 33905
32-43-26-16-0000A.0070	1	DYKSTRA J ROBERT3450 BRANTLEY OAKS DRFORT MYERS, FL 33905
32-43-26-17-00000.0230	1	EDELMANN MARK W + NEVILLE JULIE L13542 PALMETTO GROVE DRFORT MYERS, FL 33905
32-43-26-16-0000D.0080	1	EDER JOHN C TR +FOR JOHN C EDER TRUST +EDER JANICE M TRFOR JANICE M EDER TRUSTPO BOX 39SPRING GROVE, IL 60081
32-43-26-14-0000B.0140	1	EHLERT GREGG D & KIM H13606 CITRUS CREEK CTFORT MYERS, FL 33905
29-43-26-L3-07000.0410	1	ELLEFSON JAMES D & CINDY R TRFOR JAMES D + CINDY R ELLEFSON TRUST2990 WILLOW RIDGE CTFORT MYERS, FL 33905
29-43-26-L3-43000.0480	1	ERMEL JOHN L & IGLESIAS JULIO10 SAUBLE WOODS CRESENT SAUBLE BEACH, ON NOH 2GOCANADA
32-43-26-24-00000.0650	1	ESPELAND JAMES A + JULIE C815 MARSHALL AVEHENNING, MN 56551
32-43-26-25-00000.0710 29-43-26-L3-41000.0160	1 1	ESSENMACHER MICHAEL + ALLISON13878 WOODHAVEN CIRFORT MYERS, FL 33905 ESTEVEZ FRANCISCO J & ESTEVEZ MARIA C TRFOR ESTEVEZ TRUST13880 WILLOW HAVEN CTFORT MYERS, FL 33905
32-43-26-16-0000D.0290	1	ESTEVEZ FRANCISCU J & ESTEVEZ MARIA C TROR ESTEVEZ TRUSTISSBU WILLOW HAVEN CIFORT MITERS, FL 35905 EVANOKA JOHN S + KAREN L3490 CEDAR HAMMOCK VIEW CTFORT MYERS, FL 33905
32-43-26-16-0000D.0290 32-43-26-14-0000B.0050	1	EVASHAVIK GIRARD N.E K CASUL A320 CURCHILE RAMINOCK VIEW CITORI INTERS, FL 53905 EVASHAVIK GIRARD N.E K CASUL A322 CURCHILE RAPITSBURGH, PA 15235
32-43-26-16-0000C.0280	1	EXECUTIVE FAVO LLC8301 JANE ST UNIT 1/AUSTAN, ON L4K SP3CANADA
32-43-26-25-00000.0650	1	EXECUTE TIMOTHY D & EVRICH KATHLEEN C TRFOR KATHLEEN C + TIMOTHY D EVRICH TRUST13836 WOODHAVEN CIRFORT MYERS, FL 33905
32-43-26-14-0000B.0010	1	FABINSKI RICHARD + NANCY L7278 W AVAIN CT FRANKLIN, WI 53132
32-43-26-16-0000C.0210	1	FALCIONE AARON & SLOANE101 S FRANKLIN AVE MARGATE CITY, NJ 08402
32-43-26-24-00000.0080	1	FALLS LISA M + JOHN A12628 FAIRWAY COVE CTFORT MYERS, FL 33905
32-43-26-17-00000.0050	1	FALVY JOHN F + DAHLYNN M8033 CAMDEN WAYCANFIELD, OH 44406
29-43-26-L3-43000.0040	1	FANNIN MICHAEL RAY & JACKSON JILL RAE13850 AMBLEWIND COVE WAYFORT MYERS, FL 33905
32-43-26-16-0000B.0120	1	FAY ANTHONY JOSEPH & FAY KRISTINE M L/E13305 ARLINGTON HAMMOCK CTFORT MYERS, FL 33905
32-43-26-16-0000D.0110	1	FELD ALAN S & KATHRYN B3521 CEDAR HAMMOCK VIEW CTFORT MYERS, FL 33905
28-43-26-L4-44000.0910	1	FIER ZACHARY T & FIER MICHELLE MANNING3120 PRESERVES EDGE CTFORT MYERS, FL 33905
32-43-26-19-00000.0150	1	FIORE JAMES A + ARLEEN P3962 OTTER BEND CIRFORT MYERS, FL 33905
29-43-26-L3-45000.2620	1	FISHER BRADLEY J & LISA A13632 EDGEWATER TRACE DRFORT MYERS, FL 33905
32-43-26-19-00000.0050	1	FIX RALPH & EVA TRFOR RALPH HAROLD + EVA L FIX TRUST3840 OTTER BEND CIRFORT MYERS, FL 33905
32-43-26-L2-26000.0170	1	FLESHMAN ROBERT L & LORI E TRFOR ROBERT L + LORI E FLESHMAN TRUST13529 TORREY WAYFORT MYERS, FL 33905
32-43-26-16-0000D.0100	1	FLICKINGER JOHN D + CATHERINE5612 FOGGY LINROCKVILLE, MD 20855
29-43-26-L3-45000.2640	1	FLOOD DONNA LEE13620 EDGEWATER TRACE DRFORT MYERS, FL 33905
32-43-26-25-00000.0220	1	FOBART DAVID & CANDACE13785 WOODHAVEN CIRFORT MYERS, FL 33905
32-43-26-25-00000.0010	1	FORD JOHN R & KATHLEEN TI3701 WOODHAVEN CIRFORT MYERS, FL 33905
32-43-26-24-00000.0870	1	FORTESCUE JAMES + EILEEN EZ HEWISON CTAJAX, ON LIT 3X7CANADA
32-43-26-14-0000A.0010	1	FRIEDMAN CHRISTINE + BEERS BARBARA ANN143 SCHOOL STCONCORD, NH 03301
32-43-26-24-00000.0290 32-43-26-14-0000B.0070	1 1	FROST DONNA A & EUGENE K JR12776 FAIRWAY COVE CTFORT MYERS, FL 33905 FUCCI JOHN F & BETTY J TRFOR FUCCI FAMILY TRUST13495 CITRUS CREEK CTFORT MYERS, FL 33905
29-43-26-L3-44000.0710	1	FUCCI JOHN F & BEITY J TRFOR FUCCI FAMILY TRUST13495 CITRUS CREEK CIFORT MYERS, FL 33905 FUNK DAVID J & LEAH T TRFOR DAVID J & LEAH T FUNK TRUST13725 MAGNOLIA ISLE DRFORT MYERS, FL 33905
32-43-26-24-00000.0100	1	FOINC DAVID 3 & LEART FLIKTOR DAVID 3 & LEART FLIKTIR TRUST L3723 MAGNULLA SLED DAFORT MITERS, FL 33905 GADBOIS CHRISTOPHER & GADBOIS SEVASTI 12642 FAIRWAY COVE CTFORT MYERS, FL 33905
29-43-26-L3-07000.0230	1	GADOUS CHIER & GADOUS SEVACILLOUZ PRIMAR COVE LITONI INTERS, FL35003 GADOUS REE R & BECKWITH PATRICIA BI MORAY LANE IPSWICH, MA 01938
32-43-26-L2-26000.0080	1	GALASI DAVID J & JANET L2236 HUNTERS POINT RDNISSWA, MN 56468
32-43-26-24-00000.0630	1	GALLAGHER ANDREW J& MARY 112723 FAIRWAY COVE CTFORT MYERS, FL 33905
32-43-26-14-0000B.0290	1	GALLIMORE MICHAEL 1185 RUBY CTCHRISTIANSBURG, VA 24073
32-43-26-14-0000B.0110	1	GAMBARDELLA HENRY M + GAMBARDELLA TAMARA A29 RED CEDAR LN NORTH PROVIDENCE, RI 02904
32-43-26-L2-26000.0210	1	GARCIA DOUGLAS R & GARCIA DEBORAH R13541 TORREY WAYFORT MYERS, FL 33905

Strap	ERU's	Owner
32-43-26-16-0000C.0260	1	GARDENER JAMES H & GARDENER MARILYN F13355 WHISPERING OAKS DRFORT MYERS, FL 33905
32-43-26-25-00000.0190	1	GARRATT DAVID M & THERESA H13773 WOODHAVEN CIRFORT MYERS, FL 33905
29-43-26-L3-43000.0430	1	GARVEY EDWARD P & KELLEY A30980 N LAKES CTLINDSTROM, MN 55045
32-43-26-19-00000.0250	1	GAUTHIER JOHN M & SUELLEN M3881 OTTER BEND CIRFORT MYERS, FL 33905
29-43-26-L3-44000.0740	1	GENE DANIEL MYERS TRUST +JEANETTE E MYERS TRUST13737 MAGNOLIA ISLE DRFORT MYERS, FL 33905
2-43-26-24-00000.0490	1	GEORGE M MARKO TRUST12787 FAIRWAY COVE CTFORT MYERS, FL 33905
2-43-26-19-00000.0300	1	GERLACH RICHARD R + TERRI ANN3931 OTTER BEND CIRFORT MYERS, FL 33905
32-43-26-25-00000.0070	1	GESZLER DAVID MARK & AMY JO13725 WOODHAVEN CIRFORT MYERS, FL 33905
29-43-26-L3-43000.0100	1	GIANCOLA KEVIN G & GIANCOLA CHRISTINE H13910 AMBLEWIND COVE WAYFORT MYERS, FL 33905
32-43-26-14-0000A.0200	1	GIBSON CHARLES & JENNIFER TRFOR C & J GIBSON TRUST13500 SABAL POINT DRFORT MYERS, FL 33905
29-43-26-L3-45000.2680	1	GIBSON FRANK JAMES & GIBSON LEIGH ANN13617 EDGEWATER TRACE DRFORT MYERS, FL 33905
32-43-26-16-0000C.0120	1	GILLENWATER WILLIAM E III & GILLENWATER NORMA M13420 WHISPERING OAKS DRFORT MYERS, FL 33905
32-43-26-16-0000D.0130	1	GILLIS JUNE D TRFOR JUNE GILLIS TRUST3501 CEDAR HAMMOCK VIEW CTFORT MYERS, FL 33905
32-43-26-25-00000.0180	1	GIVENS RYAN CHARLES & GIVENS AMY CHRISTINE2891 121ST CT NEBLAINE, MN 55449
29-43-26-L3-07000.0320	1	GLANVILL PETER ALAN3721 PEBBLEBROOK RIDGE CTAPT 202FORT MYERS, FL 33905
32-43-26-16-0000D.0220	1	GOFF GREG + BERNADETTE120 WEST MERION AVEPLEASANTVILLE, NJ 08232
32-43-26-L2-26000.0180	1	GORG ROBERT & SUSAN7357 QUEENSLAND LANE NMAPLE GROVE, MN 55311
29-43-26-L3-43000.0240	1	GORSUCH MARY SUSAN & SCHLESINGER LISA LURESE L/E13921 AMBLEWIND COVE WAYFORT MYERS, FL 33905
32-43-26-19-00000.0410	1	GOWER EDWARD & KEZELIS ELENA4091 OTTER BEND CIRFORT MYERS, FL 33905
32-43-26-16-0000D.0350	1	GRADER RONALD J & MARY E TRFOR GRADER FAMILY TRUST3592 CEDAR HAMMOCK VIEW CTFORT MYERS, FL 33905
32-43-26-25-00000.0290	1	GRAF SUSAN I & THOMAS G TRFOR SUSAN I GRAF TRUST13813 WOODHAVEN CIRFORT MYERS, FL 33905
32-43-26-24-00000.0740	1	GRAHAM DAVID G12677 FAIRWAY COVE CTFORT MYERS, FL 33905
32-43-26-16-0000D.0280	1	GRANDE-ENDER MARGARET & ENDER GARY ROBERT3480 CEDAR HAMMOCK VIEW CTFORT MYERS, FL 33905
32-43-26-L2-45000.2500	1	GRANGE MARK L& AMY M13720 EDGEWATER TRACE DRFORT MYERS, FL 33905
32-43-26-19-00000.0100	1	GRANT MALENE PURH & EDWIN S TRFOR GRANT FAMILY TRUSTA33 TINNAN AVEFRANKLIN, TN 37067
32-43-26-25-00000.0280	1	GRAYBELE DNA B & GRAYBEAL KENNETH RAY13809 WOODHAVEN CIRFORT MYERS, FL 3305
32-43-26-16-0000C.0300	1	GRECO MARK L & SABRINA A111 S SUFFOLK AVE VENTNOR CITY, NJ 08406
29-43-26-L3-07000.0380	1	GREEN HANK PERCY & GREEN NICOLE DEGROOT2960 WILLOW RIDGE CTFORT MYERS, FL 33905
32-43-26-16-0000D.0040	1	GREENWAAD GLEN ELAT & GREENWOOD SUZANNEIGS EDAR RIGGE WATA FOLLETTE, TN 37766
32-43-26-24-00000.0730	1	GREEG JANE ELLEN TROF GREEG MUOD SUZAINELISO CLUAR NODE WALLA FOLCE IT, IN 37/00 GREEG JANE ELLEN TROF GREEG FUNDID A TUST 24 BALLANTRAE RDSTOUPFULLE, ON LAA 1/MSCANADA
32-43-26-19-00000.0730	1	GROOM SE ELLEN I AFON ONE OF FOUND I INDI OF ADALANI ING DO INDI OUT DA DISCONTADA GROOMES DIANE CATHERINESZS WATER ST SW UNIT 414WASHINGTON, DC 201024
32-43-26-19-00000.0210	1	GROSS FAMILY TRUST +PHILLIPS GENE E & PATRICIA6210 N LAKESIDE DRMADISON, SD 57042
32-43-26-L2-26000.0110 29-43-26-L3-41000.0140	1 1	GROSS THOMAS J & GROSS CHRISTINE A TRFOR THOMAS & CHRISTINE GROSS TRUST910 COUNTRY CLUB WAYFOND DU LAC, WI 54935 GRUBE MICHAELK & RHONDA S13830 WILLOW HAVEN CTFORT MYERS, FL 33905
32-43-26-24-00000.0720	1	GUARIGLIA JOSEPH A & GUARIGLIA LINDA 112685 FAIRWAY COVE CTFORT MYERS, FL 33905
29-43-26-L3-07000.0370	1	GUARINO ANTONIO & CECILIAS FINGLAND CRESCENTWATERDOWN, ON L88 058CANADA
32-43-26-24-00000.0230	1	HAGEN STEVEN) & ALICE L TRFOR HAGEN FAMILY TRUST12730 FAIRWAY COVE CTFORT MYERS, FL 33905
32-43-26-14-0000A.0270	1	HAINES KERRY SCAFELLA13450 SABAL POINT DRFORT MYERS, FL 33905
32-43-26-17-00000.0200	1	HAKES H WARD & ELLEN L TRFOR HAKES TRUST13560 PALMETTO GROVE DRFORT MYERS, FL 33905
32-43-26-19-00000.0320	1	HALLMAN DAWN MARIE + HALLMAN ROBERT Q3951 OTTER BEND CIRFORT MYERS, FL 33905
32-43-26-24-00000.0150	1	HALLMAN KIRIE L & THOMAS J12664 FAIRWAY COVE CTFORT MYERS, FL 33905
32-43-26-19-00000.0450	1	HANLON SHAWN J + STEPHANIE ANN11 MOUNT CARTER DRGORHAM, NH 03581
32-43-26-14-0000B.0030	1	HARBIN GERALD L & HARBIN JENNIFER K13425 CITRUS CREEK CTFORT MYERS, FL 33905
32-43-26-25-00000.0590	1	HARDING JEFFREY EDMUND & HARDING HEATHER C13792 WOODHAVEN CIRFORT MYERS, FL 33905
32-43-26-14-0000A.0150	1	HARRIS DOLORES JEAN TRFOR DOLORES JEAN HARRIS TRUST13541 SABAL POINT DRFORT MYERS, FL 33905
32-43-26-24-00000.0760	1	HARTLEY PETER W + LORI A12669 FAIRWAY COVE CTFORT MYERS, FL 33905
29-43-26-L3-07000.0100	1	HARTUNG ROBERT S & HARTUNG KATHLEEN B2969 WILLOW RIDGE CTFORT MYERS, FL 33905
29-43-26-L3-07000.0280	1	HARTZELL KEVIN J & MARY E2900 WILLOW RIDGE CTFORT MYERS, FL 33905
32-43-26-14-0000B.0160	1	HATJIOANNOU JASON T & HATJIOANNOU KATHRYN DIGREGORIO TRFOR JASON T + KATHRYN DIGREGORIO HATJIOANNOU TRUST1930 VILLA CT JOHNSON CITY, TN 37615
32-43-26-14-0000B.0120	1	HAVERON WILLIAM E + JEANNE13555 CITRUS CREEK CTFORT MYERS, FL 33905
32-43-26-17-00000.0180	1	HAWKINS CARL & LINDA L/E13570 PALMETTO GROVE DRFORT MYERS, FL 33905
32-43-26-24-00000.0830	1	HAWKINS WILLIAM F JR12641 FAIRWAY COVE CT FORT MYERS, FL 33905
29-43-26-L3-07000.0010	1	HAYDEN THOMAS A & SHARON P2999 WILLOW RIDGE CTFORT MYERS, FL 33905
32-43-26-14-0000A.0060	1	HAYNES HOWARD & MARY13451 SABAL POINT DRFORT MYERS, FL 33905
29-43-26-L3-43000.0490	1	HENDERSON GREGORY J & HENDERSON ROSLYN2955 AMBLEWIND DRFORT MYERS, FL 33905
29-43-26-L3-43000.0220	1	HENLE JOANNE M13951 AMBLEWIND COVE WAYFORT MYERS, FL 33905
32-43-26-16-0000D.0230	1	HENRICH DONALD H + CYNTHIA L3410 CEDAR HAMMOCK VIEW CTFORT MYERS, FL 33905
32-43-26-19-00000.0180	1	HERR MICHAEL A & SHARON M TRFOR MICHAEL + SHARON HERR TRUST3990 OTTER BEND CIRFORT MYERS, FL 33905
29-43-26-L3-43000.0130	1	HEYWOOD WILLIAM & NORMA13940 AMBLEWIND COVE WAYFORT MYERS, FL 33905
32-43-26-14-0000A.0180	1	HICKEY DARLENE SUE & HICKEY MARK ALBERT8239 CRACKLING FIRE DRGAINESVILLE, VA 20155
29-43-26-L3-07000.0310	1	HICKEY JEREMY CHAD & HICKEY TAMMY BRADY2920 WILLOW RIDGE CTFORT MYERS, FL 33905
32-43-26-24-00000.0920	1	HIGGINS EDNA F12605 FAIRWAY COVE CTFORT MYERS, FL 33905
32-43-26-L2-26000.0240	1	HIKADE CHRISTOPHER R & HIKADE LAURA A TRFOR CHRISTOPHER R & LAURA K HIKADE TRUST13549 TORREY WAYFORT MYERS, FL 33905

Strap	ERU's	Owner
32-43-26-25-00000.0580	1	HOFSTETTER JOANNE13788 WOODHAVEN CIRFORT MYERS, FL 33905
32-43-26-25-00000.0550	1	HOLLOWAY JOHN C & CAROL J13754 WOODHAVEN CIRFORT MYERS, FL 33905
32-43-26-17-00000.0110	1	HOUSE KENDALL L + VICKIE L2231 HAMPTON CT LIMA, OH 45805
29-43-26-L3-07000.0080	1	HUBERT WILLIAM & CONSTANCE2977 WILLOW RIDGE CTFORT MYERS, FL 33905
32-43-26-L2-26000.0090	1	HUDSON DAVID & INDRA2715 IOWA DR #307FORT COLLINS, CO 80525
32-43-26-19-00000.0190	1	HUETTL JAN TRFOR JAN HUETTI T TRUST3734 SIOUX LNMADISON LAKE, MN 56063
32-43-26-16-0000D.0190	1	HUGHES JOHN F + KAY V3445 CEDAR HAMMOCK VIEW CTFORT MYERS, FL 33905
32-43-26-16-0000B.0100	1	HUGHES KATHLEEN M TRFOR KATHLEEN M HUGHES TRUST13340 ARLINGTON HAMMOCK CTFORT MYERS, FL 33905
32-43-26-16-0000D.0070	1	HUTCHINSON CRAIG3561 CEDAR HAMMOCK VIEW CTFORT MYERS, FL 33905
32-43-26-25-00000.0250	1	ICEVSKI LJUPCO & LARSSON-ICEVSKI LENA GUNVOR KATARINA13797 WOODHAVEN CIRFORT MYERS, FL 33905
32-43-26-16-0000C.0090	1	INFANTOLINO JOHN A + HANNAH M13390 WHISPERING OAKS DRFORT MYERS, FL 33905
29-43-26-L3-43000.0260	1	INTRESS ROBERT WALTER & INTRESS HEATHER ANN13881 AMBLEWIND COVE WAYFORT MYERS, FL 33905
32-43-26-17-00000.0150	1	JAME MARK E + BURKE KATHY F13591 PALMETTO GROVE DRFORT MYERS, FL 33905
32-43-26-16-0000B.0310	1	JAMES BONGIORNO TRUST +VALERIE L BONGIORNO TRUST3341 BRANTLEY OAKS DRFORT MYERS, FL 33905
32-43-26-24-00000.0780	1	JAMES W REEVES TRFOR JAMES + ANNE REEVES TRUST12661 FAIRWAY COVE CTFORT MYERS, FL 33905
32-43-26-24-00000.0680	1	JAROSS JAMES & CHRISTINE E TRFOR JAMES + CHRISTINE E JAROSS TRUST12701 FAIRWAY COVE CTFORT MYERS, FL 33905
32-43-26-16-0000C.0100	1	JCNBLN63 LIMITED PARTNERSHIP9 OCHS DRMORRISON, QC NOB 2COCANADA
32-43-26-25-00000.0660	1	JEFFERSON DAVID G & JEFFERSON JEANNE K13840 WOODHAVEN CIRFORT MYERS, FL 33905
32-43-26-17-00000.0020	1	JENNERJOHN PHILIP K TRFOR PHILIP K + NOELLE M JENNERJOHN TRUST13461 PALMETTO GROVE DRFORT MYERS, FL 33905
32-43-26-14-0000A.0030	1	JOAN L WEDEKIND TRUST +GARY W BOYD TRUST13421 SABAL POINT DRFORT MYERS, FL 33905
29-43-26-L3-43000.0150	1	JOHANESSEN KRIS ALLYN & JOHANESSEN DEBORAH LEET13960 AMBLEWIND COVE WAYFORT MYERS, FL 33905
32-43-26-16-0000D.0030	1	JOHANSEN PAMELA J2640 1467H AVE NEANDOVER, MN 55304
32-43-26-16-0000A.0150	1	JOHN E MENGE REVOCABLE TRUST +SHERYL J MENGE MARITAL TRUST34804 457 PLACEAITKIN, MN 56431
29-43-26-L3-43000.0050	1	JOHNSON CHRISTOPHER & MISBACH JANET13860 AMBLEWIND COVE WAYFORT MYRER, FL 33905
32-43-26-14-0000A.0090	1	JOHNSON STEPHEN H & JOHNSON SHEILA C13481 SABAL POINT DRFORT MYERS, FL 33905
32-43-26-16-0000A.0110 32-43-26-25-00000.0700	1 1	JOHNSON TIMOTHY LEE & PAGANI MARIA3481 BRANTLEY OAKS DRFORT MYERS, FL 33905 JONES RICKEY LEE & JONES MARRIJANE13874 WOODHAVEN CIRFORT MYERS, FL 33905
32-43-26-25-00000.0700 32-43-26-14-0000A.0260	1	JONES RICHET LE & JONES MIARRIJANELIS/4 WOODNAVEN CIRPORT MITERS, EL 35905 KACZOROWSKI CRAIG M& PENNYISSS ATTERBERRY LISJAMICO, WI 5473
32-43-26-14-0000A.0200	1	KACZYNSKI PAUL K TRFOR PAUL K KACZYNSKI + AMY M KACZYNSKI TRUST5635 BERKSHIRE CTNEW BERLIN, WI 53151
32-43-26-24-00000.0690	1	KALIGIAN PENNY K-GEORGE CHRISTOPHER R T/C12697 FAIRWAY COVE CTFORT MYERS, FL 33905
32-43-26-24-00000.0460	1	KAMPERSCHROER GEORGE R TRFOR KAMPERSCHROER TRUST39 GLEN ARBOR WAYFITCHBURG, WI 53711
32-43-26-L2-41000.0170	1	KARDIAK JAMES R & KATHRYN J J / 13890 WILLOW HAVEN CTFORT MYERS, FL 33905
32-43-26-24-00000.0420	1	KARLSTEDT MAGNUS H & KARLSTEDT MARTHA I12821 FAIRWAY COVE CTFORT MYERS, FL 33905
29-43-26-16-0000B.0200	1	KAUFMAN ALLAN14020 WEEPING CHERRY DRROCKVILLE, MD 20850
32-43-26-16-0000B.0280	1	KAYATTA MARY GRACE TRFOR MARY GRACE KAYATTA TRUST3311 BRANTLEY OAKS DRFORT MYERS, FL 33905
32-43-26-25-00000.0370	1	KEEHAN DANIEL J & JANE G33009 WOODHAVEN CIRNORTH RIDGEVILLE, OH 44039
32-43-26-14-0000A.0140	1	KEELEY DAVID H + SUSAN P13531 SABAL POINT DRFORT MYERS, FL 33905
29-43-26-L3-41000.0020	1	KEEN DENNIS F & VALERIE A13710 WILLOW HAVEN CTFORT MYERS, FL 33905
32-43-26-14-0000A.0190	1	KENNEDY MARGARET E13514 SABAL POINT DRFORT MYERS, FL 33905
32-43-26-16-0000D.0160	1	KERPCHAR CAROLYN JANE TRFOR KERPCHAR FAMILY REVOCABLE TRUST3471 CEDAR HAMMOCK VIEW CTFORT MYERS, FL 33905
32-43-26-24-00000.0800	1	KILBURN ANISA KAE & KILBURN RANDALL SCOTT2237 E 375 SWARSAW, IN 46580
32-43-26-25-00000.0390	1	KING MICHAEL13853 WOODHAVEN CIRFORT MYERS, FL 33905
32-43-26-14-0000B.0170	1	KINGHORN GREGORY + ARLETTE K13576 CITRUS CREEK CTFORT MYERS, FL 33905
32-43-26-25-00000.0080	1	KINGSBURY ROBERT LEE & KINGSBURY PENELOPE13729 WOODHAVEN CIRFORT MYERS, FL 33905
32-43-26-19-00000.0330	1	KLAUBER STEVEN M & BRENDA C TRFOR KLAUBER TRUST3961 OTTER BEND CIRFORT MYERS, FL 33905
29-43-26-L3-43000.0270	1	KLINGBEIL MARK S & KLINGBEIL JENNIFER P13871 AMBLEWIND COVE WAYFORT MYERS, FL 33905
32-43-26-17-00000.0070	1	KLOSTER SUSAN M TR FOR SUSAN M KLOSTER TRUST13511 PALMETTO GROVE DRFORT MYERS, FL 33905
32-43-26-24-00000.0900	1	KOLK THOMAS J & SUSAN M TRFOR THOMAS J & SUSAN M KOLK TRUST12613 FAIRWAY COVE CTFORT MYERS, FL 33905
32-43-26-16-0000B.0240	1	KOTOWSKI DAVID J TRFOR DAVID J KOTOWSKI TRUST3261 BRANTLEV OAKS DRFORT MYERS, FL 33905 KOTTADAU I STARAMANA TOFOS STARAMANANA KOTADU I TRUST3267, WOODHAUKU (JECAT AVER, EL 33065
32-43-26-25-00000.0400 32-43-26-14-0000B.0230	1 1	KOTTAPALLI SITARAMAMMA TRFOR SITARAMAMMA KOTTAPALLI TRUST13857 WOODHAVEN CIRFORT MYERS, FL 33905 KRAINAK RICHARD J & KRAINAK KATHLEEN C13496 CITRUS CREEK CTFORT MYERS, FL 33905
32-43-26-14-0000B.0230 32-43-26-24-00000.0050	1	KRAINAK KICHARD J & KRAINAK KATHLEEN C13496 CTRUS CREEK CTFORT MYERS, FL 33905 KREB GARY S TRFOR KREB TRUST12616 FAIRWAY COVE CTFORT MYERS, FL 33905
32-43-26-24-00000.0050	1	KRUEGE KOBERT O & UNDA STREDE KRUEGER FAMILY RUSTIZELS FAMILY RUSTIZELS FOR VOVE CTFORT MYERS, FL 33905
29-43-26-L3-07000.0420	1	KRUPP SCOTT W & UNIX M TRFOR KAUGGER FAMILIT INUS 12631 FAMILAR UC CITORIT MIERS, FL 33905
32-43-26-L2-41000.0180	1	KRUSZCZYNSKI WHTNEM MARCH 13396 WILLOW HAVEN CTFORT MYERS, FL 33905
32-43-26-16-0000C.0240	1	KYLE WILLAM & CLARET3395 WILLS950 WILLW HAVEN CIFORI MIERS, FL 35905
32-43-26-24-00000.0380	1	LABLANCE MARK D& SARAH T TRFOR LABLANCE TRUST2812 FAIRWAY COVE CTFORT MYERS. FL 33905
32-43-26-14-0000A.0120	1	LACH LINDA K & BRENZA THEODORE F13511 SABAL POINT DRFORT MYERS, FL 33905
32-43-26-14-0000B.0090	1	LAMISON JAMES D & BARBARA TRFOR LAMISON FAMILY TRUSTID23 SILVER OAK LINRENFREW, PA 16053
32-43-26-24-00000.0010	1	LANE HARRY G JR + NANCY T12600 FAIRWAY COVE CT FORT MYERS, FL 33905
32-43-26-19-00000.0130	1	LAPINSKI MICHAEL J & LAPINSKI PATRICIA A3950 OTTER BEND CIRFORT MYERS, FL 33905
32-43-26-16-0000D.0360	1	LAPRADE EDWIN W TRFOR EDWIN W + CAROL LAPRADE TRUST3602 CEDAR HAMMOCK VIEW CTFORT MYERS, FL 33905
32-43-26-25-00000.0520	1	LARKIN BARBARA & RICHARD13740 WOODHAVEN CIRFORT MYERS, FL 33905
32-43-26-16-0000B.0110	1	LARMER JOHN CASEY & GISELLE13325 ARLINGTON HAMMOCK CTFORT MYERS, FL 33905

Strap	ERU's	Owner
28-43-26-L4-44000.0870	1	LARSEN STIG & HEBENTON ANN3104 PRESERVES EDGE CTFORT MYERS, FL 33905
29-43-26-L3-43000.0230	1	LARSON PAULA L13931 AMBLEWIND COVE WAYFORT MYERS, FL 33905
29-43-26-L3-43000.0160	1	LASKO-CANU SUZANNE MARIE & CANU DAVID JOHN23170 GIACOMA CTCLINTON TOWNSHIP, MI 48036
29-43-26-L3-43000.0080	1	LAUGHLIN ROBERT & KATHLEEN13890 AMBLEWIND COVE WAYFORT MYERS, FL 33905
32-43-26-17-00000.0160	1	LAZZARINO ROCCO + NOBEL PAMELA13590 PALMETTO GROVE DRFORT MYERS, FL 33905
9-43-26-L3-43000.0280	1	LECKIE JAMES ANDREW & LECKIE JODI BROOK2950 AMBLEWIND DRFORT MYERS, FL 33905
9-43-26-L4-45000.2650	1	LEDUC RAYMOND JR & DEBORAH236 CHESTNUT HILL RDNORWALK, CT 06851
2-43-26-24-00000.0200	1	LEISTIKOW ROBERT E + NANCY K12698 FAIRWAY COVE CT FORT MYERS, FL 33905
2-43-26-24-00000.0400	1	LEITNER IRVING + GAIL M2-23 ELKHORN DRNORTH YORK, ON M2K 3E8CANADA
32-43-26-24-00000.0480	1	LEONARD PHILIP A + MARIE-ANNE12795 FAIRWAY COVE CTFORT MYERS, FL 33905
29-43-26-L3-43000.0400	1	LESSARD PAULIN & NADEAU JOSE + LESSARD FREDERIC769 NOTRE DAME NORDSAINTE MARIE, QC GGE 2L1CANADA
32-43-26-19-00000.0200	1	LEVAN JULIE4020 OTTER BEND CIRFORT MYERS, FL 33905
32-43-26-25-00000.0030	1	LEVENSON JAMES B + DORATHEA A13709 WOODHAVEN CIRFORT MYERS, FL 33905
29-43-26-L3-43000.0030	1	LEVER ROY J + DAVIS DEBORAH DUBOIS13840 AMBLEWIND COVE WAYFORT MYERS, FL 33905
32-43-26-17-00000.0270	1	LINDBERG JORDAN J & LINDBERG MARCIA K9658 E WALKABOUT LNTRAVERSE CITY, MI 49684
32-43-26-16-0000C.0050	1	LISA A RAMSEY 2009 TRUST8297 BROOKLYN BLVD MINNEAPOLIS, MN 55445
32-43-26-16-0000C.0130	1	LOCICERO VITA + NICKY15 AUTUMN WIND CTKLEINBURG, ON L0J 1COCANADA
32-43-26-25-00000.0140	1	LOGAN JAMES M & BEVERLY J13753 WOODHAVEN CIRFORT MYERS, FL 33905
32-43-26-24-00000.0700	1	LOGUE JOYCE TRFOR JOYCE LOGUE TRUST12693 FAIRWAY COVE CTFORT MYERS, FL 33905
32-43-26-19-00000.0230	1	LOHR EUGENE & ANNETTE3861 OTTER BEND CIRFORT MYERS, FL 33905
32-43-26-25-00000.0230	1	LOLMAUGH PATRICIA R & GUY R13789 WOODHAVEN CIRFORT MYERS, FL 33905
29-43-26-L3-07000.0030	1	LONDONO JOSE GERMAN & LONDONO MARGARITA BEATRIZ2995 WILLOW RIDGE CTFORT MYERS, FL 33905
32-43-26-16-0000B.0080	1	LOOP FREDERICK T + PATRICIA K13320 ARLINGTON HAMMOCK CTFORT MYERS, FL 33905
32-43-26-25-00000.0500	1	LOTTICH CARL R + LINAWATI13700 WOODHAVEN CIRFORT MYERS, FL 33905
29-43-26-L3-07000.0090	1	LOVE NORWEDA CHRISTINE2973 WILLOW RIDGE CTFORT MYERS, FL 33905
32-43-26-17-00000.0140	1	LOW MARK A & KATHLEEN MARY13581 PALMETTO GROVE DRFORT MYERS, FL 33905
32-43-26-25-00000.0110	1	LOWE WILLIAM B & VICTORIA A13741 WOODHAVEN CIRFORT MYERS, FL 33905
32-43-26-19-00000.0060	1	LOWERY JAMES MICHAEL & LOWERY TRACY LYNN1016 TOMSHIRE DRGASTONIA, NC 28056
32-43-26-25-00000.0670	1	LYNE ALAN C & CAROLYN M13854 WOODHAVEN CIRFORT MYERS, FL 33905
32-43-26-16-0000A.0050	1	MACCHI GERALD + CAROL3464 BRANTLEY OAKS DRFORT MYERS, FL 33905
29-43-26-L3-44000.0690	1	MACFIGGEN DALE HAROLD & MACFIGGEN ELLA JEAN 13717 MAGNOLIA ISLE DRFORT MYERS, FL 33905
32-43-26-17-00000.0080	1	MACKENZIE JULIE + DIGIROLOMO CARL13521 PALMETTO GROVE DRFORT MYERS, FL 33905
32-43-26-17-00000.0290	1	MACKO RICHARD C & MACKO KATHLEEN R TRFOR RICHARD C & KATHLEEN R MACKO TRUST13450 PALMETTO GROVE DRFORT MYERS, FL 33905
32-43-26-16-0000C.0200	1	MACLELLAN RICHARD LEO & MACLELLAN KATHY M13435 WHISPERING OAKS DRFORT MYERS, FL 33905
32-43-26-19-00000.0010	1	MACLIVER JOHN J III & MACLIVER CYNTHIA J TRFOR CYNTHIA J MACLIVER 2005 TRUST110 BALCOM AVEWARWICK, RI 02889
32-43-26-24-00000.0910	1	MADEEN TIMOTHY J & LAURA M12609 FAIRWAY COVE CTFORT MYERS, FL 33905
32-43-26-L2-26000.0100	1	MADIGAN DANIEL & JULIE698 MACALESTER STSAINT PAUL, MN 55116
32-43-26-24-00000.0110	1	MAFFEI PATRICE ARMAND & MAFFEI FRANCE ROY L/2255 RUE ETIENNE-LAVOIE #301LAVAL , QC H7X 0E5CANADA
28-43-26-L4-44000.1050	1	MAHONEY DAVID ALAN & MAHONEY SHARON LOUISE13845 MAGNOLIA ISLE DRFORT MYERS, FL 33905
32-43-26-14-0000B.0180	1	MAHONEY MICHAEL J & FRASER BLANCHEI3566 CITRUS CREEK CTFORT MYERS, FL 33905
32-43-26-19-00000.0340	1	MALEE THOMAS P THEOR THOMAS P MALEE TRUST3222 STONEVBROOK DRCHAMPAIGN, IL 61821
32-43-26-17-00000.0340	1	MANNING JEFFREY P & MANNING TERRET MO COBBLESTORE CIROORTH ANDOVER, MA 01845
32-43-26-L2-26000.0070	1	MANNING JEFFREY & MANNING DEBORAH M9 COBBLESTORE EINORTH ANDOVER, MA 1035
32-43-26-17-00000.0060	1	MARINO JAMES J & JANE BA10 WESTCHESTER AVE # 211PORT CHESTER, NY 10573
32-43-26-25-00000.0490	1	MARKMAN ALAN W& WENDY WS570 BARRINGTON WX545H0REWOOD, MN 55331
29-43-26-L3-41000.0240	1	MARKMAN ALAN W & WENDY W5370 BARKINGTON WAYSHOREWOOD, MIN 55331 MARKS ROBERT J13841 WILLOW HAVEN CTFORT MYERS, FL 33905
29-43-26-13-41000.0240 32-43-26-14-0000B.0280	1	MARKS ROBERT J13841 WILLOW HAVEN CIFORT MYERS, FL 33905 MARQUES MANUEL A TRFOR MANUEL A MARQUES + JANE M HERRON TRUST13446 CITRUS CREEK CTFORT MYERS, FL 33905
32-43-26-14-00008.0280	1	MARQUES MANUEL A INFUK WANDEL A MARQUES + JANE M HERKON INOS I 13440 CITRO CREEK CIFUK I MYERS, FL 33905 MASON MICHAEL WAYNE & MASON KHRISTINE DIANNE364 RIDGEWAY DRBIDGEPORT, WY 26330
32-43-26-25-00000.0240 32-43-26-16-0000B.0300	1	
	-	MATRISCIANO DAVID K & JEAN TRFOR MATRISCANO FAMILY TRUST3331 BRANTLEY OAKS DRFORT MYERS, FL 3305
28-43-26-L4-44000.0940	1	MATTHEW BARBARA K TRFOR BARBARA K MATTHEW TRUST13801 MAGNOLIA ISLE DERFORT MYERS, FL 33905
32-43-26-19-00000.0040	1	MATTHEWS CHARLES F & MATTHEWS DONNA L L/E3830 OTTER BEND CIRFORT MYERS, FL 33905
32-43-26-16-0000B.0170	1	MATTHEWS ROSS E + RUBY R3240 BRANTLEY OAKS DRFORT MYERS, FL 33905
32-43-26-14-0000B.0220	1	MAURER STEVEN P + MARCEE 1337 JONES STWELLINGTON, OH 44090
32-43-26-19-00000.0440	1	MAYE TIMOTHY B + COLLEEN V4121 OTTER BEND CIRFORT MYERS, FL 33905
32-43-26-24-00000.0330	1	MAZZULLO FERRUCCIO + BELICKA ERIKA9 CEDAR MEADOWS LNCALEDON, ON L7E 0B4CANADA
32-43-26-14-0000A.0210	1	MCCANN ROBERT A & AMY V TRFOR MCCANN FAMILY TRUST13494 SABAL POINT DRFORT MYERS, FL 33905
32-43-26-17-00000.0320	1	MCCLELLAN MICHAEL F TRMCCLELLAN VIRGINIA A TRFOR MICHAEL F MCCLELLAN TRUST +FOR VIRGINIA A MCCLELLAN TRUST2918 HAMPTON COVE WAYHAMPTON COVE, AL 35763
29-43-26-L3-07000.0270	1	MCDONALD RICHARD & JEFFERSON JEFF TRFOR JEFF JEFFERSON + RICHARD R MCDONALD TRUST2901 WILLOW RIDGE CTFORT MYERS, FL 33905
32-43-26-19-00000.0240	1	MCEACHEN MIKE A & LOUISE P1029 MIKE WEIR DRSARMOA, ON NON 1COCANADA
32-43-26-25-00000.0060	1	MCKEE THOMAS C JR & JILL R13721 WOODHAVEN CIRFORT MYERS, FL 33905
32-43-26-16-0000B.0270	1	MCKINNIS DAVID + KATHLEEN TRFOR DAVID C MCKINNIS TRUST +FOR KATHLEEN M MCKINNIS TRUST10419 COUNTY ROAD 29BLAIR, NE 68008
32-43-26-16-0000B.0220	1	MCMILLAN BRIAN R3241 BRANTLEY OAKS DRFORT MYERS, FL 33905
32-43-26-24-00000.0860	1	MCMILLAN JUDY12629 FAIRWAY COVE CTFORT MYERS, FL 33905

Strap	ERU's	Owner
32-43-26-25-00000.0560	1	MCVAY THEODORE L TRFOR THEODORE L MCVAY TRUST1552 LANTERN HILL DRWADSWORTH, OH 44281
32-43-26-16-0000D.0300	1	MEEGAN MICHAEL E + TINA W3522 CEDAR HAMMOCK VIEW CTFORT MYERS, FL 33905
32-43-26-19-00000.0430	1	MELLIDES JOANNE + PETER M4111 OTTER BEND CIRFORT MYERS, FL 33905
32-43-26-16-0000D.0200	1	MENNELLA LOUIS P TR +MENNELLA TATIANA A TRFOR LOUIS P + TATIANA A MENNELLA TRUST3441 CEDAR HAMMOCK VIEW CTFORT MYERS, FL 33905
32-43-26-17-00000.0330	1	MERONI MARIO & MARGARET485 RICHMOND RD 25010TTAWA, ON K2A 3W9CANADA
29-43-26-L3-43000.0530	1	METHOT DON & MARTINA13811 AMBLEWIND COVE WAYFORT MYERS, FL 33905
29-43-26-L3-44000.0770	1	MEYER KEITH BERNARD & MEYER STACEY ZOE13749 MAGNOLIA ISLE DRFORT MYERS, FL 33905
29-43-26-L3-43000.0210	1	MICHELOTTI JAMES P13961 AMBLEWIND COVE WAYFORT MYERS, FL 33905
29-43-26-L3-43000.0370	1	MICHELS STEPHEN G & MICHELS VALERIE A2999 AMBLEWIND DRFORT MYERS, FL 33905
32-43-26-17-00000.0210	1	MICHNO DRAKE + JAYNE M9 GREEN PINE LNWEBSTER, NY 14580
29-43-26-L3-41000.0150	1	MIFFLIN RONALD A & DEBRA A4889 SUMMERWIND DR MEDINA, OH 44256
32-43-26-16-0000C.0040	1	MIKLASZEWSKI JAMES A + CHERYL13340 WHISPERING OAKS DRFORT MYERS, FL 33905
28-43-26-L4-44000.1150	1	MILEFCHIK DAVID LEE & MILEFCHIK DONNAH LOUISE13893 MAGNOLIA ISLE DRFORT MYERS, FL 33905
32-43-26-25-00000.0430	1	MILLER ANNETTE L TRFOR ANNETTE L MILLER TRUST10159 PHAETON DREDEN PRAIRIE, MN 55347
32-43-26-25-00000.0040	1	MILLER IRIS W TRFOR MILLER TRUST13713 WOODHAVEN CIRFORT MYERS, FL 33905
28-43-26-L4-44000.0970	1	MILLISOR DAVID C TRFOR DAVID C MILLISOR TRUST13813 MAGNOLIA ISLE DRFORT MYERS, FL 33905
32-43-26-24-00000.0770	1	MISCHLER MARY12665 FAIRWAY COVE CTFORT MYERS, FL 33905
32-43-26-16-0000A.0030	1	MITCHELL NANCY A TRFOR NANCY A MITCHELL TRUST3480 BRANTLEY OAKS DRFORT MYERS, FL 33905
32-43-26-25-00000.0460	1	MOFFAT PETER C & ANNEMARIE13881 WOODHAVEN CIRFORT MYERS, FL 33905
29-43-26-L3-07000.0430	1	MOLDAS CHRISTOPHER & MOLDAS DIANA LYNN353 EXCEL LNMOGADORE, OH 44260
32-43-26-25-00000.0330	1	MONROE ERIC & ANNE13829 WOODHAVEN CIRFORT MYERS, FL 33905
29-43-26-L3-44000.0780	1	MONTGOMERY LAURA NICOLE & LINDSEY JASON ANDREW13753 MAGNOLIA ISLE DRFORT MYERS, FL 33905
32-43-26-25-00000.0450	1	MOORE PATRICIA L& DAVID L13877 WOODHAVEN CIRFORT MYERS, FL 33905
32-43-26-17-00000.0040	1	MOORE SHERRI L & MICHAEL L TRFOR MICHAEL L & SHERRI L MOORE TRUST8765 DAVINGTON DRDUBLIN, OH 43017
29-43-26-L3-41000.0070	1	MORAN MICHELE GAIL & MORAN MICHAEL JOSEPH3025 HALLE DRMEDINA, OH 44256
32-43-26-19-00000.0390 29-43-26-L3-43000.0010	1 1	MORGAN STEVEN THOMAS & FRITH CATHERINE A4071 OTTER BEND CIRFORT MYERS, FL 33905
29-43-26-L3-43000.0010 32-43-26-16-0000C.0290	1	MORGAN WILLIAM A13810 AMBLEWIND COVE WAYFORT MYERS, FL 33905 MORGAN WILLIAM ANDREW13810 AMBLEWOOD COVE WAYFORT MYERS, FL 33905
32-43-26-16-0000C.0290	1	MORGAN WILLIAM ANDREW 15610 AMBLEWOOD COVE WATFORT MITERS, FL 53905 MORGENSTEIN STUART + TONI 15380 WHISPERING OAKS DRFORT MYERS, FL 33905
32-43-26-16-0000E.0080	1	MORRIS JUNA 1 VIONI JSSAU WIDSPENING ONS DRIVEN JR. 5 3500 MORRIS DANIEL CLAUDE & MORRIS WENDY JO3200 BRANTLEY OAKS DREVEN WERS, FL 33905
32-43-26-14-0000A.0290	1	MORRIS DARLENE M TREG DARLEN M MORRIS TRUST13420 SABAL POINT DRFORT MYERS, FL 33905
32-43-26-24-00000.0120	1	MORRIS DANESIN & PATRICIA B TREOR MORRIS FAMILY TRUST12652 FARWAY COVE CT FORT MYERS, FL 33905
32-43-26-14-0000A.0040	1	MORSE DAVID B SR TRFOR DAVID B MORSE SR TRUST4770 BAYSWATER RD EXCELSIOR, MN 55331
32-43-26-24-00000.0580	1	MULCAHEY DALE W + COLLINS NANCY E12743 FAIRWAY COVE CTFORT MYERS, FL 33905
29-43-26-L3-43000.0420	1	MULLINS ROB CASEY & MULLINS LISA JEAN3439 ANTELOPE RIDGE TRAILPARKER, CO 80138
32-43-26-19-00000.0270	1	MUNSCH KENNETH A & SHERYL L TRFOR KENNETH A + SHERL L MUNSCH TRUST3901 OTTER BEND CIRFORT MYERS, FL 33905
32-43-26-17-00000.0310	1	MURPHY THOMAS J TRFOR THOMAS J MURPHY TRUST13430 PALMETTO GROVE DRFORT MYERS, FL 33905
32-43-26-19-00000.0080	1	NAPOLI PAUL J & SUSAN90 DAVISON AVEOCEANSIDE, NY 11572
32-43-26-14-0000B.0060	1	NATARAJAN ARAVIND & GANAPATHY SRIVIDYA43787 STEINBECK SQUAREASHBURN, VA 20147
32-43-26-24-00000.0590	1	NEAL SCOTTY R & PAULA S12739 FAIRWAY COVE CTFORT MYERS, FL 33905
32-43-26-16-0000C.0020	1	NELSON KAREN D TRFOR KAREN D NELSON TRUST13320 WHISPERING OAKS DRFORT MYERS, FL 33905
32-43-26-24-00000.0530	1	NEMITZ DAVID L & KIMBERLY A TRFOR NEMITZ TRUST12763 FAIRWAY COVE CTFORT MYERS, FL 33905
32-43-26-25-00000.0470	1	NESTER THOMAS L & LOIS ROSE13885 WOODHAVEN CIRFORT MYERS, FL 33905
32-43-26-24-00000.0410	1	NEVINS CYNTHIA S TRFOR CYNTHIA S NEVINS TRUST12825 FAIRWAY COVE CTFORT MYERS, FL 33905
32-43-26-16-0000D.0170	1	NIGRO LOUIS N + SUZANNE C3461 CEDAR HAMMOCK VIEW CTFORT MYERS, FL 33905
32-43-26-24-00000.0220	1	NORDAHL STEVEN M & GAIL A TRFOR NORDAHL FAMILY LIVING TRUST12720 FAIRWAY COVE CTFORT MYERS, FL 33905
28-43-26-L4-44000.1130	1	NORTHRUP DONALD EUGENE & NORTHRUP LISA MARIE13885 MAGNOLIA ISLE DRFORT MYERS, FL 33905
32-43-26-19-00000.0070	1	NYKJAER LINDA & IBHEJREVEJ 5DENMARK
29-43-26-L3-07000.0170	1	OAKLEY DONALD RAY & OAKLEY ELIZABETH ELLEN2941 WILLOW RIDGE CTFORT MYERS, FL 33905
29-43-26-L3-43000.0140	1	OCONNOR TIMOTHY & DENISE A4 SPARROW LNDANVERS, MA 01923
29-43-26-L3-43000.0350	1	OLSON ROBERT JAMES & OLSON TONIA MARIE2996 AMBLEWIND DRFORT MYERS, FL 33905
32-43-26-17-00000.0170	1	OREILLY THOMAS PATRICK & OREILLY ANITA M2704 GRENADIER CTFORT WAYNE, IN 46804
29-43-26-L3-43000.0180	1	ORTIZ HAROLD & BARBARA ANNE13990 AMBLEWIND COVE WAYFORT MYERS, FL 33905
29-43-26-L3-44000.0820	1	OSBORN NATHAN P & WILSON NICOLE C123 WAINSCOTT MAIN STWAINSCOTT, NY 11975 OSPINA GILBERT + OSPINA FELICITY ANNE13831 WILLOW HAVEN CTFORT MYERS, FL 33905
29-43-26-L3-41000.0250 29-43-26-L3-07000.0400	1 1	OSPINA GLEBERI + OSPINA FELICITI A MINELISASI WILLOW HAVEN CITORI INTERS, FL 33905 OWEN KRISTIN R TROPK RKISTIN R OWEN TRUSTGO STEEPLECHASE LINNUNGE FALLS, OH 44262
29-43-26-L3-07000.0400 29-43-26-L3-07000.0340	1	OWEN KRISTIN R TRFOR KRISTIN R OWEN TRUSTOU STEEPTECHASE LINNUNKUE FALLS, OH 44262 PALLADINO ROCCO & SANDRA2944 WILLOW RIDGE CTFORT MYERS, FL 33905
32-43-26-16-0000D.0370	1	PALLADING VOLCO & SANDARAZ944 WILCOW NIDSE CI DONI WIERS, FL 35905 PARKER FREDERICKI & PARKER KAREN F L/E3612 CEDAR HAMMOCK VIEW CTFORT MYERS, FL 33905
32-43-26-24-00000.0620	1	PARKER FREDERIUS J & PARKER NAREN E L/25012 CEDAR MANIMUKA VIEW CIFUKI MIERS, FL 35005 PARKER JENNIFER TREOR JENNIFER M H PARKER TRUSTPO BOX 977MOLITONBOROUGH, NH 03254
28-43-26-L4-44000.0830	1	PARRICK BETT SHARE & PARRICK MELISA LYNN3129 PRESERVES EDGE CIFORT MYERS, FL 33005
32-43-26-25-00000.0130	1	PARSONS PAUL BRIAN & BUNNY33671 SAINT FRANCIS DRAVON, OH 44011
29-43-26-L3-07000.0130	1	PATTEN CHARLES & TRFOR PATTEN FAMILY TRUST2957 WILLOW RIDGE CTFORT MYERS, FL 33905
32-43-26-24-00000.0550	1	PATTERSON JD JR & CAROL M13400 NW IST CTMIAMI, FL 33168
32-43-26-24-00000.0510	1	PATTERSON MARVIN L & PATTERSON JOHNNIE M12771 FAIRWAY COVE CTFORT MYERS, FL 33905

Strap	ERU's	Owner
29-43-26-L3-41000.0110	1	PAUL GARY L JR & LISA A13800 WILLOW HAVEN CTFORT MYERS, FL 33905
32-43-26-14-0000B.0240	1	PEARL NEIL J & SANDRA A13486 CITRUS CREEK CTFORT MYERS, FL 33905
32-43-26-24-00000.0210	1	PEARSON JOSEPH E & JULIE E12708 FAIRWAY COVE CTFORT MYERS, FL 33905
29-43-26-L3-43000.0390	1	PEKULA ANDREA2995 AMBLEWIND DRFORT MYERS, FL 33905
32-43-26-L2-41000.0200	1	PEMBROKE WILLIAM J & YOUNG SHARON L13881 WILLOW HAVEN CTFORT MYERS, FL 33905
29-43-26-L3-43000.0540	1	PENTLAND CARL JOHN & PENTLAND JANIE SUE13801 AMBLEWIND COVE WAYFORT MYERS, FL 33905
29-43-26-L3-43000.0060	1	PICHARDO GISELA LOURDESI 3870 AMBLEWIND COVE WAYFORT MYERS, FL 33905
32-43-26-24-00000.0560	1	PIGNOTTI JOSEPH C & JOYCE A12751 FAIRWAY COVE CTFORT MYERS, FL 33905
32-43-26-14-0000A.0020 32-43-26-14-0000A.0070	1 1	PIPER MYLES & ANGELA13411 SABAL POINT DRFORT MYERS, FL 33905 PISARIS JOHN13461 SABAL POINT DRFORT MYERS, FL 33905
32-43-26-25-00000.0260	1	PISAURA DAVID & & PISAURA PARTICIA MIRERA, FL 53903 PISAURA DAVID & & PISAURA PARTICIA MI3801 WAODHAVEN CIRFORT MYERS, FL 33905
29-43-26-L3-41000.0210	1	PISCA DAVID 9 & DISARDA FAI INCLAMINISOTI WOOTHAVEN CITCATI MITERS, FL 35905 PIESA JOHN J & DARLENE R13871 WILLOW HAVEN CITCATI MIVERS, FL 35905
32-43-26-19-00000.0350	1	PONTILLO TIMOTHY LE PONTILLO PATRICIA TAS SALEM END LINFRAMINGHAM, MA 01702
32-43-26-16-0000C.0010	1	PRATT SARAH JANE & PRATT RICHARD C TRFOR RICHARD C & SARAH JANE PRATT TRUST13310 WHISPERING OAKS DRFORT MYERS, FL 33905
32-43-26-L2-26000.0160	1	PRUSZ EDWARD & NANCY5600 MEDINAH DRNEWBURGH, IN 47630
32-43-26-16-0000B.0020	1	PUSKAR GEORGE P + KATHRYN R1795 ROBSON DRPITTSBURGH, PA 15241
32-43-26-25-00000.0340	1	QUAID RICHARD J & THERESA13833 WOODHAVEN CIRFORT MYERS, FL 33905
29-43-26-L3-43000.0460	1	QUAID RICHARD JOHN JR + BOULLION MARGARET A2967 AMBLEWIND DRFORT MYERS, FL 33905
32-43-26-25-00000.0640	1	RADICS ROBERT J & MOLLY M18 TIMOTHY RDWYOMING, PA 18644
29-43-26-L3-43000.0110	1	RAE ROBIN WILLIAM TRFOR ROBIN RAE AND JOAN RAE TRUST13920 AMBLEWIND COVE WAYFORT MYERS, FL 33905
32-43-26-16-0000A.0090	1	RAGO ANTHONY F & DEBORAH L501 BRYAN TRAILNEW LENOX, IL 60451
29-43-26-L3-07000.0350	1	RATH CHARLES STRATFORD & RATH KAREN DENISE2948 WILLOW RIDGE CTFORT MYERS, FL 33905
29-43-26-L3-41000.0100	1	RAWLINS GREGORY + RAWLINS CARLA13790 WILLOW HAVEN CTFORT MYERS, FL 33905
32-43-26-17-00000.0100	1	REED RICHARD R & BARBARA B13541 PALMETTO GROVE DRFORT MYERS, FL 33905
32-43-26-16-0000D.0010	1	REEVES GEORGE J + KATHLEEN A3621 CEDAR HAMMOCK VIEW CTFORT MYERS, FL 33905
32-43-26-17-00000.0090	1	REICH JENNIFER S TRFOR JENNIFER S REICH TRUST13531 PALMETTO GROVE DRFORT MYERS, FL 33905
29-43-26-L3-43000.0200	1	REID KEVIN JAMES & WAGNER-ALBRECHT LORRI13971 AMBLEWIND COVE WAYFORT MYERS, FL 33905
32-43-26-25-00000.0570	1	REMONDINO PATRICIA C TRFOR PATRICIA C REMONDINO TRUST 16030 POINT DRSPRING LAKE, MI 49456
32-43-26-16-0000A.0210	1	RENCKENS JOHN N + ANN M3381 BRANTLEY OAKS DRFORT MYERS, FL 33905
29-43-26-L3-44000.0670	1	RENTON BRUCE RANDOLPH & RENTON DEBRA LEA ACCIAVATTIG45 BRITTANY COURTMOUNT ZION, IL 62549
32-43-26-19-00000.0260	1	RICE DONALD W& TAMI W3891 OTTER BEND CIRFORT MYERS, FL 33905
29-43-26-L3-43000.0340	1	RICHARDSON RODNEY KEITH & KELLY CONSULED JOSEFINA PRETELIN2992 AMBLEWIND DRFORT MYERS, FL 33905
29-43-26-L3-07000.0180 32-43-26-19-00000.0290	1 1	RICKERT MATTHEW J & RICHERT DIANE L2937 WILLOW RIDGE CTFORT MYERS, FL 33905 ROBEY 2012 TRUST135 DIMSOM AVEGUELPH , ON N1G 3C5CANADA
32-43-26-19-00000.0290	1	ROBINSON RANDY C + NIKI42 CUMMING DRBARRIE, ON L4N OCSCANADA
32-43-26-24-00000.0030	1	ROBION BRUCE + RUILEAU ANGELIQUEIASI MAPLE ROAD BELLE EWART, ON LOL 1COCANADA
29-43-26-L3-44000.0700	1	ROCKEFELER PAUL WILLIAM + KER ANN MARIE13721 MAGNOLA ISLE DROFT MYERS, FL 33905
29-43-26-L3-43000.0440	1	RODGERS JERRY W& LINDA C42 OAK POINT CTDAHINDA, IL 61428
32-43-26-16-0000D.0050	1	ROGERS RICHARD J + CHOW MING MING3581 CEDAR HAMMOCK VIEW CTFORT MYERS, FL 33905
32-43-26-25-00000.0170	1	ROHLING DAVID S & ANNA M13765 WOODHAVEN CIRFORT MYERS, FL 33905
29-43-26-L3-07000.0210	1	ROLINAP LLC16001 108TH AVE ORLAND PARK, IL 60467
29-43-26-L3-43000.0410	1	ROTHERMEL SUSAN A TRFOR CHARLES E III + SUSAN A ROTHERMEL 2987 AMBLEWIND DRFORT MYERS, FL 33905
29-43-26-L3-41000.0090	1	RUDNITSKY VLADIMIR & ELENA13780 WILLOW HAVEN CTFORT MYERS, FL 33905
32-43-26-25-00000.0480	1	RUTH DOUGLAS & PATRICIA ANN13708 WOODHAVEN CIRFORT MYERS, FL 33905
32-43-26-24-00000.0160	1	SAKMAR DEBORAH L & GARY A12670 FAIRWAY COVE CTFORT MYERS, FL 33905
32-43-26-16-0000C.0030	1	SALMON DAN J + DOROTHY C PO BOX 940NORTHBRIDGE, MA 01534
32-43-26-25-00000.0270	1	SALVATORE F PALLADINO TRUST +LINDA MARY PALLADINO TRUST13805 WOODHAVEN CIRFORT MYERS, FL 33905
32-43-26-16-0000D.0210	1	SAMPLE JOHN G JR TRFOR JOHN G SAMPLE JR TRUST 3431 CEDAR HAMMOCK VIEW CTFORT MYERS, FL 33905
32-43-26-14-0000A.0100	1	SANGUINE LEONARD C TRFOR LEONARD C SANGUINE TRUST13491 SABAL POINT DRFORT MYERS, FL 33905
32-43-26-14-0000B.0190	1	SAVAGE WILLIAM & CATHY13546 CITRUS CREEK CTFORT MYERS, FL 33905
32-43-26-16-0000D.0340	1	SCHAFER CYNTHIA L & GARY E3582 CEDAR HAMMOCK VIEW CTFORT MYERS, FL 33905
32-43-26-16-0000D.0330	1	SCHAFFER PARKE3572 CEDAR HAMMOCK VIEW CTFORT MYERS, FL 33905
32-43-26-16-0000B.0040	1	SCHAFFER STEPHEN + JACALYN3310 BRANTLEY OAKS DRFORT MYERS, FL 33905
32-43-26-19-00000.0120	1	SCHLEIF TERRY L TRFOR TERRY L SCHLEIF AND ROBIN S SCHLEIF TRUSTN8212 ASHBERRY AVEFOND DU LAC, WI 54937
29-43-26-L3-41000.0050	1	SCHMITZ YVONNE MARIE13740 WILLOW HAVEN CTFORT MYERS, FL 33905
32-43-26-16-0000A.0170	1	SCHROEDER DONALD RAY & SCHROEDER PATSY ANN3421 BRANTLEY OAKS DRFORT MYERS, FL 33905
32-43-26-16-0000C.0110	1	SCHUTZ JOHN L & CINDY E5764 BLACK DIAMOND LNNEWBURGH, IN 47630
32-43-26-16-0000A.0180 32-43-26-24-00000.0840	1 1	SEEK JOHN I + JANET E3411 BRANTLEY OAKS DRFORT MYERS, FL 33905 SEMENZA PAUL J48 ANDREWS RDWAKEFIELD, MA 01880
28-43-26-24-00000.0840 28-43-26-L4-44000.1040	1	SEMENZA PAUL J48 ANDREWS RUWAREFIELD, MA 01880 SERIO RICHARD JOHN & SERIO SHEILA J13841 MAGNOLIA ISLE DRFORT MYERS, FL 33905
32-43-26-16-0000B.0160	1	SENIO INCINARD JOININ & SENIO SHELA JISAGAI IMAGNOLIA ISLE DAR OMI IMITERS, FL 33905 SHAMEY DONALD S & SUSAN G3250 BRANTLEY OAKS DRROMET MYERS, FL 33905
	1	SHANI FY MICHAFL & KIMBERI FE13435 CITRUS CREEK CTEORT MYERS EL 33905
32-43-26-14-0000B.0040 29-43-26-L3-07000.0220	1 1	SHANLEY MICHAEL & KIMBERLEE13435 CITRUS CREEK CTFORT MYERS, FL 33905 SHAULINSKI THOMAS P JR & SHAULINSKI SINDEE L2921 WILLOW RIDGE CTFORT MYERS, FL 33905

Strap	ERU's	Owner
32-43-26-25-00000.0600	1	SHIELDS JAMES J & JOANNE13796 WOODHAVEN CIRFORT MYERS, FL 33905
29-43-26-L3-41000.0030	1	SHIELDS SUSAN M & SHIELDS RICHARD D JR13720 WILLOW HAVEN CTFORT MYERS, FL 33905
29-43-26-L3-44000.0800	1	SHIMKUS SUSAN L & CHARLES13761 MAGNOLIA ISLE DRFORT MYERS, FL 33905
32-43-26-19-00000.0110	1	SHOOK ROY EDWARD JR + DIANE3936 OTTER BEND CIRFORT MYERS, FL 33905
29-43-26-L3-43000.0300	1	SIEMERS DONALD CHARLES & SIEMERS CATHERINE JEAN808 TANNER AVEGREENDALE, IN 47025
32-43-26-24-00000.0250	1	SIMON STEPHEN K & KATHRYN S37 MANOR DRHUDSON, OH 44236
32-43-26-24-00000.0370 32-43-26-19-00000.0370	1	SIMPSON-PLOUFFE LAURIE & PLOUFFE MICHEL TRFOR PLOUFFE FAMILY TRUST100 WILDFLOWER CIRWESTFIELD, MA 01085 SINCLAIR ALLEN ROBERT +NICOLAUS JOYCE MARIE J/T44093 300 STUTICA, SD 57067
32-43-26-19-00000.0370	1	SINCLAIR ALLEIN ROBERT + NICOLAUS JUTCE MARIE J/ 144093 300 STOTICA, SD 37067 SINGLETON RICHARD N & SINGLETON LISA J7 FOX HUNT ROADTYNGSBORO, MA 01879
32-43-26-24-00000.0240	1	SINGLETON RICHARD N & SINGLETON LISA // FOX FIONT ROAD THOSOBORU, MA 01879 SMAY SAMUELS & SUSAN R12601 FAIRWAY COVE CTFORT MYERS, FL 33905
32-43-26-24-00000.0450	1	SMITH DANIEL DAVID12809 FAIRWAY COVE CIFORT MYERS, 153905
29-43-26-L3-43000.0090	1	SMITH DANALD DAVIDIZED TAINWAL COULD IN THE CALL DASSO
32-43-26-14-0000B.0150	1	SMITH KENNETH R + KATHRYN M442 GILES CTBARTLETT, IL 60103
29-43-26-L3-43000.0070	1	SOMMERMANN SCOTT TRACY & SOMMERMANN JANICE75 WENDEE WAYSEWELL, NJ 08080
28-43-26-L4-44000.0860	1	SOWERBY MICHAEL D TRFOR MICHAEL D SOWERBY AND KRISTY M SOWERBY TRUST3100 PRESERVES EDGE CTFORT MYERS, FL 33905
32-43-26-24-00000.0310	1	SPORN MARIA A & SCOTT L12784 FAIRWAY COVE CTFORT MYERS, FL 33905
29-43-26-L3-43000.0290	1	SPRAGUE BRIAN K & CATHERINE46 BUCKINGHAM DRLONDONDERRY, NH 03053
32-43-26-16-0000D.0060	1	SPUGNARDI BARBARA K TRFOR BARBARA K SPUGNARDI TRUST3571 CEDAR HAMMOCK VIEW CTFORT MYERS, FL 33905
29-43-26-L3-44000.0790	1	STAHL GRANT H & STAHL ELIZABETH MARIE13757 MAGNOLIA ISLE DRFORT MYERS, FL 33905
32-43-26-25-00000.0200	1	STANCZAK JOSEPH E & STANCZAK BONNIE J13777 WOODHAVEN CIRFORT MYERS, FL 33905
32-43-26-24-00000.0090	1	STANLEY CONNIE WRIGHT & STANLEY STEPHEN MICHAEL TRFOR STANLEY FAMILY TRUST12636 FAIRWAY COVE CTFORT MYERS, FL 33905
32-43-26-24-00000.0660	1	STECK DALE C + ANNETTE M12709 FAIRWAY COVE CTFORT MYERS, FL 33905
29-43-26-L3-07000.0020	1	STEINER DALE R & PAMELA M2997 WILLOW RIDGE CTFORT MYERS, FL 33905
32-43-26-19-00000.0140	1	STEVEN J PETERS TRUST +JULIE D PETERS TRUST3956 OTTER BEND CIRFORT MYERS, FL 33905
29-43-26-L3-07000.0160	1	STRAUB JOHN A & KAREN E TRFOR JOHN A + KAREN E STRAUB TRUST2945 WILLOW RIDGE CTFORT MYERS, FL 33905
32-43-26-24-00000.0710	1	SUDOL THOMAS W + MAUREEN E TRFOR SUDOL TRUST12689 FAIRWAY COVE CTFORT MYERS, FL 33905
29-43-26-L3-44000.0720	1	SUHR SHELLEY RAE & MATTICE GAIL IRENE13729 MAGNOLIA ISLE DRFORT MYERS, FL 33905
29-43-26-L3-41000.0060	1	SWENSON HELMER EDWARD & SWENSON TERRY LOU13750 WILLOW HAVEN CTFORT MYERS, FL 33905
29-43-26-L3-41000.0080	1	TANSEY WILLIAM E JR & TANSEY MARY ELLENI3770 WILLOW HAVEN CTFORT MYERS, FL 33005
28-43-26-L4-44000.1010	1	TATE THOMAS J & BONNIE B TRFOR THOMAS J + BONNIE B TATE TRUST13829 MAGNOLIA ISLE DRFORT MYERS, FL 33905
32-43-26-14-0000A.0230 32-43-26-24-00000.0820	1	TAYLOR MURRAY JOHN160 LINDENSHORE DRWINNIPEG, MB R3P 2M9CANADA TEAGUE WILLIAM T + CATHRYN S12645 FAIRWAY COVE CTFORT MYERS, FL 33905
32-43-26-24-00000.0820	1	THESIER ROBERT MILZAGE FARMANCE COVE CTFORT MYERS, FL 33905
29-43-26-L3-07000.0110	1	THOMAS THOMAS & EVA M TRFOR THOMAS FE EVA M THOMAS TRUST2965 WILLOW RIDGE CTFORT MYERS, FL 33905
32-43-26-24-00000.0570	1	TIBLE RICHARD H & CHERYL A12247 FAIRWAY COVE CTFORT MYERS, FL 33905
29-43-26-L3-07000.0360	1	TIDWELL STANLEY GLEN21 HARBOR COVE DROLD HICKORY, TN 37138
32-43-26-L2-26000.0230	1	TINSLEY ROBERT L & KAREN E13717 WOODHAVEN CIRFORT MYERS, FL 33905
32-43-26-16-0000B.0070	1	TOOL MARK E & MARGARET L + TOOL MICHAEL E13310 ARLINGTON HAMMOCK CTFORT MYERS, FL 33905
29-43-26-L3-43000.0380	1	TOWELL NICHOLAS R & TOWELL DEBORAH J2997 AMBLEWIND DRFORT MYERS, FL 33905
32-43-26-16-0000A.0130	1	TRAMONTANA JOHN F + DIANE M3461 BRANTLEY OAKS DRFORT MYERS, FL 33905
29-43-26-L3-07000.0070	1	TRAUT EDUARDO JORGE & TRAUT OLGA CRESPO2981 WILLOW RIDGE CTFORT MYERS, FL 33905
32-43-26-16-0000B.0150	1	TROVERO BONNIE B3270 BRANTLEY OAKS DRFORT MYERS, FL 33905
32-43-26-16-0000D.0020	1	TURNER CHRISTINA & RICHARD3611 CEDAR HAMMOCK VIEWFORT MYERS, FL 33905
32-43-26-24-00000.0280	1	TURNER HAROLD JR & LAURA R83 APPLETON STCONCORD, NH 03301
32-43-26-24-00000.0270	1	UNKNOWN HEIRS OFTONER DEIRDRE A12768 FAIRWAY COVE CTFORT MYERS, FL 33905
32-43-26-16-0000D.0270	1	VAN DALSUM JOHN M TRFOR JOHN M VAN DALSUM TRUST3470 CEDAR HAMMOCK VIEW CTFORT MYERS, FL 33905
32-43-26-14-0000B.0250	1	VANDEGRIFF KARL A + PAULA J13476 CITRUS CREEK CTFORT MYERS, FL 33905
32-43-26-24-00000.0340	1	VATER JOSEPH C & DEBRA A12796 FAIRWAY COVE CTFORT MYERS, FL 33905
32-43-26-L2-26000.0060	1	VOILES STEVEN A & VOILES JACQUELINE K13520 TORREY WAYFORT MYERS, FL 33905
32-43-26-16-0000A.0080	1	VON HOLLE EILEEN T C TRFOR EILEEN T C VON HOLLE TRUST3440 BRANTLEY OAKS DRFORT MYERS, FL 33905
32-43-26-16-0000B.0290	1	WAGNER ERNEST T + SANDRA A3321 BRANTLEY OAKS DRFORT MYRRS, FL 33905
32-43-26-25-00000.0020 29-43-26-L3-43000.0510	1 1	WAID ROBERT J & ALLEN-WAID LYNN M13705 WOODHAVEN CIRFORT MYERS, FL 33905 WALL ROBERT D & SANDRA D13831 AMBLEWIND COVE WAYFORT MYERS, FL 33905
29-43-26-13-43000.0510 32-43-26-14-0000A.0240	1	WALL RÜBERT DIE SANDRA DI 3831 AMBLEWIND COVE WAYFORT MYERS, FL 33905 WALLENHORST DONALD & RICHARDSON RONALD13476 SABAL POINT DRFORT MYERS, FL 33905
32-43-26-25-00000.0150	1	WALTER BRUCE WASHED & NICHARDSON NOVALDISH/0 SABAL POINT ODDAVIN MISRS, FL 33905 WALTER BRUCE WASHEO + PETERMANN ELIZABETH HEIDESIZ757 WOODHAVEN CIRFORT MYERS, FL 33905
32-43-26-25-00000.0150 32-43-26-16-0000A.0160	1	WALTER BRUCE WASHCO + PETERMANN ELIZABETH HEIDEI3757 WOODHAVEN CIKFORT MYERS, FL 33905 WALTERS MARY ANN TRFOR ROBERT J JR & MARY ANN WALTERS TRUST3431 BRANTLEY OAKS DRFORT MYERS, FL 33905
32-43-26-17-00000.0010	1	WARD TIMOTHY L & NOMEA C13457 PALNETTO GROVE DRENT MALLERS I HOS19432 BARONT MILER OARS DAFONT MILERS, FL 33903
32-43-26-24-00000.0790	1	WARK WILLIAM J & PAMELA L L/E12657 FAIRWAY COVE CTFORT MYERS, FL 33905
32-43-26-25-00000.0620	1	WARLING EVEN BY ANY ANY ANY ANY ANY ANY ANY ANY ANY AN
32-43-26-17-00000.0190	1	WARE KATHERINE LTR FOR GREGORY D WARE FAMILY TRUST13566 PALMETTO GROVE DRFORT MYERS, FL 33905
32-43-26-14-0000A.0220	1	WATSON BARBARA & WALLACE TRFOR WATSON FAMILY TRUST13490 SABAL POINT DRFORT MYERS, FL 33905
32-43-26-24-00000.0750	1	WATTLES NANCY + DAVID12673 FAIRWAY COVE CTFORT MYERS, FL 33905
32-43-26-L2-26000.0200	1	WEEKLEY DAVID16191 ELLSWORTH RDBERLIN CENTER, OH 44401
32-43-26-19-00000.0280	1	WEINHART JOHN M + PELZ NANCY K3790 MOSSY OAK DRFORT MYERS, FL 33905

Strap	ERU's	Owner
32-43-26-24-00000.0260	1	WEINHART JOHN M + PELZ NANCY K3790 MOSSY OAK DRFORT MYERS, FL 33905
32-43-26-25-00000.0320	1	WEYHMILLER ROBERT A & WEYHMILLER JUDY M13825 WOODHAVEN CIRFORT MYERS, FL 33905
29-43-26-L3-45000.2670	1	WHIPPLE DAVID ROBERT TRFOR WHIPPLE TRUST13611 EDGEWATER TRACE DRFORT MYERS, FL 33905
32-43-26-24-00000.0810	1	WHITE LARRY P & SMOLEN KAREN M TRFOR LARRY P WHITE + KAREN M SMOLEN TRUST12649 FAIRWAY COVE CTFORT MYERS, FL 33905
32-43-26-16-0000A.0120	1	WHITE STEFFEN P + NICOLE L7448 W RIDGEVIEW CTMEQUON, WI 53092
32-43-26-16-0000A.0100	1	WICHERT MICHAEL BRET & WICHERT STEPHANIE12503 TIMBERGLEN TERCOLORADO SPRINGS, CO 80921
32-43-26-16-0000B.0260	1	WIDDERS JAMES & FAITH3281 BRANTLEY OAKS DRFORT MYERS, FL 33905
28-43-26-L4-44000.0880	1	WIELINGA MARK ANDREW24643 HEMINGWAY STMATTAWAN, MI 49071
29-43-26-L3-41000.0040	1	WILEY LELAND DAY3365 THOMAS POINT ROADANNAPOLIS, MD 21403
32-43-26-24-00000.0520	1	WILLIAMS ANTHONY W & WILLIAMS LINDA V12767 FAIRWAY COVE CTFORT MYERS, FL 33905
32-43-26-25-00000.0690	1	WILSON MARK A & LISA A TRFOR MARK A & LISA A WILSON TRUST13870 WOODHAVEN CIRFORT MYERS, FL 33905
29-43-26-L3-43000.0250	1	WILSON PHILIP LINDSAY & WILSON TINA13901 AMBLEWIND COVE WAYFORT MYERS, FL 33905
32-43-26-14-0000B.0300	1	WILTSHIRE SANDEE2 TILLBROOK PLACEWINNIPEG, MB R3R 1W2CANADA
32-43-26-L2-26000.0140	1	WITOWSKI MICHAEL E TRFOR WITOWSKI FAMILY TRUST13884 WOODHAVEN CIR FORT MYERS, FL 33905
29-43-26-L3-43000.0520	1	WOLFE JOHN HENRY & WOLFE BARBARA BETH13821 AMBLEWIND COVE WAYFORT MYERS, FL 33905
32-43-26-17-00000.0220	1	WORRALL LEIGH ANN M13550 PALMETTO GROVE DRFORT MYERS, FL 33905
32-43-26-16-0000A.0140	1	WORTH THOMAS D + DEBRA R TRFOR THOMAS + DEBRA WORTH TRUST3451 BRANTLEY OAKSFORT MYERS, FL 33905
32-43-26-L2-41000.0190	1	WRIGHT JAYNE A TRFOR JAYNE A WRIGHT TRUSTPO BOX 10MURPHYSBORO, IL 62966
32-43-26-25-00000.0050	1	WYMORE THOMAS S & LINDA J3520 FOXCROFT CIRLEWIS CENTER, OH 43035
29-43-26-L3-07000.0390	1	YARED GEORGE LUIS2964 WILLOW RIDGE CTFORT MYERS, FL 33905
32-43-26-19-00000.0310	1	YOUMANS H TODD + DENISE L866 TUDOR CLOSE EASTSARNIA, ON N7V 227CANADA
32-43-26-24-00000.0350	1	YOUNG WILLIAM J & YOUNG CATHERINE C12800 FAIRWAY COVE CTFORT MYERS, FL 33905
32-43-26-25-00000.0680	1	YURCHUK JAMES L + CAROLINE E2421 SUSQUEHANNA CTOAKVILLE, ON L6H 5Y8CANADA
32-43-26-24-00000.0500	1	ZISA WILLIAM P & THOMAS JUNE C12777 FAIRWAY COVE CTFORT MYERS, FL 33905
32-43-26-16-0000A.0010	1	ZITZLSPERGER TODD LEE & ZITZLSPERGER CHRISTINE ANN3496 BRANTLEY OAKS DRFORT MYERS, FL 33905
29-43-26-L3-07000.0260	1	ZYDUCK JAMES MATTHEW & ZYDUCK DEBRA KAYE2905 WILLOW RIDGE CTFORT MYERS, FL 33905

# Verandah East Community Development District OFFICE OF THE DISTRICT MANAGER 2300 Glades Road, Suite 410W•Boca Raton, Florida 33431 Phone: (561) 571-0010•Toll-free: (877) 276-0889•Fax: (561) 571-0013

#### THIS IS NOT A BILL - DO NOT PAY

July 21, 2022

#### VIA FIRST CLASS MAIL

BAKER BENJAMIN & JANET 11771 SPERRY RD CHESTERLAND, OH 44026

Parcel ID: 32-43-26-16-0000C.0140

RE: Verandah East Community Development District Fiscal Year 2022/2023 Budget and O&M Assessments

Dear Property Owner:

Pursuant to Chapters 190, and 197 *Florida Statutes*, the Verandah East Community Development District ("**District**") will be holding two public hearings and a Board of Supervisors' (**"Board"**) meeting for the purpose of adopting the District's proposed budget (**"Proposed Budget"**) for the fiscal year beginning October 1, 2022 and ending September 30, 2023 (**"Fiscal Year 2022/2023"**) and levying operations and maintenance assessments (**"O&M Assessments**") to fund the Proposed Budget for Fiscal Year 2022/2023, on August 10, 2022, at 1:00 p.m., and at 11390 Palm Beach Boulevard, First Floor, Fort Myers, Florida 33905. The District is a special purpose unit of local government established under Chapter 190, *Florida Statutes*, for the purposes of providing infrastructure and services to your community. The proposed O&M Assessment information for your property is set forth in **Exhibit A.** 

The Proposed Budget reflects the inclusion of funds for perimeter wall and fence maintenance and repair. However, subsequent to the preparation of the Proposed Budget, it has been confirmed that a valid agreement is in force with the Verandah Community Association (the "Association") for maintenance of the perimeter wall and fence. As such, it likely will not be necessary to include the anticipated amount for maintenance and repair in the East CDD final budget.<sup>1</sup> The Proposed Budget and O&M Assessment amounts are disclosed in compliance with Sections 190.008 and 197.3632, Florida Statutes.

The public hearings and meeting are open to the public and will be conducted in accordance with Florida law. A copy of the Proposed Budget and assessment roll, and the agenda, for the hearings and meeting may be obtained by contacting Wrathell, Hunt and Associates, LLC, at 2300 Glades Road, Suite 410W, Boca Raton, Florida 33431, Ph: (561) 571-0010 (**"District Manager's Office"**). The public hearings and meeting may be continued to a date, time, and place to be specified on the record. There may be occasions when staff or board members may participate by speaker telephone. Any person requiring special accommodations because of a disability or physical impairment should contact the District Manager's Office at least forty-eight (48) hours

<sup>&</sup>lt;sup>1</sup> Note, statutorily the District must adopt a proposed budget reflecting the maximum level of assessments collected to support such budget and notice if there is any increase in assessments. Therefore, the proposed budget reflects funds for anticipated wall maintenance in an abundance of caution. This practice will allow the District to avoid collecting an unplanned special assessment at a later time.

prior to the meeting. If you are hearing or speech impaired, please contact the Florida Relay Service by dialing 7-1-1, or 1-800-955-8771 (TTY) / 1-800-955-8770 (Voice), for aid in contacting the District Manager's Office.

Please note that all affected property owners have the right to appear and comment at the public hearings and meeting and may also file written objections with the District Manager's Office within twenty (20) days of issuance of this notice. Each person who decides to appeal any decision made by the Board with respect to any matter considered at the public hearings or meeting is advised that person will need a record of proceedings and that accordingly, the person may need to ensure that a verbatim record of the proceedings is made, including the testimony and evidence upon which such appeal is to be based. If you have any questions, please do not hesitate to contact the District Manager's Office.

Sincerely,

Chuck Adams District Manager

# EXHIBIT A

## Summary of O&M Assessments

- 1. **Proposed Budget / Total Revenue.** For all O&M Assessments levied to fund the Proposed Budget for Fiscal Year 2022/2023, the District expects to collect no more than **\$329,231** in gross revenue.
- 2. Unit of Measurement. The O&M Assessments are allocated on a per acre basis for undeveloped property and on an Equivalent Assessment Unit ("EAU") basis for platted lots. Your property is classified as 2 SF Platted Lots with a total of 2 EAUs.

#### 3. Schedule of O&M Assessments:

Land Use	Total # of Units / Acres	EAU Factor	Proposed Annual O&M Assessment (including collection costs / early payment discounts)
Single Family	757	1.00	\$434.91

Note that the O&M Assessments do not include any debt service assessments previously levied by the District and due to be collected for Fiscal Year 2022/2023. Moreover, pursuant to Section 197.3632(4), *Florida Statutes*, the lien amount shall serve as the "maximum rate" authorized by law for operation and maintenance assessments, such that no assessment hearing shall be held or notice provided in future years unless the assessments are proposed to be increased or another criterion within Section 197.3632(4) is met.

# 4. Proposed O&M Assessments for Your Property.

Current Annual O&M	Proposed Annual O&M	Change in
Assessment	Assessment	Annual Dollar
(October 1, 2021 – September	(October 1, 2022 – September	Amount
30, 2022)	30, 2023)	
\$466.08	\$869.82	\$403.74

5. Collection. By operation of law, the District's assessments each year constitute a lien against benefitted property located within the District just as do each year's property taxes. For Fiscal Year 2022/2023, the District intends to have the County Tax Collector collect the assessments imposed on certain developed property and will directly collect the assessments imposed on the remaining benefitted property by sending out a bill prior to, or during, November 2022. For delinquent assessments that were initially directly billed by the District, the District may initiate a foreclosure action or may place the delinquent assessments on the next year's county tax bill. IT IS IMPORTANT TO PAY YOUR ASSESSMENT BECAUSE FAILURE TO PAY WILL CAUSE A TAX CERTIFICATE TO BE ISSUED AGAINST THE PROPERTY WHICH MAY RESULT IN LOSS OF TITLE, OR FOR DIRECT BILLED ASSESSMENTS, MAY RESULT IN A FORECLOSURE ACTION, WHICH ALSO MAY RESULT IN A LOSS OF TITLE. The District's decision to collect assessments on the tax roll or by direct billing does not preclude the District from later electing to collect those or other assessments in a different manner at a future time.

# Verandah East Community Development District OFFICE OF THE DISTRICT MANAGER 2300 Glades Road, Suite 410W•Boca Raton, Florida 33431 Phone: (561) 571-0010•Toll-free: (877) 276-0889•Fax: (561) 571-0013

#### THIS IS NOT A BILL - DO NOT PAY

July 21, 2022

#### VIA FIRST CLASS MAIL

HINDMAN ROBERT E & KATHY A 9945 BUTTONDOWN LANE ZIONSVILLE, IN 46077

Parcel ID: 32-43-26-16-0000C.0170

RE: Verandah East Community Development District Fiscal Year 2022/2023 Budget and O&M Assessments

Dear Property Owner:

Pursuant to Chapters 190, and 197 *Florida Statutes*, the Verandah East Community Development District ("**District**") will be holding two public hearings and a Board of Supervisors' (**"Board"**) meeting for the purpose of adopting the District's proposed budget (**"Proposed Budget"**) for the fiscal year beginning October 1, 2022 and ending September 30, 2023 (**"Fiscal Year 2022/2023"**) and levying operations and maintenance assessments (**"O&M Assessments**") to fund the Proposed Budget for Fiscal Year 2022/2023, on August 10, 2022, at 1:00 p.m., and at 11390 Palm Beach Boulevard, First Floor, Fort Myers, Florida 33905. The District is a special purpose unit of local government established under Chapter 190, *Florida Statutes*, for the purposes of providing infrastructure and services to your community. The proposed O&M Assessment information for your property is set forth in **Exhibit A.** 

The Proposed Budget reflects the inclusion of funds for perimeter wall and fence maintenance and repair. However, subsequent to the preparation of the Proposed Budget, it has been confirmed that a valid agreement is in force with the Verandah Community Association (the "Association") for maintenance of the perimeter wall and fence. As such, it likely will not be necessary to include the anticipated amount for maintenance and repair in the East CDD final budget.<sup>1</sup> The Proposed Budget and O&M Assessment amounts are disclosed in compliance with Sections 190.008 and 197.3632, Florida Statutes.

The public hearings and meeting are open to the public and will be conducted in accordance with Florida law. A copy of the Proposed Budget and assessment roll, and the agenda, for the hearings and meeting may be obtained by contacting Wrathell, Hunt and Associates, LLC, at 2300 Glades Road, Suite 410W, Boca Raton, Florida 33431, Ph: (561) 571-0010 (**"District Manager's Office"**). The public hearings and meeting may be continued to a date, time, and place to be specified on the record. There may be occasions when staff or board members may participate by speaker telephone. Any person requiring special accommodations because of a disability or physical impairment should contact the District Manager's Office at least forty-eight (48) hours

<sup>&</sup>lt;sup>1</sup> Note, statutorily the District must adopt a proposed budget reflecting the maximum level of assessments collected to support such budget and notice if there is any increase in assessments. Therefore, the proposed budget reflects funds for anticipated wall maintenance in an abundance of caution. This practice will allow the District to avoid collecting an unplanned special assessment at a later time.

prior to the meeting. If you are hearing or speech impaired, please contact the Florida Relay Service by dialing 7-1-1, or 1-800-955-8771 (TTY) / 1-800-955-8770 (Voice), for aid in contacting the District Manager's Office.

Please note that all affected property owners have the right to appear and comment at the public hearings and meeting and may also file written objections with the District Manager's Office within twenty (20) days of issuance of this notice. Each person who decides to appeal any decision made by the Board with respect to any matter considered at the public hearings or meeting is advised that person will need a record of proceedings and that accordingly, the person may need to ensure that a verbatim record of the proceedings is made, including the testimony and evidence upon which such appeal is to be based. If you have any questions, please do not hesitate to contact the District Manager's Office.

Sincerely,

Chuck Adams District Manager

# EXHIBIT A

## Summary of O&M Assessments

- 1. **Proposed Budget / Total Revenue.** For all O&M Assessments levied to fund the Proposed Budget for Fiscal Year 2022/2023, the District expects to collect no more than **\$329,231** in gross revenue.
- 2. Unit of Measurement. The O&M Assessments are allocated on a per acre basis for undeveloped property and on an Equivalent Assessment Unit ("EAU") basis for platted lots. Your property is classified as 2 SF Platted Lots with a total of 2 EAUs.

#### 3. Schedule of O&M Assessments:

Land Use	Total # of Units / Acres	EAU Factor	Proposed Annual O&M Assessment (including collection costs / early payment discounts)
Single Family	757	1.00	\$434.91

Note that the O&M Assessments do not include any debt service assessments previously levied by the District and due to be collected for Fiscal Year 2022/2023. Moreover, pursuant to Section 197.3632(4), *Florida Statutes*, the lien amount shall serve as the "maximum rate" authorized by law for operation and maintenance assessments, such that no assessment hearing shall be held or notice provided in future years unless the assessments are proposed to be increased or another criterion within Section 197.3632(4) is met.

# 4. Proposed O&M Assessments for Your Property.

Current Annual O&M	Proposed Annual O&M	Change in
Assessment	Assessment	Annual Dollar
(October 1, 2021 – September	(October 1, 2022 – September	Amount
30, 2022)	30, 2023)	
\$466.08	\$869.82	\$403.74

5. Collection. By operation of law, the District's assessments each year constitute a lien against benefitted property located within the District just as do each year's property taxes. For Fiscal Year 2022/2023, the District intends to have the County Tax Collector collect the assessments imposed on certain developed property and will directly collect the assessments imposed on the remaining benefitted property by sending out a bill prior to, or during, November 2022. For delinquent assessments that were initially directly billed by the District, the District may initiate a foreclosure action or may place the delinquent assessments on the next year's county tax bill. IT IS IMPORTANT TO PAY YOUR ASSESSMENT BECAUSE FAILURE TO PAY WILL CAUSE A TAX CERTIFICATE TO BE ISSUED AGAINST THE PROPERTY WHICH MAY RESULT IN LOSS OF TITLE, OR FOR DIRECT BILLED ASSESSMENTS, MAY RESULT IN A FORECLOSURE ACTION, WHICH ALSO MAY RESULT IN A LOSS OF TITLE. The District's decision to collect assessments on the tax roll or by direct billing does not preclude the District from later electing to collect those or other assessments in a different manner at a future time.

# Verandah East Community Development District OFFICE OF THE DISTRICT MANAGER 2300 Glades Road, Suite 410W•Boca Raton, Florida 33431 Phone: (561) 571-0010•Toll-free: (877) 276-0889•Fax: (561) 571-0013

#### THIS IS NOT A BILL - DO NOT PAY

July 21, 2022

#### VIA FIRST CLASS MAIL

KAY EDWARD W III TR EDWARD W KAY III REVOCABLE TRUST 13409 WHISPERING OAKS DR FORT MYERS, FL 33905

Parcel ID: 32-43-26-16-0000C.0220

RE: Verandah East Community Development District Fiscal Year 2022/2023 Budget and O&M Assessments

Dear Property Owner:

Pursuant to Chapters 190, and 197 *Florida Statutes*, the Verandah East Community Development District ("**District**") will be holding two public hearings and a Board of Supervisors' (**"Board"**) meeting for the purpose of adopting the District's proposed budget (**"Proposed Budget"**) for the fiscal year beginning October 1, 2022 and ending September 30, 2023 (**"Fiscal Year 2022/2023"**) and levying operations and maintenance assessments (**"O&M Assessments**") to fund the Proposed Budget for Fiscal Year 2022/2023, on August 10, 2022, at 1:00 p.m., and at 11390 Palm Beach Boulevard, First Floor, Fort Myers, Florida 33905. The District is a special purpose unit of local government established under Chapter 190, *Florida Statutes*, for the purposes of providing infrastructure and services to your community. The proposed O&M Assessment information for your property is set forth in **Exhibit A.** 

The Proposed Budget reflects the inclusion of funds for perimeter wall and fence maintenance and repair. However, subsequent to the preparation of the Proposed Budget, it has been confirmed that a valid agreement is in force with the Verandah Community Association (the "Association") for maintenance of the perimeter wall and fence. As such, it likely will not be necessary to include the anticipated amount for maintenance and repair in the East CDD final budget.<sup>1</sup> The Proposed Budget and O&M Assessment amounts are disclosed in compliance with Sections 190.008 and 197.3632, Florida Statutes.

The public hearings and meeting are open to the public and will be conducted in accordance with Florida law. A copy of the Proposed Budget and assessment roll, and the agenda, for the hearings and meeting may be obtained by contacting Wrathell, Hunt and Associates, LLC, at 2300 Glades Road, Suite 410W, Boca Raton, Florida 33431, Ph: (561) 571-0010 (**"District Manager's Office"**). The public hearings and meeting may be continued to a date, time, and place to be specified on the record. There may be occasions when staff or board members may participate by speaker telephone. Any person requiring special accommodations because

<sup>&</sup>lt;sup>1</sup> Note, statutorily the District must adopt a proposed budget reflecting the maximum level of assessments collected to support such budget and notice if there is any increase in assessments. Therefore, the proposed budget reflects funds for anticipated wall maintenance in an abundance of caution. This practice will allow the District to avoid collecting an unplanned special assessment at a later time.

of a disability or physical impairment should contact the District Manager's Office at least forty-eight (48) hours prior to the meeting. If you are hearing or speech impaired, please contact the Florida Relay Service by dialing 7-1-1, or 1-800-955-8771 (TTY) / 1-800-955-8770 (Voice), for aid in contacting the District Manager's Office.

Please note that all affected property owners have the right to appear and comment at the public hearings and meeting and may also file written objections with the District Manager's Office within twenty (20) days of issuance of this notice. Each person who decides to appeal any decision made by the Board with respect to any matter considered at the public hearings or meeting is advised that person will need a record of proceedings and that accordingly, the person may need to ensure that a verbatim record of the proceedings is made, including the testimony and evidence upon which such appeal is to be based. If you have any questions, please do not hesitate to contact the District Manager's Office.

Sincerely,

c. Adamir'

Chuck Adams District Manager

# EXHIBIT A

# Summary of O&M Assessments

- 1. **Proposed Budget / Total Revenue.** For all O&M Assessments levied to fund the Proposed Budget for Fiscal Year 2022/2023, the District expects to collect no more than **\$329,231** in gross revenue.
- 2. Unit of Measurement. The O&M Assessments are allocated on a per acre basis for undeveloped property and on an Equivalent Assessment Unit ("EAU") basis for platted lots. Your property is classified as 2 SF Platted Lots with a total of 2 EAUs.

# 3. Schedule of O&M Assessments:

Land Use	Total # of Units / Acres	EAU Factor	Proposed Annual O&M Assessment (including collection costs / early payment discounts)
Single Family	757	1.00	\$434.91

Note that the O&M Assessments do not include any debt service assessments previously levied by the District and due to be collected for Fiscal Year 2022/2023. Moreover, pursuant to Section 197.3632(4), *Florida Statutes*, the lien amount shall serve as the "maximum rate" authorized by law for operation and maintenance assessments, such that no assessment hearing shall be held or notice provided in future years unless the assessments are proposed to be increased or another criterion within Section 197.3632(4) is met.

# 4. Proposed O&M Assessments for Your Property.

Current Annual O&M	Proposed Annual O&M	Change in
Assessment	Assessment	Annual Dollar
(October 1, 2021 – September	(October 1, 2022 – September	Amount
30, 2022)	30, 2023)	
\$466.08	\$869.82	\$403.74

5. Collection. By operation of law, the District's assessments each year constitute a lien against benefitted property located within the District just as do each year's property taxes. For Fiscal Year 2022/2023, the District intends to have the County Tax Collector collect the assessments imposed on certain developed property and will directly collect the assessments imposed on the remaining benefitted property by sending out a bill prior to, or during, November 2022. For delinquent assessments that were initially directly billed by the District, the District may initiate a foreclosure action or may place the delinquent assessments on the next year's county tax bill. IT IS IMPORTANT TO PAY YOUR ASSESSMENT BECAUSE FAILURE TO PAY WILL CAUSE A TAX CERTIFICATE TO BE ISSUED AGAINST THE PROPERTY WHICH MAY RESULT IN LOSS OF TITLE, OR FOR DIRECT BILLED ASSESSMENTS, MAY RESULT IN A FORECLOSURE ACTION, WHICH ALSO MAY RESULT IN A LOSS OF TITLE. The District's decision to collect assessments on the tax roll or by direct billing does not preclude the District from later electing to collect those or other assessments in a different manner at a future time.

# Verandah East Community Development District OFFICE OF THE DISTRICT MANAGER 2300 Glades Road, Suite 410W•Boca Raton, Florida 33431 Phone: (561) 571-0010•Toll-free: (877) 276-0889•Fax: (561) 571-0013

#### THIS IS NOT A BILL - DO NOT PAY

July 21, 2022

#### VIA FIRST CLASS MAIL

UNKNOWN HEIRS OF VAN TONDER BRUWER WESSEL 12360 HAMMOCK CREEK WAY FORT MYERS, FL 33905

Parcel ID: 32-43-26-16-0000A.0220

RE: Verandah East Community Development District Fiscal Year 2022/2023 Budget and O&M Assessments

Dear Property Owner:

Pursuant to Chapters 190, and 197 *Florida Statutes*, the Verandah East Community Development District ("**District**") will be holding two public hearings and a Board of Supervisors' (**"Board"**) meeting for the purpose of adopting the District's proposed budget (**"Proposed Budget"**) for the fiscal year beginning October 1, 2022 and ending September 30, 2023 (**"Fiscal Year 2022/2023"**) and levying operations and maintenance assessments (**"O&M Assessments**") to fund the Proposed Budget for Fiscal Year 2022/2023, on August 10, 2022, at 1:00 p.m., and at 11390 Palm Beach Boulevard, First Floor, Fort Myers, Florida 33905. The District is a special purpose unit of local government established under Chapter 190, *Florida Statutes*, for the purposes of providing infrastructure and services to your community. The proposed O&M Assessment information for your property is set forth in **Exhibit A.** 

The Proposed Budget reflects the inclusion of funds for perimeter wall and fence maintenance and repair. However, subsequent to the preparation of the Proposed Budget, it has been confirmed that a valid agreement is in force with the Verandah Community Association (the "Association") for maintenance of the perimeter wall and fence. As such, it likely will not be necessary to include the anticipated amount for maintenance and repair in the East CDD final budget.<sup>1</sup> The Proposed Budget and O&M Assessment amounts are disclosed in compliance with Sections 190.008 and 197.3632, Florida Statutes.

The public hearings and meeting are open to the public and will be conducted in accordance with Florida law. A copy of the Proposed Budget and assessment roll, and the agenda, for the hearings and meeting may be obtained by contacting Wrathell, Hunt and Associates, LLC, at 2300 Glades Road, Suite 410W, Boca Raton, Florida 33431, Ph: (561) 571-0010 (**"District Manager's Office"**). The public hearings and meeting may be continued to a date, time, and place to be specified on the record. There may be occasions when staff or board members may participate by speaker telephone. Any person requiring special accommodations because of a disability or physical impairment should contact the District Manager's Office at least forty-eight (48) hours

<sup>&</sup>lt;sup>1</sup> Note, statutorily the District must adopt a proposed budget reflecting the maximum level of assessments collected to support such budget and notice if there is any increase in assessments. Therefore, the proposed budget reflects funds for anticipated wall maintenance in an abundance of caution. This practice will allow the District to avoid collecting an unplanned special assessment at a later time.

prior to the meeting. If you are hearing or speech impaired, please contact the Florida Relay Service by dialing 7-1-1, or 1-800-955-8771 (TTY) / 1-800-955-8770 (Voice), for aid in contacting the District Manager's Office.

Please note that all affected property owners have the right to appear and comment at the public hearings and meeting and may also file written objections with the District Manager's Office within twenty (20) days of issuance of this notice. Each person who decides to appeal any decision made by the Board with respect to any matter considered at the public hearings or meeting is advised that person will need a record of proceedings and that accordingly, the person may need to ensure that a verbatim record of the proceedings is made, including the testimony and evidence upon which such appeal is to be based. If you have any questions, please do not hesitate to contact the District Manager's Office.

Sincerely,

Chuck Adams District Manager

# EXHIBIT A

## Summary of O&M Assessments

- 1. **Proposed Budget / Total Revenue.** For all O&M Assessments levied to fund the Proposed Budget for Fiscal Year 2022/2023, the District expects to collect no more than **\$329,231** in gross revenue.
- 2. Unit of Measurement. The O&M Assessments are allocated on a per acre basis for undeveloped property and on an Equivalent Assessment Unit ("EAU") basis for platted lots. Your property is classified as 2 SF Platted Lots with a total of 2 EAUs.

#### 3. Schedule of O&M Assessments:

Land Use	Total # of Units / Acres	EAU Factor	Proposed Annual O&M Assessment (including collection costs / early payment discounts)
Single Family	757	1.00	\$434.91


Note that the O&M Assessments do not include any debt service assessments previously levied by the District and due to be collected for Fiscal Year 2022/2023. Moreover, pursuant to Section 197.3632(4), *Florida Statutes*, the lien amount shall serve as the "maximum rate" authorized by law for operation and maintenance assessments, such that no assessment hearing shall be held or notice provided in future years unless the assessments are proposed to be increased or another criterion within Section 197.3632(4) is met.

# 4. Proposed O&M Assessments for Your Property.

· · ·	
Proposed Annual O&M	Change in
Assessment	Annual Dollar
(October 1, 2022 – September	Amount
30, 2023)	
\$869.82	\$403.74
	Assessment (October 1, 2022 – September 30, 2023)

5. Collection. By operation of law, the District's assessments each year constitute a lien against benefitted property located within the District just as do each year's property taxes. For Fiscal Year 2022/2023, the District intends to have the County Tax Collector collect the assessments imposed on certain developed property and will directly collect the assessments imposed on the remaining benefitted property by sending out a bill prior to, or during, November 2022. For delinquent assessments that were initially directly billed by the District, the District may initiate a foreclosure action or may place the delinquent assessments on the next year's county tax bill. IT IS IMPORTANT TO PAY YOUR ASSESSMENT BECAUSE FAILURE TO PAY WILL CAUSE A TAX CERTIFICATE TO BE ISSUED AGAINST THE PROPERTY WHICH MAY RESULT IN LOSS OF TITLE, OR FOR DIRECT BILLED ASSESSMENTS, MAY RESULT IN A FORECLOSURE ACTION, WHICH ALSO MAY RESULT IN A LOSS OF TITLE. The District's decision to collect assessments on the tax roll or by direct billing does not preclude the District from later electing to collect those or other assessments in a different manner at a future time.

# VERANDAH EAST COMMUNITY DEVELOPMENT DISTRICT



#### **RESOLUTION 2022-08**

A RESOLUTION OF THE BOARD OF SUPERVISORS OF THE VERANDAH EAST COMMUNITY DEVELOPMENT DISTRICT MAKING A DETERMINATION OF BENEFIT AND IMPOSING SPECIAL ASSESSMENTS FOR FISCAL YEAR 2022/2023; PROVIDING FOR THE COLLECTION AND ENFORCEMENT OF SPECIAL ASSESSMENTS, INCLUDING BUT NOT LIMITED TO PENALTIES AND INTEREST THEREON; CERTIFYING AN ASSESSMENT ROLL; PROVIDING FOR AMENDMENTS TO THE ASSESSMENT ROLL; PROVIDING A SEVERABILITY CLAUSE; AND PROVIDING AN EFFECTIVE DATE.

WHEREAS, the Verandah East Community Development District ("District") is a local unit of special-purpose government established pursuant to Chapter 190, *Florida Statutes*, for the purpose of providing, operating and maintaining infrastructure improvements, facilities and services to the lands within the District; and

WHEREAS, the District is located in Lee County, Florida ("County"); and

WHEREAS, the District has constructed or acquired various infrastructure improvements and provides certain services in accordance with the District's adopted capital improvement plan and Chapter 190, *Florida Statutes*; and

WHEREAS, the Board of Supervisors ("Board") of the District hereby determines to undertake various operations and maintenance and other activities described in the District's budget ("Adopted Budget") for the fiscal year beginning October 1, 2022 and ending September 30, 2023 ("Fiscal Year 2022/2023"), attached hereto as Exhibit "A;" and

WHEREAS, the District must obtain sufficient funds to provide for the operation and maintenance of the services and facilities provided by the District as described in the Adopted Budget; and

**WHEREAS,** the provision of such services, facilities, and operations is a benefit to lands within the District; and

**WHEREAS,** Chapter 190, *Florida Statutes*, provides that the District may impose special assessments on benefitted lands within the District; and

WHEREAS, it is in the best interests of the District to proceed with the imposition of the special assessments for operations and maintenance in the amount set forth in the Adopted Budget; and

WHEREAS, the District has previously levied an assessment for debt service, which the District desires to collect for Fiscal Year 2022/2023; and

WHEREAS, Chapter 197, *Florida Statutes*, provides a mechanism pursuant to which such special assessments may be placed on the tax roll and collected by the local tax collector

("**Uniform Method**"), and the District has previously authorized the use of the Uniform Method by, among other things, entering into agreements with the Property Appraiser and Tax Collector of the County for that purpose; and

WHEREAS, it is in the best interests of the District to adopt the assessment roll ("Assessment Roll") attached to this Resolution as Exhibit "B," and to certify the portion of the Assessment Roll related to certain developed property ("Tax Roll Property") to the County Tax Collector pursuant to the Uniform Method and to directly collect the portion of the Assessment Roll relating to the remaining property ("Direct Collect Property"), all as set forth in Exhibit "B;" and

**WHEREAS,** it is in the best interests of the District to permit the District Manager to amend the Assessment Roll adopted herein, including that portion certified to the County Tax Collector by this Resolution, as the Property Appraiser updates the property roll for the County, for such time as authorized by Florida law.

# NOW, THEREFORE, BE IT RESOLVED BY THE BOARD OF SUPERVISORS OF THE VERANDAH EAST COMMUNITY DEVELOPMENT DISTRICT:

**SECTION 1.** BENEFIT & ALLOCATION FINDINGS. The provision of the services, facilities, and operations as described in Exhibit "A" confers a special and peculiar benefit to the lands within the District, which benefit exceeds or equals the cost of the assessments. The allocation of the assessments to the specially benefitted lands is shown in Exhibits "A" and "B," and is hereby found to be fair and reasonable.

**SECTION 2.** Assessment IMPOSITION. Pursuant to Chapter 190, *Florida Statutes*, and using the procedures authorized by Florida law for the levy and collection of special assessments, a special assessment for operation and maintenance is hereby imposed and levied on benefitted lands within the District and in accordance with **Exhibits "A" and "B."** The lien of the special assessments for operations and maintenance imposed and levied by this Resolution shall be effective upon passage of this Resolution. Moreover, pursuant to Section 197.3632(4), *Florida Statutes*, the lien amount shall serve as the "maximum rate" authorized by law for operation and maintenance assessments.

# **SECTION 3.** COLLECTION AND ENFORCEMENT; PENALTIES; INTEREST.

- A. **Tax Roll Assessments.** The operations and maintenance special assessments and previously levied debt service special assessments imposed on the Tax Roll Property shall be collected at the same time and in the same manner as County taxes in accordance with the Uniform Method, as set forth in **Exhibits "A" and "B."**
- B. **Direct Bill Assessments.** The operations and maintenance special assessments and previously levied debt service special assessments imposed on the Direct Collect Property shall be collected directly by the District in accordance with Florida law, as set forth in **Exhibits "A" and "B."**

C. **Future Collection Methods.** The decision to collect special assessments by any particular method – e.g., on the tax roll or by direct bill – does not mean that such method will be used to collect special assessments in future years, and the District reserves the right in its sole discretion to select collection methods in any given year, regardless of past practices.

**SECTION 4. ASSESSMENT ROLL.** The Assessment Roll, attached to this Resolution as **Exhibit "B,"** is hereby certified for collection. That portion of the Assessment Roll which includes the Tax Roll Property is hereby certified to the County Tax Collector and shall be collected by the County Tax Collector in the same manner and time as County taxes. The proceeds therefrom shall be paid to the District.

**SECTION 5.** ASSESSMENT ROLL AMENDMENT. The District Manager shall keep apprised of all updates made to the County property roll by the Property Appraiser after the date of this Resolution, and shall amend the Assessment Roll in accordance with any such updates, for such time as authorized by Florida law, to the County property roll. After any amendment of the Assessment Roll, the District Manager shall file the updates in the District records.

**SECTION 6. SEVERABILITY.** The invalidity or unenforceability of any one or more provisions of this Resolution shall not affect the validity or enforceability of the remaining portions of this Resolution, or any part thereof.

**SECTION 7. EFFECTIVE DATE.** This Resolution shall take effect upon the passage and adoption of this Resolution by the Board.

**PASSED AND ADOPTED** this 10th day of August, 2022.

ATTEST:

# VERANDAH EAST COMMUNITY DEVELOPMENT DISTRICT

Secretary/Assistant Secretary

Chair/Vice Chair, Board of Supervisors

Exhibit A: Budget Exhibit B: Assessment Roll (Uniform Method) Assessment Roll (Direct Collect) Exhibit A: Budget

Exhibit B: Assessment Roll (Uniform Method) Assessment Roll (Direct Collect)

# VERANDAH EAST COMMUNITY DEVELOPMENT DISTRICT





Wrathell, Hunt and Associates, LLC

# **MEMORANDUM**

	$\frac{1}{1}$
Cc:	File
Subject:	Consideration of Award of Contract – Lake & Wetland Maintenance
From:	Shane Willis – Operations Manager Cleo Adams – District Manager
To:	Verandah East & Verandah West Board of Supervisors
Date:	August 10, 2022

Your current lake and wetland contract expired on 5/31/22, District Staff negotiated with Solitude to continue service on a month-to-month basis. Staff recently solicited a Request for Proposals (RFP) with three submitting bids, based on the contract specifications provided by the District.

A total of four lake & wetlands maintenance companies were contacted with the three below providing proposals. As is typical with the District's contracts, this is a one year contract with a second year option to renew, at the sole discretion of the District. The financial tabulation is as follows:

Company:	1 <sup>st</sup> Year Price:	2 <sup>nd</sup> Year Price:
Crosscreek Environmental	\$242,833.00	\$242,833.00
• Solitude Lake Management	\$123,209.00	\$123,209.00
• Superior Waterways	\$134,169.77	\$134,169.77

Solitude Lake Management has been in the industry for numerous years and have the capability of maintaining the contract. Solitude, has been maintaining your Lakes and Wetlands for 16 years with minimal concerns and provide a wide range of aquatic and wetland services.

Superior Waterway Services, Inc. was founded in 1999 out of Riviera Beach, Fl with a SW Florida office in North Port and provide a wide range of aquatic and wetlands services. Their confirmed references are Cedar Hammock, Hideaway Beach Club, & Pelican Preserve



Wrathell, Hunt and Associates, LLC


Crosscreek Environmental has been in business for 15 years with an office located in Cape Coral, Florida and provide a wide range of aquatic services. Their confirmed references are Naples Bath & Tennis Club and Fiddlesticks.

Of the three submitting contractors, Solitude Lake Management; your current contractor, is one of the major players throughout the state for Lake and Wetland maintenance and have substantial local presence. They have been in this industry for numerous years and have the stability, knowledge and resources to perform the scope of services under the District's contract. The current contract price \$115,164.00 and Solitude Lake Management has submitted this year's contract \$123,209.00 with a second year option of the same, which is a \$8,045.00 increase (approx. 6.5%).

It is staff's opinion that Solitude Lake Management has demonstrated the ability to successfully manage the lake and wetland systems at Verandah East & West. Additionally, they continue to successfully contract for the same services at the following CDD's, Bayside, Bay Creek, Fiddler's Creek 1 & 2, Mediterra and The Brooks. These Districts utilize the same scope of service specifications.

The District's have proposed a combined budget of \$123,050.00 for this service in Fiscal Year 2023.

# VERANDAH EAST COMMUNITY DEVELOPMENT DISTRICT





#### SERVICES CONTRACT

CUSTOMER NAME: Verandah East & West CDD SUBMITTED TO: Cleo Adams #239-498-9020 <u>crismondc@whhassociates.com</u> CONTRACT DATE: April 6, 2022 SUBMITTED BY: Jeff Moding SERVICES: Vegetation Trim back from fence lines (Map attached)

This agreement (the "Agreement") is made as of the date indicated above, and is by and between SOLitude Lake Management, LLC ("Solitude" or the "Company") and the customer identified above (the "Customer") on the terms and conditions set forth in this Agreement.

1. <u>The Services</u>. SOLitude will provide services at the Customer's property as described in Schedule A attached hereto:

2. <u>PAYMENT TERMS.</u> The fee for the Services is **\$2,250.00**. The service fee will be invoiced to Customer by SOLitude following completion of the Services.

For any work completed or materials in storage on the customer's behalf at the end of each month, the company will invoice and the customer will be responsible for paying the percent of the total work completed as of that date, less any previous deposit paid. Should the work performed be subject to any local, state, or federal jurisdiction, agency, or other organization of authority for sales or other taxes or fees in addition to those expressly covered by this contract, customer will be invoiced and responsible for paying said additional taxes in addition to the fee above. Customer agrees to pay all invoices within thirty (30) days of invoice date. The Customer will be liable for any returned check fees and any collection costs, including reasonable attorney fees and court costs, for any invoices not otherwise timely paid, and interest at the rate of 1% per month may be added to all unpaid invoices. Company shall be reimbursed by the Customer for any non-routine expenses, administrative fees, compliance fees, or any other similar expense that are incurred as a result of requirements placed on the Company by the Customer that are not covered specifically by the written specifications of this contract.

3. <u>TERM AND EXPIRATION</u>. This Agreement is for a one-time service as described in the attached Schedule A. Any additional services will be provided only upon additional terms as agreed to by the parties in writing.

4. <u>DISCLAIMER.</u> SOLitude is not responsible for the failure of any treatment, equipment installation, or other work that result from dam or other structural failures, severe weather and storms, flooding, or other acts of God that are outside of the control of SOLitude.

**Competitively Sensitive & Proprietary Materials** – The information contained herein is the intellectual property of SŌLitude Lake Management. Recipient may not disclose to any outside party any proprietary information, processes, or pricing contained in this document or any of its attachments without the prior written consent of SŌLitude Lake Management. This document is provided to the recipient in good faith and it shall be the responsibility of the recipient to keep the information contained herein confidential.



Customer understands and acknowledges that there are irrigation restrictions associated with many of the products used to treat lakes and ponds. The customer is responsible for notifying SOLitude in advance of the contract signing and the start of the contract if they utilize any of the water in their lakes or ponds for irrigation purposes. The customer accepts full responsibility for any issues that may arise from the irrigation of turf, ornamentals, trees, crops, or any other plants as a result of treated water being used by the customer for irrigation without the consent or knowledge of SOLitude.

Although there is rarely direct fish toxicity with the products used for treatment when applied at the labeled rate, or the installation and normal operation of the equipment we install, there is a risk under certain circumstances of significant dissolved oxygen drops. This risk is most severe in times of extremely hot weather and warm water temperatures, as these are the conditions during which dissolved oxygen levels are naturally at their lowest levels. Oftentimes lakes and ponds will experience natural fish kills under these conditions even if no work is performed. Every effort, to include the method and timing of application, the choice of products and equipment used, and the skill and training of the staff, is made to avoid such problems. However, the customer understands and accepts that there is always a slight risk of the occurrence of adverse conditions outside the control of SOLitude that will result in the death of some fish and other aquatic life. The customer agrees to hold SOLitude harmless for any issues with fish or other aquatic life which occur as described above, or are otherwise outside the direct control of the SOLitude, unless there is willful negligence on the part of SOLitude.

While SOLitude Lake Management LLC makes every effort to thoroughly inspect the site before providing this contract proposal or beginning any work, it is possible, without fault or negligence, that unforeseen circumstances may arise, or that hidden conditions on the site might be found in the course of the performance of the contract work, which would result in additional time or material costs that exceed this contract pricing. Should this occur, the customer will be notified of these unforeseen circumstances or conditions and be responsible for the costs associated with remedying. By signing this agreement, the customer acknowledges that they have informed SOLitude Lake Management® of all known and relevant current site conditions that would be reasonable to expect could affect our ability to successfully complete the contract work.

5. <u>INSURANCE AND LIMITATION OF LIABILITY</u>. Solitude will maintain general liability and property damage insurance as necessary given the scope and nature of the Services. The Company will be responsible for those damages, claims, causes of action, injuries or legal costs to the extent of its own direct negligence or misconduct, and then only to an amount not to exceed the annual value of this Agreement. In no event will any party to this Agreement be liable to the other for incidental, consequential or purely economic damages.

6. <u>FORCE MAJEURE</u>. The Company shall not be liable for any delay in performing the Services, nor liable for any failure to provide the Services, due to any cause beyond its reasonable control.

**Competitively Sensitive & Proprietary Materials** – The information contained herein is the intellectual property of SŌLitude Lake Management. Recipients may not disclose to any outside party any proprietary information, processes, or pricing contained in this document or any of its attachments without the prior written consent of SŌLitude Lake Management. This document is provided to the recipient in good faith and it shall be the responsibility of the recipient to keep the information contained herein confidential.



7. <u>ANTI-CORRUPTION AND BRIBERY.</u> Each party represents that neither it nor anyone acting on its behalf has offered, given, requested or accepted any undue financial or other advantage of any kind in entering into this Agreement, and that it will comply with all applicable laws and regulations pertaining to corruption, competition and bribery in carrying out the terms and conditions of this Agreement.

8. <u>GOVERNING LAW</u>. This Agreement shall be governed and construed in accordance with the laws of the state in which the Services are performed.

9. <u>ENTIRE AGREEMENT</u>. This Agreement constitutes the entire agreement between the parties with respect to the subject matter and replaces any prior agreements or understandings, whether in writing or otherwise. This Agreement may not be modified or amended except by written agreement executed by both parties. In the event that any provision of this Agreement is determined to be void, invalid, or unenforceable, the validity and enforceability of the remaining provisions of this Agreement shall not be affected.

10. <u>NOTICE</u>. Any written notice provided under this Agreement may be sent via overnight mail, certified mail, hand delivery or electronic mail with delivery confirmation, to the individuals and addresses listed below.

11. <u>BINDING</u>. This Agreement shall inure to the benefit of and be binding upon the legal representatives and successors of the parties.

12. <u>FUEL/TRANSPORTATION SURCHARGE.</u> Like many other companies that are impacted by the price of gasoline, a rise in gasoline prices may necessitate a fuel surcharge. As such, the Company reserves the right to add a fuel surcharge to Customer's invoice for any increase in the cost of fuel as measured above the same time period in the prior year (by the National U.S. Average Motor Gasoline-Regular Fuel Price per Gallon Index reported by the U.S. Department of Energy). The surcharge may be adjusted monthly (up or down) with the price of gasoline.

13. <u>E-Verify</u>. Solitude Lake Management LLC utilizes the federal E-Verify program in contracts with public employers as required by Florida State law, and acknowledges all the provisions of Florida Statute 448.095 are incorporated herein by reference and hereby certifies it will comply with the same.

**Competitively Sensitive & Proprietary Materials** – The information contained herein is the intellectual property of SŌLitude Lake Management. Recipients may not disclose to any outside party any proprietary information, processes, or pricing contained in this document or any of its attachments without the prior written consent of SŌLitude Lake Management. This document is provided to the recipient in good faith and it shall be the responsibility of the recipient to keep the information contained herein confidential.

Services Contract Page 4 of 6



#### ACCEPTED AND APPROVED:

SOLITUDE LAKE MANAGEMENT, LLC.

Verandah **East** & West CDD

Please Remit All Payments to:	Customer's Address for Notice Purposes:
Date:	Date:
Title:	Title:
Printed Name:	Printed Name:
Signature:	Signature:

1320 Brookwood Drive Suite H9220 Bonita Beach Road Suite 214 Bonita Springs, FL 34135Little Rock AR 72202

Please Mail All Contracts to:

2844 Crusader Circle, Suite 450 Virginia Beach, VA 23453

**Competitively Sensitive & Proprietary Materials** – The information contained herein is the intellectual property of SŌLitude Lake Management. Recipients may not disclose to any outside party any proprietary information, processes, or pricing contained in this document or any of its attachments without the prior written consent of SŌLitude Lake Management. This document is provided to the recipient in good faith and it shall be the responsibility of the recipient to keep the information contained herein confidential.



#### **SCHEDULE A - SERVICES**

#### FENCE TRIMMING SERVICES

- 1. Solitude Staff will trIm back vegetation from the fence lines highlighted in red on the attached map.
- 2. Solitude will trim back fallen trees, live tree limbs, palmetto fronds, and vine growth from the chain link fence in the areas highlighted with a bold red line at Verandah **East** CDD,
- 3. Live trees will be trimmed but not cut out.
- 4. Cut material will be dispersed in the surrounding area.
- 5. This proposal does not include debris disposal.

#### Permitting (when applicable):

- 1. SOLitude staff will NOT be responsible for the following:
  - a. Obtaining any Federal, state, or local permits required to perform any work specified in this contract where applicable.
  - b. Attending any public hearings or meetings with regulators as required in support of the permitting process.
  - c. Filing of any notices or year-end reports with the appropriate agency as required by any related permit.
  - d. Notifying the Customer of any restrictions or special conditions put on the site with respect to any permit received, where applicable.

#### Customer Responsibilities (when applicable):

- 1. Customer will be responsible for the following:
  - a. Providing information required for the permit application process upon request.
  - b. Providing Certified Abutters List for abutter notification where required.
  - c. Perform any public filings or recordings with any agency or commission associated with the permitting process, if required.
  - d. Compliance with any other special requirements or conditions required by the local municipality.
  - e. Compliance and enforcement of temporary water-use restrictions where applicable.

#### General Qualifications:

**Competitively Sensitive & Proprietary Materials** – The information contained herein is the intellectual property of SŌLitude Lake Management. Recipients may not disclose to any outside party any proprietary information, processes, or pricing contained in this document or any of its attachments without the prior written consent of SŌLitude Lake Management. This document is provided to the recipient in good faith and it shall be the responsibility of the recipient to keep the information contained herein confidential.



- 1. Company is a licensed pesticide applicator in the state in which service is to be provided.
- 2. Individual Applicators are Certified Pesticide Applicators in Aquatics, Public Health, Forestry, Right of Way, and Turf/Ornamental as required in the state in which service is to be provided.
- 3. Company is a SePRO Preferred Applicator and dedicated Steward of Water. Each individual applicator has been trained and educated in the water quality testing and analysis required for prescriptive site-specific water quality management and utilizes an integrated approach that encompasses all aspects of ecologically balanced management. Each applicator has received extensive training in the proper selection, use, and application of all aquatic herbicides, algaecides, adjuvants, and water quality enhancement products necessary to properly treat our Customers' lakes and ponds as part of an overall integrated pest management program.
- 4. Company guarantees that all products used for treatment are EPA registered and labeled as appropriate and safe for use in lakes, ponds, and other aquatic sites, and are being applied in a manner consistent with their labeling.
- 5. All pesticide applications made directly to the water or along the shoreline for the control of algae, aquatic weeds, or other aquatic pests as specified in this contract will meet or exceed all of the Company's legal regulatory requirements as set forth by the EPA and related state agencies for NPDES and FIFRA. Company will perform treatments that are consistent with NPDES compliance standards as applicable in and determined by the specific state in which treatments are made. All staff will be fully trained to perform all applications in compliance with all federal, state, and local law.
- 6. Company will furnish the personnel, vehicles, boats, equipment, materials, and other items required to provide the foregoing at its expense.

**Competitively Sensitive & Proprietary Materials** – The information contained herein is the intellectual property of SŌLitude Lake Management. Recipients may not disclose to any outside party any proprietary information, processes, or pricing contained in this document or any of its attachments without the prior written consent of SŌLitude Lake Management. This document is provided to the recipient in good faith and it shall be the responsibility of the recipient to keep the information contained herein confidential.

# VERANDAH EAST COMMUNITY DEVELOPMENT DISTRICT




#### Fixed Structure Inspection Form

(to be filled out for each structure regardless of findings)

Date: 6/23/22	
Structure 1.D.: K2	
Type of Structure: Weir	
(Le. centrol structure, headwall etc.)	
Structural Inspection: To include digitul plants with brief narrative identifying any observed damage or datationation that is considered to be above and beyond normal wear and tear. Good	
Functional Inspection: To include digital plates with brief narrative identifying any conditions that may be having a negative impact on the Anotionality of the stateture (i.e. sediment in the bottom of a culvert and the estimated percentage of pipe plugged) None	ų.
Additional Conditions Observed: To include photos, as appropriate, with order narrative identifying any additional conditions that may have an import on the anyonare	
Treat vegetation around the opening	
Photo Numbers that Correspond with this report:	

...




#### **Fixed Structure Inspection Form**


(to be filled out for each structure regardless of findings)

Date: 6/23/22	
Structure I.D.: G15	
Type of Structure: Weir	
(i.e. control muchane, headwall cic.)	
Structural Inspection:	
To include digital photo with brief narrath e identifying any observed damage or detationation that is considered to be	
above and beyond normst wear and tear	
Good	-
	-
	_
	-
Functional Inspection:	
To include digital photo with brief narrative identifying any conditions that may be having a negative impact on the	
Emotionality of the structure. (i.e. sediment in the bottom of a culvert and the estimated percentage of pipe plugged)	
None	- 6
	_
	_
Additional Conditions Observed:	
To include photos, as appropriate, with brief narrative identifying any additional comilitions stat may have an impact on	
Treat vegetation around the opening	<u> </u>
	_
Photo Numbers that Correspond with this report:	

 $^{+}$ 



	Fixed Structure Inspection Form	
	(to be filled out for each structure regardless of findings)	
	6/23/22	
Structure I.D.: G1		
Type of Structure: WE		
(i.e. control structure, beadwall etc.)		
Structural Inspection:		
	Ying any observed damage or detailoration that is considered to be	
above and beyond normal wear and tear.		
Good		
····		
Functional Inspection:		
•	fying any conditions that may be having a negative impact on the	
functionality of the structure. (i.e. sediment in the	borrow of a culver we the eximpted percentage of pipa plugged)	
None		ť.
······································		
Additional Conditions Obse	incad •	
	sive identifying any additional conditions that may have as impact on	
the structure		
Treat vegetation arou	and the opening	
		•
Directory New York Constraints	and white static managers =	
Photo Numbers that Correspo	ond with this report:	



#### Fixed Structure Inspection Form

(to be filled out for each structure regardless of findings)

Date: 6/23/22	
Structure I.D.: A3B	
Type of Structure: Weir	
(I.e. control structure, headwall etc.)	
Structural Inspection:	
To include digital photo with brief sattable identifying any observed durings or detarioration that is considered to be	
above and beyond normal wear and tear.	
Good	
Functional Inspection:	
To include digital photo with brief nerrative identifying any coorditions that may be having a negative impact on the	
functionality of the structure. (I.e. sediment in the bottom of a culven and the estimated percentage of sina plagged)	
None	
None	
Additional Conditions Observed:	
To include photos, as appropriate, with brief narrative identifying any additional conditions that may have no implicit on	
the almosture	
Treat vegetation around the opening	
Photo Numbers that Correspond with this report:	


••



Fixed Structure Inspection Form
(to be filled out for each structure regardless of findings)
Date: 6/23/22
Structure I.D.: B
Type of Structure: Weir (Le control structure, headwalf etc.)
Structural Inspection: To include digital photo with brief narrative identifying any observed damage or deterioration that is considered to be
above and beyond normal wear and tear. Good
Functional Inspection: To include digital photo with brief parative identifying any conditions that may be baying a negative impact on the functionality of the structure. (i.e. sediment in the bottom pf a culven and the estimated percentage of pipe plugged)
None
Additional Conditions Observed: To include photos, as appropriate, with brief narrative identifying any additional conditions that may have an impact on
the structure
None

Photo Numbers that Correspond with this report: \_\_\_\_\_\_


..



Fixed Structure Inspection Form	
(to be filled out for each structure regardless of findings)	
Date: 6/23/22	
Structure I.D.: A8	
Type of Structure: Weir (Le control structure, headwall cic.)	
Structural Inspection: To include digital photo with brief narrative identifying any observed damage or deterioration that is considered to be	
above and beyond normal wear and leas.	
Good	
Functional Inspection: To include digital photo with brief narrative identifying any conditions that may be having a negative impact on the functionality of the structure (i.e. sediment in the bottom of a culven and the emimated percentage of pipe plugged)	
None	ç
Additional Conditions Observed: To include photos, as appropriate, with brief narrative identifying any additional conditions that may have an impact on the structure	
None	
	-

Photo Numbers that Correspond with this report: 1

••




•

 $\mathcal{C}$ 

# Fixed Structure Inspection Form

(to be filled out for each structure regardless of findings)

Date: 6/23/22	
Structure I.D.: H1	
Type of Structure: Weir	
(i.e. control structure, headwall eu.)	
Structural Inspection:	
To include digital photo with brief narrative identifying any observed damage or deterioration that is considered to be	
store and beyond normal wear and tear	
Good	-
	-
T.	
	•
	-
Functional Inspection:	
To include digital photo with brief narrative identifying my conditions that may be having a negative impact on the	
knotionality of the structure. (I.e. sediment in the bottom of a culvert and the estimated percentage of pipe plugged)	
None	(
	-
	-
· · · · · · · · · · · · · · · · · · ·	-
	-
Addition of Conditions Observed.	
Additional Conditions Observed: To include photos, as appropriate, with brief narrative identifying any additional conditions that may have an impact on	
to used of protos, as appropriate, with other narrative locatinging any additional columnia staticity neveres induce on the atructure	
Need to trim willow growing over weir	-
	-
Photo Numbers that Correspond with this report: 1	




#### **Fixed Structure Inspection Form**

(to be filled out for each structure regardless of findings)

Date: 6/23/22	
Structure I.D.: H14	
Type of Structure: Weir	
(Le centrol reveture, headwail etc.)	
Structural Inspection:	
To include digital photo with brief natrative identifying any observed danuge or deterioration that is considered to be	
tion house the source of the synde	
Good	
Functional Inspection:	
To include digital photo with brief narrative identifying any cooditions that may be baring a negative impact on the	
functionality of the structure. (I.e. sediment in the bottom of a culvert and the estimated purcentage of pipe plugged)	
None	
Additional Conditions Observed:	
To include photos, as appropriate, with brief narrative identifying any additional conditions that may have an impact on	
the alructure	
Treat vegetation around the opening	
Photo Numbers that Correspond with this report: 1	

÷+




# Fixed Structure Inspection Form

(to be filled out for each structure regardless of findings)

Date: 6/23/22	
Structure I.D.: H8B	
Type of Structure: Weir	
(i.e. control structure, headwall cic.)	
Structural Inspection:	
To include digital photo with brief narrath e identifying any observed damage or deterioration the is considered to be	
above and beyond normal wear and tear.	
Good	
Functional Inspection:	
To include digital photo with brief nerrative identifying any conditions that may be having a negative impact on the	
Emotionality of the structure. (I.e. sediment in the bottom of a culvert and the entitieted percentage of size plugged)	
None	
	•
Additional Conditions Observed:	
To include photon, as appropriate, with brief marrative identifying any additional conditions that may have an impact ou	
the atructure	
None	-
	_
	-
Photo Numbers that Correspond with this report:	

.1



# **Fixed Structure Inspection Form** (to be filled out for each shucture regardless of findings) Date: 6/23/22 Structure I.D.: E1 Type of Structure: Weir (i.e. control structure, headwall etc.) Structural Inspection: To include digital photo with brief narrative identifyley any observed damage or deterioration that is considered to be above and beyond normal wear and tear. Good

#### Functional Inspection:

To include digital photo with brief nanative identifying any conditions that may be baving a negative impact on the

Enclionality of the structure. (i.e. sediment in the bottom of a culvert and the estimated percentage of pipe plugged)

#### None

None	 	 - 5
	 	 _


#### Additional Conditions Observed:

To include photos, as appropriate, with brief narrative identifying any additional conditions that may have an impact or.

the structure

None

Photo Numbers that Correspond with this report:	1	
---	---	--




#### **Fixed Structure Inspection Form**

(to be filled out for each structure regardless of findings)

Date: 6/23/22	
Structure I.D.: E2	
Type of Structure: Weir	
(Le control structure, headwall etc.)	
er men en seu angenera. Senama ragin ana s	
Structural Inspection:	
To include digital photo with brief narrative identifying any observed damage or detationation that is considered to be	
above and beyond normal wear and tear	
Good	
T	
Functional Inspection:	
To include digital photo with brief narrative identifying any conditions that may be forcing a negative impact on the	
functionality of the structure. (i.e. sedencent in the bottom of a culvers and the estimated percentage of pipe plugged)	
None	
None	- ':
Additional Conditions Observed:	
To include photos, as appropriate, with brief narrative identifying any additional conditions that may have an impact on	
the structure.	
None	
	_
Photo Numbers that Correspond with this report: 1	

٠.




#### Fixed Structure Inspection Form

(to be filled out for each structure regardless of findings)

Date: 6/23/22
Structure I.D.: F
Type of Structure: Weir
(i.e. control structure, headwall cic.)
Structural Increation.
Structural Inspection: To include cligitul plano with brief navrative identitying any observed damage or deterioration that is considered to be
above and beyond normal wear and tear.
Good
Functional Inspection:
To include digital photo with brief samative identifying any conditions that may be having a negative impact on the
Emotionality of the structure (i.e. sedurent in the bottom of a culven and the estimated percentage of pipe plagged)
None
Additional Conditions Observed:
To include photos, as appropriate, with brief narrative identifying any additional conditions that may have no impact on
the structure
Treat vegetation around the opening
Photo Numbers that Correspond with this report: 1

٠,




#### **Fixed Structure Inspection Form**

(to be filled out for each shucture regardless of findings)

Date:	6/23/22			
Structure I.D.: F				
Type of Structure: V				
(i.e. control structure, headwall etc.)				
Structural Inspection:				
To include digital photo with brief narrative id	lentifying any observed damage or	r deterioration that in conside	red to be	
above and beyond normal wear and tear.				
Good				 
	Ŧ			
Functional Inspection:				
To include digital photo with brief carrative i	dentifying any conditions that may	y be brying a negative impact	on the	
functionality of the structure. (i.e. sediment is	n the bottom of a culven and the e	estimated percentage of pipe :	plugged)	
None				 
······································				 
······································			<u> </u>	 
Additional Conditions O To include photos, as appropriate, with brief the surveture		al conditions that may have n	ה להנקותי	
None			<u> </u>	 
Photo Numbers that Corre	espond with this repo	ort: <u>1</u>		

,+




### Fixed Structure Inspection Form

(to be filled out for each structure regardless of findings)

Date: 6/	23/22	
Structure I.D.: P1		
Type of Structure: Wei		
(i.e. control structure, headwall etc.)		
Structural Inspection:		
	g any observed durage or deterioration that is considered to be	
above and beyond normal weat and tear.		
Good		
Functional Inspection:		
	ng any conditions that may be having a negative impact on the	
functionality of the structure. (i.e. sediment in the bo	ntom of a cuiver und the estimated percentage of pipe plugged)	
None		r,
<u>_</u>		
· <u>·</u> ··································		
Additional Conditions Obser	ved:	
	ve identifying any additional conditions that may have an impact on	
the structure		
None		
		•
Photo Numbers that Correspon	nd with this report: 1	

.....



Fixed Structure Inspection Form (to be filled out for each structure regardless of findings)

Date: 6/23/22	al a
Structure I.D.: T1	
Type of Structure: Weir	
(Le control structure, headwall etc.)	
Structural Inspection:	
To include digital photo with brief narrative identifying any observed damage to	or deterioration that is considered to be
above and beyond normal wear and tear.	
Good	
,	
Equational Inspection:	
Functional Inspection: To include digital photo with brief narrative identifying any conditions that ma	aw he having a negative impact on the
functionality of the structure. (i.e. sediment in the bottom of a culvert and the	
None	· · · · · · · · · · · · · · · · · · ·
Trone	
Additional Conditions Observed:	
To include photos, as appropriate, with brief narrative identifying any additio	and conditions that may have an impact on
the atructure.	
None	
	4
Photo Numbers that Correspond with this rep	port: _1


. 1



Fixed Structure Inspection Form (to be filled out for each structure regardless of findings)

Date: 6/23/22	
Structure I.D.: W4	
Type of Structure: Weir	
(i.e. control risucture, headwall etc.)	
Structural Inspection: To include digital plane with brief narrative identifying any observed damage or deterioration that is considered to be above and beyond normal wear and tear.	
Good	
Ŧ	
Functional Inspection: To include digital photo with brief narrative identifying any conditions that may be brying a negative impact on the	
Eurocionality of the structure. (I.e. sediment in the bottom of a culvert and the estimated percentage of pipe plugged)	
None	4
Additional Conditions Observed: To include photos, as appropriate, with brief marrative identifying any additional conditions that may have an impact on the structure Treat algae	
Photo Numbers that Correspond with this report: 1	

...



#### **Fixed Structure Inspection Form**


(to be filled out for each structure regardless of findings)

Date: 6/23/22	2	
Structure I.D.: S2		
Type of Structure: Weir		
(i.e. control structure, headwall etc.)		
	·	
Structural Inspection: To include digital photo with brief narrative identifying any observe	et damage or detorioration that is considered to be	
above and beyond normal wear and tear.		
Good	and the second	
Functional Inspection:		
To include digital photo with brief narrative identifying any cooditi		
functionality of the structure. (i.e. sediment in the bottom of a cult	ven and the estimated percentage of pipe plugged)	
None		
Additional Conditions Observed:		
To include photos, as appropriate, with brief narrative identifying	any additional conditions that may have an impact on	
the structure.		
None		
Photo Numbers that Correspond with t	his report:	



<b>Fixed Structure Inspection Form</b> (to be filled out for each structure regardless of findings)	
Date: 6/23/22	
Structure I.D.: BB3	
Type of Structure: Weir	
(I.e. control structure, beadwall etc.)	
Structural Inspection:	
To include digital photo with brief narrative identifying any observed damage or deterioration that is considered to be	
above and beyond normal weat and tear.	
Good	
Functional Inspection: To include digital photo with brief narrative Identifying any conditions that may be having a negative impact on the	
Enclorality of the structure (i.e. redimens in the bottom of a culven and the estimated pertenting of pipe physical)	
None	5
Additional Conditions Observed:	
To include photos, as appropriate, with brief marrative identifying any additional conditions that any have no impact on	
the singefure	
Treat vegetation around the opening	
Photo Numbers that Correspond with this report:	

••




#### **Fixed Structure Inspection Form**

(to be filled out for each structure regardless of findings)

Date: 6/23/22	
Structure I.D.: Z2A	
Type of Structure: Weir	
(Le. control structure, headwall etc.)	
Structural Inspection:	
To include digital plano with brief narrative Identifying any observed damage or deterioration that is considered to be	
abovs and beyond normal wear and tear	
Good	
<u> </u>	
Functional Inspection:	
To include digital photo with brief partative identifying any conditions that may be buying a negative impact on the	
Emotionality of the structure. (i.e. sediment in the bottom of a culvert and the estimated percentage of pipe plugged)	
None	
Additional Conditions Observed:	
To include photon, as appropriate, with brief narrative identifying any edditional conditions that may have an impact on	
the structure	
Treat vegetation around the opening	·
	···· · · · · · · · · · · · · · · · · ·
Photo Numbers that Correspond with this report:	


٠,



### Fixed Structure Inspection Form

(to be filled out for each shucture regardless of findings)

Date:	6/23/22		R.	
Structure I.D.: S	53			
Type of Structure:				
(Le control structure, headwall etc.)	ven			
Structural Inspection:				
To include digital photo with brief narrative id	lentifying any observed damage o	or deterioration that is considered t	io be	
above and beyond normal wear and tear.				
Good				
	E.			
Functional Inspection:				
To include digital photo with brief narrative is	dentifying any conditions that ma	ay be having a negative impact on t	he	
functionality of the structure. (I.e. sediment is				
None				1
Hono				
ha an			and a descent of the second	
Additional Conditions O	bearved.			
To include photos, as appropriate, with brief		aul conditions that may have an im	p2/5 00	
the structure.	and a second second second	the second second source of the second		
None				
None				
		<b></b>		
Photo Numbers that Corre	spond with this repr	ort: 1		




#### **Fixed Structure Inspection Form**

(to be filled out for each structure regardless of findings)

Date: 6/2	23/22	
Structure I.D.: R1B		
Type of Structure: Weir		
(I.e. control structure, headwall etc.)		
Structural Inspection:		
•	ny observed damage or distantionation, that is considered to be	
above and beyond normal wear and tear.		
Good		
	1	
Functional Inspection:		
	any conditions that may be having a negative impact on the	
Emotionality of the structure. (I.e. sediment in the bottor	n of a culver, and the estimated percessing of pipe plugged)	
None		s,
Additional Conditions Observe		
	dentifying any additional conditions that may have an impact on	
the structure		
None		
Photo Numbers that Correspond	with this report:	

 ${\bf e}^{*}$ 




#### **Fixed Structure Inspection Form**

(to be filled out for each structure regardless of findings)

Date: 6/23/2	22	
Structure I.D.: A3A		
Type of Structure: Weir		
(I.e. control structure, headwall etc.)		
Structural Inspection: To include digital photo with brief narrative identifying any obse	much descent and description that is investigated as the	
above and beyond normal wear and tear.	aven cautifie of neutralismes that is considered to be	
Good		
Functional Inspection: To include digital photo with brief narrative identifying any com- functionality of the structure. (i.e. sediment in the bottom of a c		
None	an a	
Additional Conditions Observed: To include photos, as appropriate, with brief sarrative identifyin the atructure. Trim tree hanging over we		
Photo Numbers that Correspond with	this report: <u>1</u>	

...



# VERANDAH EAST COMMUNITY DEVELOPMENT DISTRICT



#### QUIT CLAIM BILL OF SALE

(Perimeter Wall and Landscaping)

KNOW ALL MEN BY THESE PRESENTS, that **KH VERANDAH LLC**, a Florida limited liability company, whose address for purposes hereof is 105 NE 1<sup>st</sup> Street, Delray Beach, Florida 33444 ("**Developer**"), for and in consideration of the sum of Ten Dollars (\$10.00) and other valuable consideration, to it paid by the **VERANDAH EAST COMMUNITY DEVELOPMENT DISTRICT**, a local unit of special-purpose government established pursuant to Chapter 190, <u>Florida Statutes</u> ("**District**") whose address is 2300 Glades Road, Suite 410W, Boca Raton, Florida 33431, the receipt whereof is hereby acknowledged, has granted, bargained, sold, transferred and delivered, and by these presents does grant, bargain, sell, transfer, and deliver unto the District, its successors and assigns, the following described property, assets and rights (collectively, the "**Personal Property**"), to-wit:

See **Exhibit "A"** attached hereto and incorporated herein by this reference.

TO HAVE AND TO HOLD all of the Personal Property unto the District, its successors and assigns, for the District's own use forever, free and clear and discharged of and from any and all obligations, claims or liens.

AND the Developer does hereby represent and warrant to the District, its successors and assigns, that (a) that Developer has not previously conveyed the Personal Property to any other party; (b) Developer has no knowledge of any defects in the Personal Property. Subject only to the express representations and warranties set forth above, the Personal Property is conveyed by Developer to the District, and the District hereby accepts the Personal Property, in its "as-is" condition; provided, however, that Grantor hereby assigns, transfers and conveys to the Grantee any and all rights (if any) against any and all firms or entities which may have caused any defects, including, but not limited to, any and all warranties and other forms of indemnification.

[Signatures begin on the following page.]

#### [Developer's signature page to Bill of Sale]

IN WITNESS WHEREOF, the Deve this day of, 2022	eloper has caused this instrument to be executed in its name
Signed, sealed and delivered in the presence of:	<b>KH VERANDAH LLC</b> , a Florida limited liability company
Print Name:	By: Paul Martin, Authorized Signatory
Print Name:	

STATE OF FLORIDA

COUNTY OF LEE

The foregoing instrument was acknowledged before me by means of /\_/physical presence or /\_/online notarization this \_\_\_\_\_ day of \_\_\_\_\_, 2022, by Paul Martin, as Authorized Signatory of KH VERANDAH LLC, a Florida limited liability company, on behalf of the company, who /\_\_/is personally known to me or /\_/has produced a \_\_\_\_\_\_ as identification.

NOTARY PUBLIC, State of Florida

Print or Stamp Name: \_\_\_\_\_\_ My Commission Expires: \_\_\_\_\_\_

NOTARY SEAL:

[Signatures continue on the following page.]

[District's signature page to Bill of Sale]

#### **ACCEPTED BY DISTRICT:**

Signed, sealed and delivered in the presence of:	<b>VERANDAH EAST COMMUNITY</b> <b>DEVELOPMENT DISTRICT</b> , a unit of special purpose government created				
Print Name:	By:				
Print Name:	Printed Name: Title:				
STATE OF FLORIDA					

COUNTY OF \_\_\_\_\_

The foregoing instrument was acknowledged before me by means of /\_/physical presence or /\_\_/online notarization this \_\_\_\_\_ day of \_\_\_\_\_, 2022, by \_\_\_\_\_, as \_\_\_\_\_, of VERANDAH EAST COMMUNITY DEVELOPMENT DISTRICT, a unit of special purpose government created pursuant to Chapter 190, <u>Florida Statutes</u>, on behalf of the District, who /\_\_/is personally known to me or /\_\_/has produced a \_\_\_\_\_\_ as identification.

NOTARY PUBLIC, State of Florida

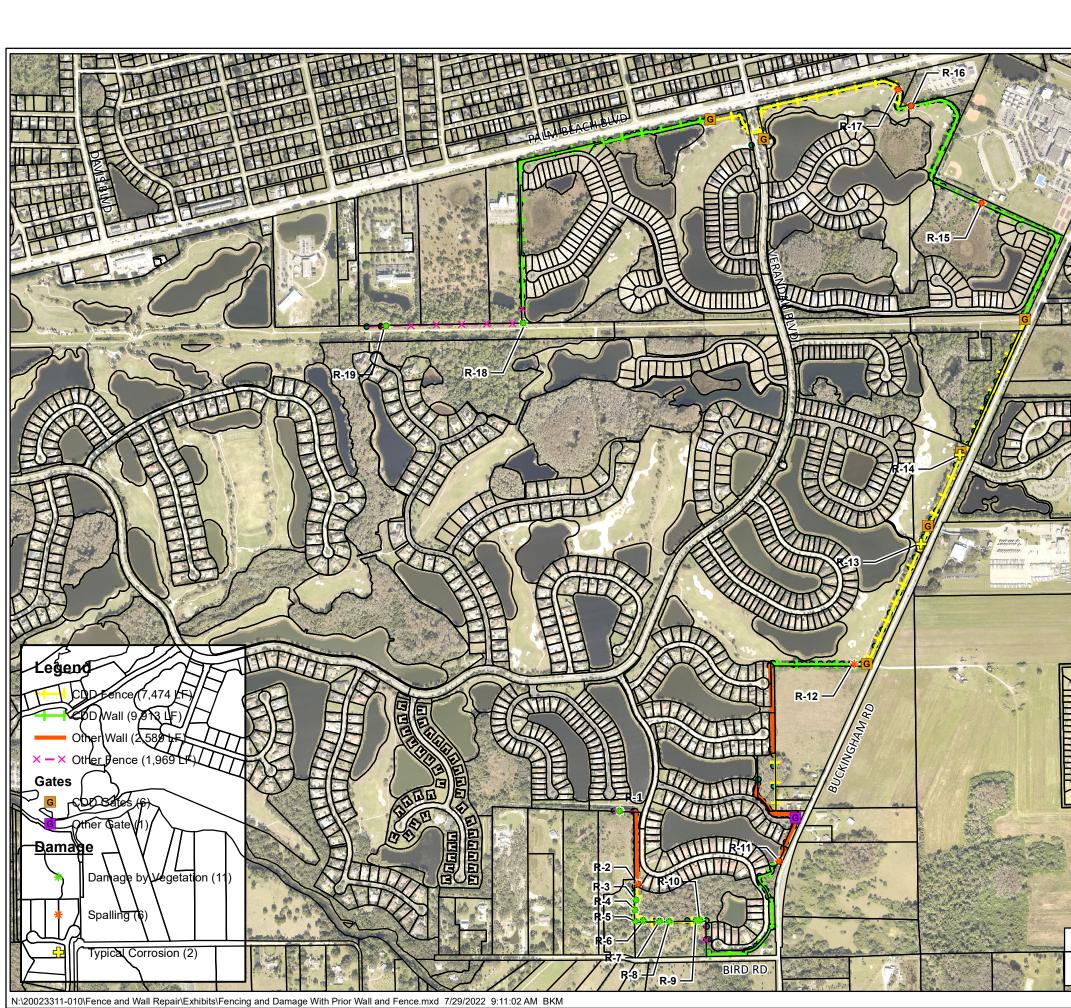
Print or Stamp Name: \_\_\_\_\_\_ My Commission Expires: \_\_\_\_\_\_

NOTARY SEAL:

#### Exhibit "A"

#### **Personal Property**

Any perimeter hardscape wall and associated landscaping as part of the infrastructure improvements contemplated in the District's Improvement Plan shown in the locations below within the land located in the District boundary not previously conveyed by such bill of sale dated November 2, 2016.



	Contraction of the second state of the second
	Verandah East Lee County, Florida
Notes	NOLANDS SHEET NUMBER

# VERANDAH EAST COMMUNITY DEVELOPMENT DISTRICT



VERANDAH EAST COMMUNITY DEVELOPMENT DISTRICT FINANCIAL STATEMENTS UNAUDITED JUNE 30, 2022

#### VERANDAH EAST COMMUNITY DEVELOPMENT DISTRICT BALANCE SHEET GOVERNMENTAL FUNDS JUNE 30, 2022

	Major Funds				
		Debt	Total		
		Service	Projects	Governmental	
	General	Series 2016	Series 2016	Funds	
ASSETS					
Cash (SunTrust)	\$ 84,842	\$-	\$-	\$	84,842
Investments					
Revenue account	-	467,864	-		467,864
Reserve account	-	375,000	-		375,000
Prepayment account	-	4	-		4
Construction account	-	-	3		3
Due from other governments	6,298	-	-		6,298
Due from general fund	-	16,252	-		16,252
Deposits	45				45
Total assets	\$ 91,185	\$ 859,120	\$3	\$	950,308
LIABILITIES AND FUND BALANCES					
Liabilities:					
Due to debt service fund	\$ 16,252	\$-	\$-	\$	16,252
Due to other governments	4,778	-	-		4,778
Total liabilities	21,030	-	-		21,030
Fund balances:					
Restricted for:					
Debt service	-	859,120	-		859,120
Capital projects	-	-	3		3
Unassigned	70,155				70,155
Total fund balances	70,155	859,120	3		929,278
Total liabilities and fund balances	\$ 91,185	\$ 859,120	\$ 3	\$	950,308

#### VERANDAH EAST COMMUNITY DEVELOPMENT DISTRICT STATEMENT OF REVENUES, EXPENDITURES, AND CHANGES IN FUND BALANCES GENERAL FUND 001 FOR THE PERIOD ENDED JUNE 30, 2022

	Current Nonth	Year to Date	Budget		% of Budget	
REVENUE						
Special assessment: on-roll	\$ 1,903	\$ 170,781	\$	169,353	101%	
Interest & miscellaneous	 1	18		263	7%	
Total revenue	 1,904	170,799		169,616	101%	
EXPENDITURE						
Professional and administrative						
Supervisors	1,313	3,071		3,064	100%	
Management and accounting	4,558	41,024		54,698	75%	
Audit	1,697	6,522		6,522	100%	
Legal	44	3,958		4,377	90%	
Engineering	1,083	9,644		2,189	441%	
Engineering - stormwater reporting	-	6,036		-	N/A	
Trustee	-	2,372		4,377	54%	
Dissemination agent	302	2,718		3,624	75%	
Arbitrage	-	219		1,313	17%	
Assessment roll preparation	-	10,591		10,505	101%	
Telephone	28	254		339	75%	
Postage	42	432		219	197%	
Insurance	-	6,018		5,822	103%	
Printing & binding	59	529		706	75%	
Legal advertising	167	501		657	76%	
Office expenses and supplies	-	156		109	143%	
Website	-	-		617	0%	
Contingencies	51	506		657	77%	
ADA website compliance	-	-		175	0%	
Annual district filing fee	 -	77		153	50%	
Total professional & admin expenses	 9,344	94,628		100,123	95%	
Water management						
Field management	772	6,948		9,264	75%	
Contractual services	4,235	35,271		50,338	70%	
Aquascaping	-	351		2,189	16%	
Utilities	96	241		1,313	18%	
Contingencies	-	689		2,189	31%	
Total water management	5,103	43,500		65,293	67%	

#### VERANDAH EAST COMMUNITY DEVELOPMENT DISTRICT STATEMENT OF REVENUES, EXPENDITURES, AND CHANGES IN FUND BALANCES GENERAL FUND 001 FOR THE PERIOD ENDED JUNE 30, 2022

	Current Month	Year to Date	Budget	% of Budget
Other fees and charges				
Property appraiser	-	720	802	90%
Tax collector		1,090	2,646	41%
Total other fees & charges	-	1,810	3,448	52%
Total expenditures	14,447	139,938	168,864	83%
Excess/(deficiency) of revenues over/(under) expenditures	(12,543)	30,861	752	
Fund balances - beginning Fund balances - ending	82,698 \$ 70,155	39,294 \$ 70,155	32,928 \$ 33,680	

#### VERANDAH EAST COMMUNITY DEVELOPMENT DISTRICT STATEMENT OF REVENUES, EXPENDITURES, AND CHANGES IN FUND BALANCES DEBT SERVICE FUND 201 - SERIES 2016 FOR THE PERIOD ENDED JUNE 30, 2022

	Current Month	Year to Date	Budget	% of Budget
REVENUES				
Special assessment: on-roll	\$ 16,252	\$ 1,449,497	\$ 1,446,901	100%
Interest	204	258	-	N/A
Total revenues	 16,456	 1,449,755	 1,446,901	100%
EXPENDITURES				
Debt service				
Principal	-	785,000	785,000	100%
Interest	-	684,844	684,844	100%
Total expenditures	 -	 1,469,844	 1,469,844	100%
Excess/(deficiency) of revenues over/(under) expenditures	16.456	(20,089)	(22,943)	
	10,100	(20,000)	(22,010)	
Fund balances - beginning	842,664	879,209	875,975	
Fund balances - ending	\$ 859,120	\$ 859,120	\$ 853,032	

#### VERANDAH EAST COMMUNITY DEVELOPMENT DISTRICT STATEMENT OF REVENUES, EXPENDITURES, AND CHANGES IN FUND BALANCES CAPITAL PROJECTS FUND 302 - SERIES 2016 FOR THE PERIOD ENDED JUNE 30, 2022

	Curre Mont		Yea Da	
REVENUES Interest Total revenues	\$	1	\$	1 1
EXPENDITURES Total expenditures		-		-
Excess/(deficiency) of revenues over/(under) expenditures		1		1
Fund balances - beginning Fund balances - ending	\$	2 3	\$	2 3

## VERANDAH EAST COMMUNITY DEVELOPMENT DISTRICT



#### DRAFT

1 2 2	2 VERANDAH	EAST
3 4		
5		ast Community Development District held a
6	6 Regular Meeting on May 11, 2022 at 1:00 p.m., a	at 11390 Palm Beach Blvd., First Floor, Fort
7	7 Myers, Florida 33905.	
8	3 Present were:	
9	9	
10	D David Moore	Chair
11	1 Richard (Denny) Shields, Jr.	Vice Chair
12	2 Christina Jaross	Assistant Secretary
13	3 Jacqueline Voiles	Assistant Secretary
14	4 Michael Lapinski	Assistant Secretary
15	5	
16	5 Also present were:	
17	7	
18	3 Cleo Adams	District Manager
19	9 Shane Willis	Operations Manager
20	D Alyssa Willson (via telephone)	District Counsel
21	1 Brent Burford	District Engineer
22		Resident/VCA Board Member
23		
24		
25		Call to Order/Roll Call
26		
27		:00 p.m. All Supervisors were present.
28	-	in the second
29	SECOND ORDER OF BUSINESS	Public Comments [3 minutes per person]
30	)	
31	1 There were no public comments.	
32	2 Mrs. Adams requested approval to consider	the Sixth Order of Business before the Third
33	3 Order of Business.	
34	4	
35	On MOTION by Ms. Voiles and seconded	t by Mr. Shields, with all in favor.
36	-	-
37	-	
38 20		
39		

Consideration of Resolution 2022-04, Approving Proposed Budgets for Fiscal Year
 2022/2023 and Setting a Public Hearing Thereon Pursuant to Florida Law; Addressing
 Transmittal, Posting and Publication Requirements; Addressing Severability; and
 Providing an Effective Date

44

This item, previously the Sixth Order of Business, was presented out of order.

Mrs. Adams presented Resolution 2022-04. She reviewed the proposed Fiscal Year 2023
budget, highlighting any line item increases, decreases and adjustments, compared to the Fiscal
Year 2022 budget, and explained the reasons for any adjustments.

Discussion ensued regarding the budget, the SOLitude contract, advertising a Request for Proposals (RFP) for aquatic maintenance, adding benchmarks to the RFP to reduce surcharges, increasing fund balance to cover costs, determining which entity should repair the wall, the next scheduled VCA and CDD meetings, a one-time assessment of \$200 and sending the Mailed Notice property owners.

Resident and VCA Board Member Susan Shields stated the VCA Board functions exactly
as the CDD Board in that no decisions can be made or votes taken outside of a public meeting.

55 Regarding the CDD postponing wall repairs until the next fiscal year, Ms. Willson stated 56 the CDD is required to keep its infrastructure in sound operating condition and the only way the 57 repairs could be deferred is if the District Engineer attests that the wall will not cause harm to 58 the infrastructure or to another individual.

59 Mrs. Adams suggested tabling this item until the June meeting.

60 A Special meeting will be scheduled on June 1, 2022, to discuss the proposed Fiscal Year

61 2023 budget.

62

Ms. Willson will prepare a draft Mailed Notice for review at the June meeting.

63

64

65

66 67 On MOTION by Mr. Moore and seconded by Mr. Shields, with all in favor, tabling consideration of the proposed Fiscal Year 2023 budget and authorizing Staff to schedule a Special Meeting on June 1, 2022 at 1:00 p.m., to consider the proposed Fiscal Year 2023 budget and responsibility for wall repairs, was approved.

69 70

68

VERANDAH EAST CDD

DRAFT

71 THIRD ORDER OF BUSINESS **Update: CDD Ownership and Maintenance** 72 of Property 73 74 Α. Discussion/Update: Agreement Between the Verandah East Community Development District and Verandah Community Association, Inc., for Facility Management, 75 **Operation and Maintenance Services** 76 77 Ms. Willson reported the following: The Maintenance Agreement with the VCA was just discussed. 78  $\geq$ CDD Staff is meeting with VCA Staff to work through the maintenance issues. 79  $\geq$ 80  $\geq$ Information from vendors regarding certain projects that need to be done, was pending. 81  $\geq$ The District Engineer will determine which repairs must be done immediately and which 82 repairs can be delayed. 83  $\geq$ The group coordinated with the Association about what, if anything, will potentially be allowed to be held before considering the maintenance obligation. 84 Another meeting is scheduled for May 20<sup>th</sup> for further discussions. and Staff will  $\triangleright$ 85 continue providing updates on the outcomes. 86  $\triangleright$ The consensus was that, while the CDD cannot be fined, in the interest of fairness, the 87 88 CDD should facilitate the wall repairs. The VCA's Attorney received edits and is re-drafting the current Maintenance 89  $\geq$ 90 Agreement. 91  $\triangleright$ Mr. Burford completed his review and there is nothing in his research of the County 92 records that requires anything on the wall being upgraded. 93 Mr. Burford confirmed that no upgrades are required and there is no requirement for 94 the wall. The wall was installed at the Developer's discretion and to meet the codes that the 95 County had in place. There is nothing codified that states the CDD must change any fencing or 96 the walls but the fence needs to be maintained and operational. The wall repairs that are 97 pending can be considered maintenance. One portion of the wall on Otter Bend Circle needs to be addressed and the rest can be considered maintenance items, which do not necessarily need 98 99 to be done immediately, other than to meet the needs of the VCA Agreement.

3

#### VERANDAH EAST CDD

Discussion ensued regarding recent damage to the wall by a motorist and the insurance company, police report, the Developer filing for a variance, buffer zoning laws and land development codes.

103 Mr. Shields voiced his opinion that it is important to resolve the situation and the Board 104 must determine which entity will maintain the wall although the CDD owns it. In his opinion, it 105 is unjust to assess property owners a one-time \$200 assessment because of a Developer's 106 decision in 2016.

Ms. Willson explained that this involves the refinancing and the use of proceeds from the deferred cost account; the Developer was entitled to utilize the funds in the cost account for construction that was completed and was within the scope of the project and the retaining wall was within the scope of the project. In the draft Mailed Notice that will be presented at the June meeting, she will include language explaining the situation in "laymen's terms" and advising of the difference between the east and the west in a way that will help residents better understand the issue.

114 B. Consideration of Conveyance Documents

115I.Quit Claim Bill of Sale (Perimeter Wall and Landscaping)

116II.Release of License Agreement

117 These items were tabled.

118 Ms. Willson stated that the District Engineer addressed Items 3BIII, IV and V and noted 119 that the Developer's address changed and, should the Board approve the documents, they 120 would be amended to reflect the new Delray Beach address.

121 III. Quit Claim Warranty Deed (Edgewater Trace, Parcel 127 North)

122 Mr. Moore noted that the folio number on the deed is incorrect and needs to be 123 updated. The correct number is 29-43-26-L4-45LK3.000. Staff would make the correction.

124

125	On MOTION by Mr. Moore and seconded by Ms. Voiles, with all in favor, the
126	Quit Claim Warranty Deed for Edgewater Trace, Parcel 127 North, as amended,
127	was approved.
128	
129	
130	

131	IV.	Bill of Sale – Edgewater Tra	ace (Parcel 127 North)
132			
133 134		-	seconded by Ms. Jaross, with all in favor, the arcel 127 North, was approved.
135 136 137 138	V.	Quit Claim Bill of Sale (Edg	ewater Trace LK-3)
139 140			seconded by Ms. Jaross, with all in favor, the ter Trace LK-3),was approved.
141 142 143 144 145 146	FOURTH ORD	ER OF BUSINESS	Consideration of FL GIS Solutions, LLC, Professional Services Agreement for Geospatial Services
147	Mrs. A	dams presented the FL GIS	S Solutions, LLC, Professional Services Agreement for
148	Geospatial Ser	vices. Staff negotiated a fee	e of \$100 per hour for 24 months. Ms. Jaross pointed
149	out that the	contractor's address is in	correct. Mrs. Adams stated Staff obtained all the
150	Contractor's c	redentials and will follow up	regarding the address and make the correction.
151			
152 153 154 155 156 157	GIS Sol a rate	lutions, LLC, Professional So d of \$100 per hour for 2	econded by Ms. Jaross, with all in favor, the FL ervices Agreement for Geospatial Services, at 24 months and terminating the current GIS ates and sending notice, was approved.
158 159 160 161 162 163 164 165 166 167	FIFTH ORDER	OF BUSINESS	Consideration of Resolution 2022-03, Implementing Section 190.006(3), Florida Statutes, and Requesting That the Lee County Supervisor of Elections Begin Conducting the District's General Elections; Providing for Compensation; Setting Forth the Terms of Office; Authorizing Notice of the Qualifying Period; and Providing for Severability and an Effective Date

- Mrs. Adams presented Resolution 2022-03 and read the title. Seats 1 and 2, currently held by Supervisors Shields and Lapinski, respectively, will be up for election at the November 2022 General Election.
- 171

172 173 174 175 176 177 178 179	On MOTION by Ms. Voiles and seconded by Mr. Moore, with all in favor, Resolution 2022-03, Implementing Section 190.006(3), Florida Statutes, and Requesting That the Lee County Supervisor of Elections Begin Conducting the District's General Elections; Providing for Compensation; Setting Forth the Terms of Office; Authorizing Notice of the Qualifying Period; and Providing for Severability and an Effective Date, was adopted.
180 181 182 183 184 185 186 187 188 189	SIXTH ORDER OF BUSINESS Consideration of Resolution 2022-04, Approving Proposed Budgets for Fiscal Year 2022/2023 and Setting a Public Hearing Thereon Pursuant to Florida Law; Addressing Transmittal, Posting and Publication Requirements; Addressing Severability; and Providing an Effective Date
190 191 192 193 194 195 196 197 198	SEVENTH ORDER OF BUSINESS Consideration of Resolution 2022-05, Designating Dates, Times and Locations for Regular Meetings of the Board of Supervisors of the District for Fiscal Year 2022/2023 and Providing for an Effective Date
199 200 201 202 203 204 205 206	On MOTION by Mr. Lapinski and seconded by Ms. Voiles, with all in favor, Resolution 2022-05, Designating Dates, Times and Locations for Regular Meetings of the Board of Supervisors of the District for Fiscal Year 2022/2023 and Providing for an Effective Date, was adopted.

VERANDAH EAST CDD

#### DRAFT

207 208	EIGHTH ORDER OF BUSINESS	Discussion: Verandah East CDD Safeguards
209	Mrs. Adams referenced an article ent	itled "Accused Property Manager Bought Jet" and
210	stated a Board Member asked Staff to addres	ss the safeguards in place for the CDD. She pointed
211	out that HOAs are not required to conduct	annual audits but CDDs must have annual audits
212	conducted by an outside auditor. To protect	the CDD from fraud, internal control policies are in
213	place, there are state requirements and Wrat	thell, Hunt and Associates implemented numerous
214	layers in processing the billing. Mrs. Adams e	explained the accounting process, including invoice
215	coding, check runs, Manager check verificati	ion and pulling invoices if unrecognized. She also
216	discussed check execution by Mr. Wrathell a	and check transmission by the Controller, Mr. Jeff
217	Pinder.	
218	Discussion ensued regarding the news	spaper article, outside audits and internal controls.
219	Board Members stated that they	are comfortable with the process and trust
220	Management.	
221		
222 223 224 225	NINTH ORDER OF BUSINESS	Discussion/Consideration: Johnson Engineering, Inc., Stormwater Management Needs Analysis Report
226	Mrs. Adams recalled that, at the last	meeting, the Board approved proceeding with the
227	Stormwater Management Needs Analysis Rep	port
228		JUIL.
	Mr. Burford gave an overview of the R	
229	Mr. Burford gave an overview of the R Discussion ensued regarding replacem	Report dated May 5, 2022.
	Discussion ensued regarding replacem	Report dated May 5, 2022.
229	Discussion ensued regarding replacem An error on Page 6 regarding there be	Report dated May 5, 2022. nent costs, reserves and inflation.
229 230	Discussion ensued regarding replacem An error on Page 6 regarding there be	Report dated May 5, 2022. nent costs, reserves and inflation. eing geospatial data and other mapping systems in
229 230 231	Discussion ensued regarding replacem An error on Page 6 regarding there be place to locate stormwater infrastructure was	Report dated May 5, 2022. nent costs, reserves and inflation. eing geospatial data and other mapping systems in s noted; it would be changed from "No" to "Yes". econded by Mr. Moore, the Stormwater

240		Mrs. Adams presented the Unaudited Financial Statements as of March 31, 2022 and											
241	called	attention to the Financial Highlights Report handout. The financials were accepted.											
242													
243 244 245	ELEVE	NTH OF	RDER OF BL	JSINESS			Approval Meeting I			ry :	12,	2022	Regular
246		Mrs. A	Adams pres	ented the	e January 12, 2	2022	Regular N	Леetir	ng Min	utes	s.		
247													
248 249			-		ds and second , as presented		-	-	the Ja	inua	ry 1	2, 202	2
250 251													
252 253	TWELF	TH OR	DER OF BU	SINESS			Staff Rep	orts					
254	Α.	Distric	ct Counsel:	Kutak Ro	ock LLP								
255		There	was nothir	g further	to report.								
256	В.	Distrio	ct Engineer	: Johnsor	n Engineering,	ı, Inc.							
257		There	was nothin	g further	to report.								
258	C.	Distric	ct Manager	: Wrathe	ell, Hunt & Ass	socia	ates, LLC						
259		I.	<u>840</u> Regis	tered Vo	ters in District	t as c	of April 15	5, 202	2				
260		II.	NEXT ME	eting da	ATE: August 1	LO, 20	022 at 1:0	00 P.N	/ <b>I. (</b> Pul	blic	Неа	ring &	Regular
261			Meeting)										
262		The ne	ext meeting	g would be	e held on June	e 1, 2	2022.						
263		Mrs. A	Adams repo	rted the f	following:								
264	$\triangleright$	Two la	ake bank re	storation	projects were	e sch	eduled; o	ne in I	2023 a	and t	the o	other i	n 2024.
265	$\triangleright$	The S	outh Florid	da Water	r Managemer	nt D	istrict (SF	WM	D) issu	ued	a v	iolatio	n notice
266	becaus	se the golf club removed $rac{1}{2}$ an acre of conservation area on Hole #9 in the Verandah West											
267	CDD.												
268	$\triangleright$	Staff f	iled for an o	extension	n to make the i	repa	irs.						
269			0 <b>Q</b> I	JORUM C	СНЕСК								
270		All Su	pervisors co	onfirmed	their attendar	nce a	at the June	e 1, 20	)22 me	eetir	ng.		
271													

272 273	THIRTEENTH ORDER OF BUSINESS	Supervisors' Requests
274	There were no Supervisors' requests.	
275		
276	FOURTEENTH ORDER OF BUSINESS	Adjournment
277		
278	There being nothing further to discuss,	the meeting adjourned.
279		
280	On MOTION by Ms. Voiles and second	led by Mr. Lapinski, with all in favor, the
281	meeting adjourned at 2:17 p.m.	
282		
283		
284		
285		
286		
287	[SIGNATURES APPEAR C	ON THE FOLLOWING PAGE]

\_

288		
289		
290		
291		
292		
293	Secretary/Assistant Secretary	Chair/Vice Chair

# VERANDAH EAST COMMUNITY DEVELOPMENT DISTRICT



1 2 3 4	VERANI	OF MEETING DAH EAST ELOPMENT DISTRICT
5	The Board of Supervisors of the Verand	ah East Community Development District held a
6	Special Meeting on June 1, 2022 at 1:00 p.m	n., at 11390 Palm Beach Blvd., First Floor, Fort
7	Myers, Florida 33905.	
8 9	Present were:	
10 11 12 13 14 15 16 17 18 19 20 21 22 23	David Moore Richard (Denny) Shields, Jr. Christina Jaross Jacqueline Voiles (via telephone) Michael Lapinski <b>Also present were:</b> Chuck Adams Cleo Adams Shane Willis Alyssa Willson (via telephone) Brent Burford	Chair Vice Chair Assistant Secretary Assistant Secretary Assistant Secretary District Manager District Manager Operations Manager District Counsel District Engineer
23 24 25 26	FIRST ORDER OF BUSINESS	Call to Order/Roll Call
27	Mrs. Adams called the meeting to order	r at 1:01 p.m. Supervisors Moore, Shields, Jaross
28	and Lapinski were present, in person. Superviso	or Voiles was attending via telephone.
29		
30 31 32	SECOND ORDER OF BUSINESS There were no public comments.	Public Comments [3 minutes per person]
33		
34 35 36 37 38 39	THIRD ORDER OF BUSINESS	Consideration of Resolution 2022-04, Approving Proposed Budgets for Fiscal Year 2022/2023 and Setting a Public Hearing Thereon Pursuant to Florida Law; Addressing Transmittal, Posting and Publication Requirements; Addressing

DRAFT

Severability; and Providing an Effective Date
Mrs. Adams presented Resolution 2022-04 and read the title. Since the last meeting, a
new \$200,000 "Perimeter fence/wall repairs" at line item was added to the proposed Fiscal
Year 2023 budget. The proposals for repairs and vegetation removal, adjacent to the
conservation areas totals \$121,410. The allocated amount is adjustable.

Mr. Moore categorized the items in question, including repair of the Otter Bend wall, repair of all walls, fencing repairs in the east and clearing brush around the fencing and the maintenance. He believed that the four items are potentially long-term repairs and proposed adding two new line items to the budget, including one to refurbish the damaged Otter Bend wall and another for current and future trimming around the fencing. Mrs. Adams stated it would cost \$16,075 to repair the R-12 section of the wall; Management obtained costs based on the District Engineer's fieldwork.

54 Discussion ensued regarding the proposals, Otter Bend wall repair costs, scope of work 55 in the wall repair proposals, chain-link fence repair costs, vegetation trim-back costs, recouping 56 repair costs from a car accident, ongoing maintenance considerations, entering into a 57 maintenance agreement with the VCA, explaining cost increases to residents and constituents, 58 flexibility for periodic wall maintenance, the assessment amount, taking out a loan for capital 59 replacements and revising the language in the notice to property owners.

- 60 Mr. Moore motioned to amend the proposed Fiscal Year 2023 budget and include the 61 following line item:
- 62 Add: "Perimeter fence wall repairs" for "120,000"
- 63

64

65

66 67

68 69 On MOTION by Mr. Moore and seconded by Mr. Lapinski, with all in favor, Resolution 2022-04, Approving Proposed Budgets for Fiscal Year 2022/2023, as amended, and Setting a Public Hearing Thereon Pursuant to Florida Law for August 10, 2022 at 1:00 p.m., at 11390 Palm Beach Blvd., First Floor, Fort Myers, Florida 33905; Addressing Transmittal, Posting and Publication Requirements; Addressing Severability; and Providing an Effective Date, was adopted.

71 72

70

A Board Member asked for an explanation of the Tax Collector fee line item on Page 4. Mr. Adams stated the Lee County Tax Collector charges a 1.5% fee for services; the budget would be amended to show that the Property Appraiser fees are \$1 per parcel and the Tax Collector fee is \$1.50 per parcel.

77

•

## Draft Mailed Notice to Property Owners

Referencing a handout of a letter to property owners, Mr. Lapinski pointed out grammatical and typographical errors and voiced his opinion that the letter is not in laymen's terms and will confuse property owners. He felt that property owners need to know the history of the wall transfer to the CDD and what happened in 2016.

Ms. Willson stated there was a bond refinancing and there were deferred costs owed to the Developer and, in order to allow the Developer to refinance, the CDD purchased the wall with a part of the capital improvement plan. The wall was previously built by the Developer, who was eligible for reimbursement, and to satisfy the bond covenants and allow the refinancing to proceed, the Developer-controlled Board at that time approved the action, which is all in accordance with the bond documents.

Discussion ensued regarding Kolter, CDD ownership of the wall and perimeter fencing, explaining the assessment increase to property owners, meeting minutes from 2016 and transition between Kolter and the VCA. Ms. Willson stated that, in the letter, she could try, in laymen's terms, to summarize what occurred by adding additional color to the surrounding circumstances. Mr. Lapinski stated, as an engineer, he would summarize the occurrence with the following bullet points:

• The refinance allowed Kolter to fund the wall and they did.

• The wall ended up being owned by the Veranda East CDD (VECDD).

There was never an agreement between the VCA and the CDD to repair and replace the
wall even though that is how they behaved.

During the transition it was learned that there was no agreement for this asset that they
 did not own and, thus, the VECDD is responsible for maintenance of the wall, for now.

Staff is currently working on an agreement to convey the wall maintenance
 responsibility to the VCA.

Mr. Moore stated he did not feel equipped to explain the assessment increase to residents. Mr. Adams stated he would be happy to provide an explanation at the upcoming public hearing, detail the steps of why it is necessary and explain that it was always part of the Engineer's Report.

Discussion ensued regarding the proposed \$158 assessment increase, property owner/resident reaction at the upcoming meeting, what happens if the VCA Board chooses not to enter into an agreement with the CDD, a one-time investment, cost-sharing with the Verandah West CDD (VWCDD) and the upcoming workshop.

110 Mrs. Adams asked how the letter should be re-worded. The consensus was to insert the 111 following sentence in the letter to property owners:

"The CDD needs to have a maintenance agreement between the VCA and the CDD; not having that agreement requires the CDD to plan for the potential increase. The Board is working on the agreement and hopefully it will be executed."

115

## 116 FOURTH ORDER OF BUSINESS Staff Reports

- 117
- 118 A. District Counsel: Kutak Rock LLP

119 Ms. Willson stated she would continue working diligently with the Association.

120

# Historical Discussion of Wall Transfer to CDD

121 This item was addressed during the Third Order of Business

122 B. District Engineer: Johnson Engineering, Inc.

Mr. Burford stated, regarding an email about the VECDD conservation area showing on the Property Appraiser website as owned by VWCDD, District Counsel is the best person to research this and verify ownership. Mr. Moore voiced his assumption that the conservation area is within the VECDD's ownership and the east boundary must be adjusted on the GIS map but he was unsure if it is worth the expense of having the GIS borders re-routed.

Ms. Willson stated, technically, the GIS borders should not be re-routed if they are in accordance with the legal description of the CDD; she could research this to find out if an error was made on LIPA. Mr. Moore wanted Ms. Willson to research this to determine if an error was made and make a recommendation to the Board; however, this is not a high priority.

132	C. District Manager: Wrathell, Hunt & Associates, LLC
133	Mrs. Adams stated a workshop will be held on July 14, 2022, from noon to 2:00 p.m. The
134	rules of a workshop were discussed.
135	• NEXT MEETING DATE: August 10, 2022 at 1:00 P.M. (Public Hearing & Regular
136	Meeting)
137	• QUORUM CHECK
138	All Supervisors confirmed their attendance at the July 14, 2022 Workshop and August
139	10, 2022 Public Hearing and Regular Meeting.
140	
141	FIFTH ORDER OF BUSINESS Supervisors' Requests
142 143	There were no Supervisors' requests.
144	
145	SIXTH ORDER OF BUSINESS Adjournment
146	
147	There being nothing further to discuss, the meeting adjourned.
148	
149	On MOTION by Mr. Lapinski and seconded by Mr. Moore, with all in favor, the
150	meeting adjourned at 2:17 p.m.
151	
152	
153	
154	
155	
156	[SIGNATURES APPEAR ON THE FOLLOWING PAGE

June 1, 2022

VERANDAH EAST CDD

157		
158		
159		
160		
161		
162	Secretary/Assistant Secretary	Chair/Vice Chair

# VERANDAH EAST COMMUNITY DEVELOPMENT DISTRICT



1 2 3 4	VER	TES OF MEETING RANDAH EAST DEVELOPMENT DISTRICT
5	The Board of Supervisors of the Ve	randah East Community Development District held a
6	Zoom Workshop on July 14, 2022 at 12:00	0 p.m., at https://us02web.zoom.us/j/88920430225,
7	and telephonically at 1-929-205-6099, Mee	ting ID 889 2043 0225 for both.
8		
9 10	Present were:	
11	David Moore	Chair
12	Richard (Denny) Shields, Jr.	Vice Chair
13	Christina Jaross	Assistant Secretary
14	Jacqueline Voiles	Assistant Secretary
15	Michael Lapinski	Assistant Secretary
16		
17	Also present were:	
18		
19	Chuck Adams	District Manager
20	Cleo Adams	District Manager
21	Shane Willis	Operations Manager
22	Alyssa Willson	District Counsel
23	Richard DeBoest II	VCA Attorney
24	Andy Tilton	District Engineer
25	Susan Shields	Resident/VCA Board Member
26	Lynne Pietrzyk	VCA General Manager
27	Lorie St. Lawrence	Resident
28	Ian Schaffer	Resident
29	Gerald Baldwin	Resident
30		
31 32	FIRST ORDER OF BUSINESS	Call to Order/Roll Call
33 34	Mrs. Adams called the workshop to	o order at 12:00 p.m. All Supervisors were present,
35	via Zoom.	
36		
37 38	SECOND ORDER OF BUSINESS	Discussion: Maintenance Agreement
39	Ms. Willson stated, upon a review	$\prime$ of the archived files, it was noted that there is a
40	current Maintenance Agreement in exis	stence between the CDD and the VCA for wall

#### DRAFT

41 maintenance. The Agreement was circulated to the CDD Board, VCA Board and the VCA's 42 Counsel. The current situation is that the VCA wants to continue operating under the original 43 Maintenance Agreement and provide maintenance for the wall in Fiscal Year 2023, which is 44 subject to confirmation by official VCA Board action at the VCA's upcoming meeting. This would 45 be while discussions continue to amend and restate that Agreement to account for several nuances that the CDD Board has been discussing over the past year related to maintenance of 46 47 the wall, including but not limited to items being discussed. Such items could include the 48 Verandah East CDD (VECDD) and Verandah West CDD (VWCDD) maintaining 3' from the wall 49 within the Districts' conservation areas, as well as potentially receiving some of the reserve 50 funds from the community, as a whole, that VECDD has been paying into the VCA's reserve 51 fund for the maintenance of the wall, knowing that a portion should be retained for 52 maintenance of the west wall for which the VCA is responsible, in the event of termination of 53 this Agreement. That is subject to the ongoing maintenance to continue operating under the current Agreement, subject to confirmation by the VCA Board of that intent at its upcoming 54 55 meeting. Negotiations between the CDDs would be ongoing regarding the Amended and Restated Agreement. 56

57 Resident and VCA Board Member Susan Shields stated she wanted to be clear on what 58 the expectation is, in that the VCA understands that the Agreement is legally binding and it will 59 pursue an Amended and Restated Agreement in good faith. She wants to translate correctly to 60 the VCA Board that it is not advocating its rights to cancel the Agreement but that the intent is 61 that it would operate in Fiscal Year 2023 under the terms of the Agreement.

In response to Mr. Schaffer's question, Ms. Willson stated that a reserve payout upon termination was not in the existing Agreement, it is subject to negotiation. Mr. Schaffer stated the matter at hand is approval that the current Agreement is enforced and the CDD and VCA Boards have agreed to keep it enforced, with the recognition that the Boards are negotiating a Restated and Amended Agreement that would add more currency to it.

67 Ms. Shields stated, to have the VCA Board be prepared to make that decision, an email 68 should be sent that includes the existing Agreement, along with an update on the negotiation

#### DRAFT

process; if the VCA Board Members do not understand where things stand and what the goal is,
it will be difficult to get any of the VCA Board Members to "buy-in" on anything at its meeting.

Regarding what the CDD's financial "ask" would be if the VCA withdraws from the Agreement at its July 19, 2022 Board meeting, Ms. Willson stated it would be for payment of all identified repairs noted in the last fiscal year, as documented by the District Engineer. The ask would be for the VCA to provide the funds to the CDD for all improvements that need to be made.

76 Ms. Shields felt that is the minimum legal requirement, based on the current77 Maintenance Agreement.

Mr. Moore cautioned not to underestimate the number of people in VECDD that would be very upset. He, as a resident of the VECDD and of the VCA, is very concerned that the capital allocation that he paid when he purchased his house is now being appropriated differently and also that he would be taxed to pay for an asset that he already paid for into the capital reserves. He felt that the minimum should be what the CDD would be recouping and there would be a separate action based on the capital reserves.

84 Mr. Schaffer thought that somebody will ask this question at the Board Meeting and the 85 Board must have an answer.

86 Ms. Shields stated there are two key paragraphs in the recitals of the original Agreement 87 and read them, as follows:

Whereas the residents within the community that is served by both the Association and the District benefit from the improvements and may be required to pay for the cost of the Services, regardless whether such Services are conducted by the Association of the District." and "Whereas, for ease of administration, potential cost savings to property owners and residents and the benefits of full-time on-site operation and maintenance personnel, the District desires to contract with the Association to provide the Services."

Ms. Shields surmised that, in other words, saying this is not about the CDD and the Association, this is about the constituency and, if she were to add a final statement in the Agreement, it would be "This will allow the VECDD to remove the asset maintenance repair line item from next year's budget and operate in Fiscal Year 2023 under the assurance that the VCA

will assume financial responsibility." She stated, if the VCA passes this motion, it solidifies its
financial responsibility in 2023, which does not preclude the Board coming forward and saying
it wants to cancel the Agreement in 2023. She asked what about the CDD's intent and "ask"
from the VCA.

102 Ms. Willson stated, if the VCA cancels the Agreement, it would have to pay the CDD for 103 the maintenance of the improvements through that fiscal year and then the CDD will be on 104 notice that it needs to include maintenance and repair funds in its next fiscal year budget, when 105 it is able to do so. She would leave it up to the VCA'S Counsel to decide if it is appropriate to 106 make it a resolution or statement but the intent is just to have some clarity on the VCA's intent 107 for operating in Fiscal Year 2023 so the CDD Board can make a decision about its budget based 108 on whether the VCA will continue operating under this Agreement because, if not, the CDD 109 needs to drastically increase its assessments in order to maintain the wall.

Discussion ensued regarding the termination clause in the existing Agreement, control of wall and fence maintenance in Verandah, validity of the contract, enforcement, other VCA Board Members and constituents' wishes.

Ms. St. Lawrence noted that, over the last few years, both Boards have been trying to come up with an agreement and an agreement suddenly surfaced, which shocked everybody. She felt that there is nothing for the VCA to vote on other than, if they do not like the Agreement, they can cancel but the statement on the record is that an Agreement surfaced, it is valid and in place; therefore, we the VCA Board, are acting on it as such and, at the same time, are in negotiations for a new one.

119

121

## 120 THIRD ORDER OF BUSINESS

#### Discussion: Bill of Sale-Wall

Ms. Willson stated, given the conversation that the Boards are engaged in, the Bill of Sale is furthering the remainder of the wall that was not originally conveyed. This was not conveyed in 2016 and was on an earlier agenda but it was tabled pending some finalization from the VCA on the status of the Agreement. She recommended rejecting the bill of sale until the Amended and Restated Agreement is in place and continue tabling it until then.

#### DRAFT

items that it did not originally pay for. Ms. Shields stated she understood from previous			
discussions is that the \$825,000 did cover this asset and, if it is not covered by the Agreement.			
She asked why the CDD would ever transfer it because this could be part of the \$79,000 in			
fencing expenses. Mr. Moore's understanding is that, when Johnson Engineering needed to			
ified that and			
t parts of the			
of Kolter.			
onal property			
ote.			
A Attorney,			
nent Letter			
nent Letter			
on stated that			
on stated that g provided a			
on stated that g provided a ne Bill of Sale.			
on stated that g provided a ne Bill of Sale.			
on stated that g provided a ne Bill of Sale. e. Ms. Willson			
on stated that g provided a ne Bill of Sale. e. Ms. Willson d be adjusted			
on stated that g provided a ne Bill of Sale. e. Ms. Willson d be adjusted			
on stated that g provided a ne Bill of Sale. e. Ms. Willson d be adjusted ground about			
i			

#### DRAFT

158 A Board Member asked if the VCA would still have to pay the cost incurred by the CDD 159 in 2023 if the VCA decides to terminate this Agreement. Ms. Willson stated, if the VCA does it 160 60 days before the fiscal year, which would be around the start of August, the VCA would not 161 need to pay for next years' maintenance costs; however, under the terms of the Agreement, 162 the VCA would still have to pay for the items that were identified in Fiscal Year 2022, which would include those items that Johnson Engineering identified, assuming that they fall within 163 the scope of the Bill of Sale that the CDD owns. Asked if there would potentially be some costs 164 165 that the CDD would be responsible for if the VCA terminates the Agreement, Mr. Moore stated 166 he did not know if that is true. One of the things talked about was maintenance the CDD needs 167 to include in its Fiscal Year 2023 budget, which he felt is the minor question. Repairs were identified that, if they fall within what the CDD owns, the CDD could recoup those from the 168 169 VCA. For repairs that the CDD does not know about, the CDD would have to fund it or make a plan to have them repaired. He assumed that could be included in the Fiscal Year 2024 budget. 170 He stated that the footnote would be modified. Ms. Willson asked that CDD Board Members 171 172 who attend the VCA meeting provide an update to the CDD Chair and to Mrs. Adams for Staff to forward to the remainder of the Board. 173

174

177

178

175 SIXTH ORDER OF BUSINESS 176

NEXT MEETING DATE: August 10, 2022 at 1:00 P.M. (Public Hearing & Regular Meeting)

179 QUORUM CHECK 0

180 All Supervisors confirmed their attendance at the August 10, 2022 meeting, with Ms. 181 Voiles attending via telephone.

182 Ms. Shields stated that, for the VCA Board's discussion purposes, it would be helpful for 183 the VCA to know that, currently, per Mr. Burford's measures, there is 11,639 linear feet of wall 184 in the East and it would be helpful to know the linear feet that are owned by the CDD, relative to that and the 9,313 linear feet of fence. 185

186 Mr. Moore stated that Mr. Tilton will to provide the 2016 Bill of Sale ownership of VECDD assets information to Mrs. Adams for transmittal to the VCA. 187

188

189 190	SEVENTH ORDER OF BUSINESS Supervisors' Requests
191	Mr. Lipinski asked if the performing an annual survey of the perimeter fence is in the
192	proposed Fiscal Year 2023 budget. Mrs. Adams stated, at the last meeting, \$120,000 was
193	allocated for the assessments and \$20,000 of that is for an annual review and necessary
194	maintenance . Mr. Lapinski stated he would advocate to keep the survey in the budget. Mr.
195	Moore stated, since the CDD has an Agreement with the VCA for all the maintenance and,
196	according to the existing Agreement, the VCA owes the CDD an annual report regarding the 3'
197	of easement cutting around the fences and the CDD could probably have a survey of that
198	cutting. What is necessary and how much it will cost must be discussed.
199	Discussion ensued regarding Coastal Concrete, maintenance of the wall, completing the
200	assessment of damage to the wall, the Fiscal Year 2023 budget and the tables on Page 4 of the
201	draft notice.
202	Mr. Moore directed Ms. Willson to remove the "Potential Adjusted Assessment Amount
203	column" from the draft notice.
204	
205 206	EIGHTH ORDER OF BUSINESS Adjournment
207	There being nothing further to discuss, the meeting adjourned at 1:25 p.m.

208			
209			
210			
211			
212			
213	Secretary/Assistant Secretary	Chair/Vice Chair	

# VERANDAH EAST COMMUNITY DEVELOPMENT DISTRICT

# 13C

# VERANDAH EAST COMMUNITY DEVELOPMENT DISTRICT

# BOARD OF SUPERVISORS FISCAL YEAR 2022/2023 MEETING SCHEDULE

	LOCATION				
11390 Palm B	each Blvd., First Floor, Fort Myers, Florida	33905			
DATE	POTENTIAL DISCUSSION/FOCUS	TIME			
October 12, 2022	Regular Meeting	1:00 P.M.			
		1			

January 11, 2023	Regular Meeting	1:00 P.M.
May 10, 2023	Regular Meeting	1:00 P.M.
August 9, 2023	Public Hearing & Regular Meeting	1:00 P.M.